

TUSCOLA COUNTY Committee of the Whole MEETING AGENDA

Monday, November 28, 2022 – 8:00 AM

H.H. Purdy Building Board Room, 125 W. Lincoln St., Caro, MI 48723

Public may participate in the meeting electronically: Join by phone: (US) +1 929-276-1248 PIN:112 203 398# Join by Hangouts Meeting ID: <u>meet.google.com/mih-jntr-jya</u>

8:00 AM	Call to Order - Chairperson Bardwell
	Roll Call - Clerk Fetting

County Updates

1.	Michigan State University Extension (MSUe) 4-H Program Coordinator
	2023 Budget Clarification, Clayette Zechmeister,
	Controller/Administrator

- Michigan State University Extension (MSUe) Agreement for Extension
 4 8 Services Fiscal Year 2023
 2023 Agreement for Extension Services
- 3. Farm Lease Bid Posting Mike Miller, Director of Buildings and Grounds
- Boards and Commissions Annual Appointment Jodi Fetting, County 9 11 Clerk
 2022 Committee Appointment List
- 5. Tuscola County Animal Control Ordinance
- Proposed Resolution 2022-18 Supporting Sports Complex in Saginaw
 12 13 County
 Resolution 2022-18 Supporting Indoor Sports Complex

 Purchase Request for Law Enforcement Terrorism Prevention Activities
 14 - 21 (LETPA) Grant - Steve Anderson, Director of Emergency Services Armor - Steve Anderson, Director of Emergency Services

Law Enforcement Terrorism Prevention Activities (LETPA) Grant

Purchase Request - Rescue Task Force Body Armor-FY 2020 HSGP Vest Project

 Board of Commissioners Approval to Adopt the Updated Tuscola County Emergency Action Guidelines (EAG) - Steve Anderson, Director of Emergency Services

Old Business

8.

 1.
 2022 County Apportionment Report - Angie Daniels, Equalization
 27 - 82

 Director
 2022 Tuscola County Apportionment Report
 2022 Tuscola County Board Memo 2022

 Resolution 2022-17 Approving the 2022 Apportionment Report

Finance/Technology

Committee Leader Commissioner Young and Commissioner DuRussel

Primary Finance/Technology

On-Going and Other Finance

On-Going and Other Technology

Building and Grounds

Committee Leader Commissioner DuRussel and Commissioner Grimshaw

Primary Building and Grounds

On-Going and Other Building and Grounds

Personnel

Committee Leader Commissioner Grimshaw and Commissioner Vaughan

Primary Personnel

On-Going and Other Personnel

Other Business as Necessary

22 - 26

Public Comment Period

Adjournment

AGREEMENT FOR EXTENSION SERVICES

This AGREEMENT FOR EXTENSION SERVICES ("Agreement") is entered into on ______ by and between Tuscola County, Michigan ("County"), and the BOARD OF TRUSTEES OF MICHIGAN STATE UNIVERSITY ("MSU") on behalf of MICHIGAN STATE UNIVERSITY EXTENSION (MSUE").

The United States Congress passed the Smith-Lever Act in 1914 creating a National Cooperative Extension System and directed the nation's land grant universities to oversee its work; and,

MSUE helps people improve their lives by bringing the vast knowledge resources of MSU directly to individuals, communities and businesses; and,

For more than 100 years, MSUE has helped grow Michigan's economy by equipping Michigan residents with the information needed to do their jobs better, raise healthy and safe families, build their communities and empower our children to succeed; and,

It is the mission of MSUE to help people improve their lives through an educational process that applies knowledge to critical issues, needs and opportunities; and,

Further, as an organization committed to the principles of diversity, equity and inclusion, we will work collaboratively with our community partners to ensure participation from the broad human diversity of each community (including race, color, religion, national origin, age, sex, disability, height, weight, marital status, gender, gender identity (gender expression), political beliefs, sexual orientation, family status, veteran status or any other factor prohibited by applicable law) and work to make our programs accessible and inclusive of the multiple realities and forms of knowledge that will support equitable outcomes for all throughout Michigan's 83 counties;

MSUE meets this mission by providing Extension educational programs in the following subject matter areas:

- Agriculture & Agribusiness
- Children & Youth Development, including 4-H
- Health & Nutrition
- Community, Food & Environment

NOW THEREFORE in consideration of the mutual covenants herein contained, and other good and valuable consideration, the parties hereto mutually agree as follows:

A. MSUE will provide:

1. Access to programs in all four MSUE Institutes to residents in your County. This includes access to educators and program instructors appointed to the Institutes and MSU faculty affiliated with each Institute to deliver core programs.

Page 1 of 5

FY 2023

- 2. Extension Educators and program staff as needed to implement programs within the County, housed at the county office.
- 3. A county 4-H program. .5 FTE 4-H Program Coordination.
- 4. Salary and benefits of MSUE Personnel and the cost of administrative oversight of Personnel.
- 5. Operating expenses, per MSU policy, for MSUE personnel ("Personnel").
- 6. Supervision of MSU-provided academic and paraprofessional staff. Supervision of county employed clerical staff and/or other county employed staff, upon request.
- 7. Administrative oversight of MSUE office operations.
- An annual report of services provided to the residents of the County during the term of this Agreement, including information about audiences served, and impact of Extension programs in the County.

B. The County will provide:

- 1. An annual assessment that will be charged to the county and administered by MSUE. The assessment will help fund Extension services for the County, including operating expenses for certain Extension personnel and the operation of the County 4-H program.
- 2. Office and meeting space meeting the following requirements:
 - a. Sufficient office space to house Extension staff as agreed upon between the County and the MSUE District Director.
 - b. Utilities, including telephone and telephone service sufficient to meet the needs of Personnel utilizing MSUE office space.
 - c. High-speed Internet service sufficient to meet the needs to Personnel utilizing the MSUE office space.
 - d. Access to space for delivering Extension programs.
 - e. Access to the office building and relevant meeting spaces must be ADA compliant/accessible.
- 3. Clerical support for staff for the MSUE office as agreed upon between the County and MSUE District Director that will perform clerical functions, including assisting County residents in accessing MSUE resources by office visit, telephone, email, internet and media. The clerical support staff will be either a County employed clerical staff, or the County will provide funding for an MSUE employed clerical staff.

1.0 FTE MSU employed Clerical Staff

Page 2 of 5

FY 2023

Optional:

- 4. Funding for additional Extension educators at **0** FTE
- 5. Funding for additional 4-H program capacity at .5 FTE
- 6. Funding for additional Program Instructor at .5 FTE
- 7. Collection and distribution on behalf of MSUE funds provided by the millage approved by the voters of Tuscola County in August 2022. The millage collected will provide funds for the following:
 - a. Annual Extension Assessment, contributions of MSUE and County as outlined in this Agreement and other usual and customary Extension Office Operating and Personnel expenses.
- 8. Total Annual Assessment in the amount of \$199,757

Payments due and payable under the terms of this agreement shall be made on the first of the month, of the first month, in each quarter of the county fiscal year, unless otherwise requested and agreed as provided below.

Payment mailing address: MSU Extension Business Office, Justin S. Morrill Hall of Agriculture, 446 W. Circle Drive, Room 160, East Lansing, Michigan 48824

C. Staffing and Financial Summary:

Α.	Base Assessment (includes .5 FTE 4-H Program Coordination)	\$58,409
ADDIT	ONAL PERSONNEL	
В.	1.0 FTE Clerical Support Staff to be employed by MSU	\$68,674
С.	0 FTE Educator (Program Area:)	\$0
D.	.5 FTE Additional 4-H Program Coordination	\$34,337
Ε.	.5 FTE Additional Program Instructor	\$34,337
F.	Operating Expenses (phone, smart projector)	\$4,000
TOTAL	COUNTY ASSESSMENT PAYABLE TO MSU FOR FY 2023:	\$199,757

I. Term and Termination

The obligations of the parties under this Agreement will commence on January 1, 2023, the first day of the County budget year 2023 and shall terminate on the last day of such County budget year 2023. Either party to this Agreement may terminate the Agreement, with or without cause, with 120 days written notice delivered to Michigan State University Extension, Justin S. Morrill Hall of Agriculture, 446 W. Circle Drive, Room 160, East Lansing, MI 48824 if to MSUE and delivered to Tuscola County Administrator/Controller, Attn: Clayette Zechmeister, 125 West Lincoln Street, Suite 500, Caro, MI 48723, if to the County.

FY 2023

II. General Terms

- 1. <u>Independent Contractor</u>. The University is an independent contractor providing services to the County. The County and MSU do not have the relationship of legal partners, joint venturers, principals or agents. Personnel have no right to any of County's employee benefits.
- 2. <u>Force Majeure</u>. Each party will be excused from the obligations of this agreement to the extent that its performance is delayed or prevented by circumstances (except financial) reasonably beyond its control, including, but not limited to, acts of government, embargoes, fire, flood, explosions, acts of God, or a public enemy, strikes, labor disputes, vandalism, or civil riots.
- 3. **Assignment**. This agreement is non-assignable and non-transferable.
- 4. <u>Entire Agreement</u>. This Agreement, with its Appendix "A" is the entire agreement between MSU and the County. This Agreement supersedes all previous agreements, for the subject matter of this Agreement. The Agreement can only be modified in writing, signed by both MSU and the County.
- 5. <u>No Third Party Beneficiaries</u>. This Agreement is solely for the benefit of MSU and the County and does not create any benefit or right for any other person, including residents of the County.
- 6. **Nondiscrimination**: The parties will adhere to all applicable federal, state and local laws, ordinances, rules and regulations prohibiting discrimination. Neither party will discriminate against a person to be served or any employee or applicant for employment because of race, color, religion, national origin, age, sex, disability, height, weight, marital status, or any other factor prohibited by applicable law.

The individuals signing below each have authority to bind MSU and the County, respectively.

BOARD OF TRUSTEES OF MICHIGAN STATE UNIVERSITY	TUSCOLA COUNTY
Ву:	Ву:
Evonne Pedawi Contract & Grant Administration	Print name:
lts:	lts:(title)
Date:	Date:

Page 4 of 5

FY 2023

Appendix A Technical Standards for County Internet Connections

Michigan State University Extension (MSUE) employs the use of technology to meet the ever-changing needs of our constituents. We strive to utilize standard, enterprise tools when appropriate, but also recognize the need to evolve with the times and utilize innovative tools to reach a broad array of people.

MSUE does support and encourage the use of technologies that others may not, including social media platforms. We view communication with our constituents through Facebook, Twitter, Instagram, YouTube, and other emerging social media to be critical to our work. MSUE staff are required to follow the MSU Acceptable Use Policy (AUP) <u>https://tech.msu.edu/about/guidelines-policies/aup/</u>.

We ask that our county partners provide Extension personnel access to a high-speed Internet connection. From that access, the easiest way to create a secure path to necessary applications is to open the full MSU Internet Protocol Range to and from your network, as well as opening social media sites to the addresses used by MSUE staff at your location. MSUE is prepared to support end user needs if there is high-speed internet, networking to clients, and phone system support. MSU will provide firewall functionality and client support. To discuss this possibility please contact your MSUE District Director. To provide the needed services on county equipment review the following MSU-owned ranges:

The MSU-owned ranges are: NetRange35.8.0.0 - 35.9.255.255 CIDR35.8.0.0/15

If you would like to narrow the scope further for additional protection, some of the addresses that will need to be allowable include:

Office 365 – Details on what to open are at https://docs.microsoft.com/en-us/microsoft-365/enterprise/urls-and-ip-addressranges?view=0365-worldwide search.msu.edu 35.9.160.36 (1935,443) authentication) 45.60.149.216 35.9.247.31 (zoom.msu.edu) d21.msu.edu (80 and 443) (D2L – Desire to Learn @ Brightspace.com) 108.161.147.0/24, 199.231.78.0/24, 64.62.142.12/32, 209.206.48.0/20 (external) Meraki Cloud communication 199.231.78.148/32, 64.156.192.245/32 (external) Meraki VPN registry

The following applications are necessary on all computers – MS Office (preferably O365, MSUE provides MS licensing), Adobe Acrobat, Zoom, SAP client, VPN client, Antivirus. (Most recent version of Chrome, Firefox, or Edge)

Other notable web server/sites IP addresses:

canr.msu.edu – 52.5.24.1 msue.anr.msu.edu – 52.5.24.1 events.anr.msu.edu/web3.anr.msu.edu – 45.60.11.113 web2.canr.msu.edu | web2.msue.msu.edu - 35.8.200.220 master Gardener (External) – 128.120.155.54 extension.org (External) – 54.69.217.186 msu.zoom.us (External)

Questions may be directed to anr.support@msu.edu where they will be routed to the best person to assist you.

FY 2023

REQUEST FOR APPOINTMENT TO BOARDS AND COMMISSIONS

AIRPORT ZONING BOARD OF APPEALS				
3 YEAR TERM EXPIRING 12/31/2025 - 2 SEATS AVAILABLE				
Don Clinesmith	Current Member Seeking Reappointment			
No Candidate		Will Re-advertise		
F	BOARD OF HEALTH			
	PIRING 3/31/2024 - 1 SEAT A	VAILABLE		
No Candidate		Will Re-advertise		
DEDADTMEN	T OF HUMAN SERVICES BO			
	I OF HOMAN SERVICES BO			
Mark Wolfe	Previous Member is not seeking Re-appointment			
CONSTRUCT	ON CODE BOARD OF APPE	ALS		
2 YEAR TERM EXPI	RING 12/31/2023 - 5 SEATS /	AVAILABLE		
Ken Martin, Jr - Master Electrician	Current Member Seeking Reappointment			
Keith Kosik - State of Michigan Registered Architect	Current Member Seeking Reappointment			
Steve Fetterhoff - Licensed Heating Contractor	Current Member Seeking Reappointment			
Henry Hornung - Licensed Builder	Reappointment			
VACANT - Master Plumber	VACANT			

COUNCIL ON AGING				
1 YEAR TE	RM EXPIRING 12/31/2023 - 7 SEATS			
Jerald Gamm	Current Member Seeking Reappointment			
Sandra Williamson	Current Member Seeking Reappointment			
Eugene Davison	Current Member Seeking Reappointment			
Carolyn Wymore	Current Member Seeking Reappointment			
Ruby Burk	Current Member Seeking Reappointment			
Terry Jones	Current Member Seeking Reappointment			
No Candidate		Will Re-advertise		
		-		
	DEPARTMENT OF PUBLIC WORKS RM EXPIRING 12/31/2025- 2 SEATS			
J TEAR TE				
Michael DuSute	Current Member Seeking Reappointment			
Robert McKay	Current Member Seeking Reappointment			
3 FEAR TE	ERM EXPIRING 2/28/2025- 1 SEAT A			
	New Candidate Current Member is not	Current Member should have been appointed in		
Patricia Gray	seeking Re-appointment	February 2022		
DA				
PARKS AND RECREATION COMMISSION 3 YEAR TERM EXPIRING 12/31/2025 - 1 SEAT AVAILABLE				
Paul Newby	Current Member Seeking Reappointment			

PLANNING COMMISSION			
3 YEAR TE	RM EXPIRING 12/31/2025 - 3 SEATS	AVAILABLE	
Lonnie Kester	Current Member Seeking Reappointment		
Rick Boylan	Current Member Seeking Reappointment		
Jane Rymarczyk	New Applicant	Filling current vacant position	
Michael DuSute	New Applicant	Filling current vacant position	
Don Wellington	New Applicant	Filling current vacant position	
3 YEAR TE	RM EXPIRING 12/31/2024 - 2 SEATS		
Patricia Frazer	Current Member Seeking Reappointment		
No Candidate		Will Re-advertise	
TUSCOLA	COUNTY REMONUMENTATION PE	ER GROUP	
2 YEAR TE	RM EXPIRING 12/31/2024 - 5 SEATS	S AVAILABLE	
Scott McCool	Current Member Seeking Reappointment		
Mark Powell	Current Member Seeking Reappointment		
Current Member SeekingMichael YatesReappointment			
Derek Hodges	Current Member Seeking Reappointment		
Roger Mahoney	Current Member Seeking Reappointment		

TUSCOLA COUNTY BOARD OF COMMISSIONERS

125 W. Lincoln Street Suite 500 Caro, MI 48723 Telephone: 989-672-3700 Fax: 989-672-4011

At a regular meeting of the Board of Commissioners for the County of Tuscola, State of Michigan, on the 1st day of December, 2022 with the meeting called to order at 8:00 a.m.

Commissioners Present:

Commissioners Absent:

The following resolution was offered by Commissioner ______,

TUSCOLA COUNTY BOARD OF COMMISSIONERS RESOLUTION 2022-18

RESOLUTION SUPPORTING THE CONCEPT OF AN INDOOR SPORTS COMPLEX FOR THE BENEFIT OF THE SAGINAW, TUSCOLA, AND GENESEE COUNTY AREA

WHEREAS, a regional sports complex is proposed to be constructed and located in Frankenmuth, Michigan, located in the County of Saginaw. The total cost for the project is estimated at \$35-\$40 million, and

WHEREAS, the project, once completed, will create an operational regional sports complex complete with basketball courts, volleyball courts, soccer fields, and baseball/softball fields. A feasibility study indicates that this project will bring thousands of new visitors to the region and generate over \$6 million in direct economic activity annually, and

WHEREAS, the overall economic impact is expected to increase demand for the hospitality industry in not just Frankenmuth and Saginaw County, but for the entire region from Midland to Flint to Bay City and the Thumb. Estimates indicate that this project will increase the demand for room rentals in the region by 15,000 per year allowing for the expansion of existing facilities and building of new hotels across the area, and

WHEREAS, request has been sent to the State of Michigan to assist in one-time capital costs of up to \$10 million, on the basis the ongoing maintenance of the facility is thereafter sustainable, and

WHEREAS, regional support of a \$10 million capital campaign, combined with support of the Frankenmuth Convention and Visitors Bureau's Board of Directors preparing to finance up to an additional \$15 million for the project, which will be repaid through the revenue generated from the local Frankenmuth hotel bed tax (without increasing taxes).

NOW, THEREFORE, BE IT RESOLVED THAT: The Tuscola County Board of Commissioners does hereby support the concept of an indoor sports complex, and believes this project will provide a desirable outcome in the form of a healthy and vibrant activity for a broad variety of participants, generating a strong economic ripple effect for hospitality services, including overnight, dining, retail, and personal services, that extend to the general region, including Saginaw, Tuscola and Genesee Counties.

Ayes:

Nays:

Absent:

Resolution declared approved dated this 1st day of December, 2022.

Date

Thomas Bardwell, Chairperson Tuscola County Board of Commissioners

I, Jodi Fetting, Tuscola County Clerk, do hereby certify that the foregoing is a true and complete copy of an agreement approved by the Board of Commissioners at a regular meeting on December 1, 2022.

Date

Jodi Fetting Tuscola County Clerk

Purchase Request - LETPA MDT Project

Looking for BOC approval to purchase the following items with Homeland Security Money (100% reimbursable expense).

Dell 5430 Rugged Touch Laptop (CLEMIS specifications); Quantity: Four

Dell (Oakland Contract Price)	CDW-G (MiDeal Price)	VCloud Choice	
<u>\$9,732.16</u>	\$15,900.00	\$15,196.00	

Havis DS-Dell-426-3 Docking Station; Quantity: Four

Dell (Oakland	CDW-G (MiDeal	VCloud Choice	CDW-G (Sourcewell
Contract Price)	Price)		Contract)
<u>\$2,645.32</u>	\$3,020.00	\$3,799.96	\$3,020.00

Cradlepoint IBR900 Series Wireless Router; Quantity: Four

Dell (Oakland	CDW-G (MiDeal	VCloud Choice	<u>CDW-G (Sourcewell</u>
Contract Price)	Price)		<u>Contract)</u>
n/a	\$6,767.80	\$8,399.96	<u>\$6,482.84</u>

Panorama Low-Profile 5-in-1 Sharkfin Antenna; Quantity: Four

 Dell (Oakland Contract Price)	CDW-G (MiDeal Price)	VCloud Choice	<u>CDW-G (Sourcewell</u> <u>Contract)</u>
 n/a	\$1,038.56	\$1,060.00	<u>\$994.84</u>

This project will be purchasing the above items for the Mayville Police Department and the Reese Police Department. Equipment will be installed in their patrol units to replace old/outdated MDTs that were purchased with Homeland Security money several years ago.

eQuote	Quote#1	Sut	vings btotal (8) imated Shipping t al		\$15,358.48 \$12,377.48 \$0.00 \$12,377.48
Details Tuscola County Quote number # 3000135731417 Created November 4, 2022 Expires December 4, 2022 Created by tcemanderson@tuscolacounty.or g Authorized buyer Steve Andersor	Hamtramck Police De Contract Code: C0000 Customer agreement MHEC-04152022 Phone number: (313) Additional:	Shi ROI 200979569 420 number: 169 Pho 800-5281 ext Add com TCI 0, MI, 48723- Tra 5873232 No, 673-8161	hipping ipping information BERT BAXTER SCOLA COUNTY 0 COURT ST, CARO, MI, 48723- 98 one number: (989) 673-8161 1: 2225 ditional:: EMANDERSON@TUSCOLACOU Y.ORG livery method EE Standard Delivery ide compliance , I will not be exporting	Payment metl Purchase Order Purchase Order NA	nod
Items			Quantity	Unit Price	Item total
Discou Estima FREE S Tuesda	Rugged Touch nted unit price: \$2,433.04 ted Delivery tandard Delivery to 48723-1 ny, December 13, 2022 g Number: 84 / rcrc1296685	-	4	\$6,147.00	\$24,588.00
Categ	-	escription atitude 5430 Rgd, XCT	Code TO G3VZ8JS	SKU [210-BCFW]	ID 1

Estimated Delivery FREE Standard Delivery to 487 Tuesday, December 13, 2022	23-1698 by
Catalog Number: 84 / rcrc1296	6685-6804233
Category	Description
Base	Latitude 5430 Rgd, XCTO
Processor	11 Gen Intel® Core™ i7-1185G7, vPro® (12 MB cache, 4 cores, 8 threads, 3.00 GHz to 4.30 GHz Turbo)
Operating System	Windows 11 Pro, English, French, Spani sh
Office Productivity Software	No Microsoft Office License included
Base Options	Intel® Core [™] vPro i7-1185G7 with Iris X

	sh			
Office Productivity Software	No Microsoft Office License included	GC70FJV	[658-BCS8]	1002
Base Options	Intel® Core [™] vPro i7-1185G7 with Iris X e Graphics	GGTACJ9	[338-CCRL]	149
Systems Management	ME Lockout MOD - Manageability	G9FVJ6U	[631-ADED]	49
Метогу	16 GB, 2 x 8 GB, DDR4, 3200 MHz	GWHU8GC	[370-AGTH]	3
Hard Drive	512 GB, M.2, PCIe NVMe, SSD, Class 35	G8U1XW2	[400-BMRW]	8
LCD	14" Touch 1100 nits WVA FHD (1920 x 1080) 100% sRGB Anti-Glare, Outdoor Viewable	G6NDEXI	(391-BGGI)	760
Keyboard	English US RGB Backlit Sealed Internal keyboard	GS4ADVL	[583-BILF]	4
Mouse	No Mouse	G8043UZ	[570-AADK]	12
Driver	Intel AX210 WLAN Driver	G5MSY4Q	[555-BHCC]	7 Page 15 o

G2NRMBT

G0Y1P9E

[379-BERR]

[619-AQLP]

146

11

Category	Description	Code	SKU	ID
Wireless	Intel AX210 Wireless Card with Bluetoo th	GI3D0B5	[555-BHCH]	19
Mobile Broadband	4G CAT16 - Qualcomm® Snapdragon™ X20 LTE (DW5821e), eSIM, AT&T, NME A GPS port	GKAM5DS	[556-BCYN]	114
Primary Battery	3 Cell, 53.5 Wh, ExpressCharge™ Capab le	GUASJ5V	[451-BCWC] [389- ECGC]	112
Power Supply	65W Type-C EPEAT Adapter	G35S0FA	[492-BCXP]	1015
PalmRest	Full Security - Fingerprint Reader, Conta cted Smartcard Reader, Contactless S martcard Reader	GQCYORK	[346-BHQJ]	55
Protect your new PC	No anti-virus software	GD4K19S	[650-AAAM]	1014
Operating System Recovery Options	OS-Windows Media Not Included	GLA90Q1	[620-AALW]	200013
Cable	E4 Power Cord 1M for US	G7XRU8M	[537-888L]	20
Placemat	Setup and Features Guide	GLPMFC4	[340-CXCE]	60
Carrying Cases	No Carrying Case	G3WKGOY	[460-BBEX]	118
Second Battery	Additional 3 Cell 53.5 Whr ExpressChar ge Capable Battery	G6HSLWM	[451-BCWD] [389- ECGC]	113
Resource Media	No Resource USB Media	G5KFAU6	[430-XXYG]	50
Documentation/Disks	Safety/Environment and Regulatory Gui de (English/French Multi-language)	G7RB0GY	[340-AGIK]	21
ENERGY STAR	ENERGY STAR Qualified	GFSJ2Q8	[387-BBPC]	122
FGA Module	No FGA	NOFGA	[817-BBBB]	572
Non-Microsoft Application Software	Dell Applications for Windows 11	GYK5F90	[658-BFIP]	1003
Packaging	Mix Ship, Notebook, 5430 Rugged	GTC3KQ1	[340-CYJC]	465
Processor Branding	Intel® Core™ i7 non-vPro Processor La bel	GS7J6TG	[389-DXDV]	749
Transportation	Standard Shipment (VS)	G1IR983	[800-8BQK]	200080
Support Tech Sheet and Powercord	No UPC Label	G8WGTYN	[389-BCGW]	292
Camera	Microphone +RGB HD camera; Touch; WLAN/WWAN antennae; Pogo vehicle docking and RF passthrough	GPDQFA8	[319-BBHV]	379
EPEAT 2018	EPEAT 2018 Registered (Silver)	GTZOE2H	[379-BDTO]	200331
GPS	Dedicated u-blox NEO GPS Card	GHO4RKE	[540-BDCC]	1409
Windows AutoPilot	No AutoPilot	GYEO2AP	[340-CKSZ]	291
Rear Expansion Port	Additional USB-A rear port	GIZW7X1	[590-TFHR]	698
Right Side Expansion Port	Additional TBT/Type-C port	G7TB09C	[325-BEJZ]	289
Handle	Rigid handle	G5GV10W	[750-ADPK]	200503
Hardware Support Services	5 Years ProSupport Plus with Next Busi ness Day Onsite Service	PPN5	[808-6796] [808- 6797] [808-6827] [808-6845] [975- 3461] [997-8367] [808-6805] [808- 6826]	29

-\$14,855.84

Item total: \$9,732.16 Page 16 of 82

Premier discount

	<u>.L-426-3 - Docking statior</u> 12, 14, 5414, 5420, 5424,			4	\$786.99	\$3,147.96
~	<u>HAVIS DS-DELL-426-3</u> <u>STATION -</u>	- DOCKING				
	Discounted unit price: \$661. Manufacturer Part# : DS-DE Dell Part# : AB913619					
	Estimated Delivery FREE Standard Delivery to 4 Monday, July 3, 2023	8723-1698 by				
	Catalog Number: 84 / rcrc1:	296685-6787098				
	Category	Description		Code	SKU	ID
	Additional Non-System Options	HAVIS DS-DI ION -	ELL-426-3 - DOCKING STA	T 10864787	[AB913619]	702
	Premier discount					-\$502.64
					item to	tal: \$2,645.32
					Saving	s: \$15,358.48
					Subtotal (8):	\$12,377.48
					Savings	\$15,358.48
					Subtotal (8)	\$12,377.48
					Estimated Shippi	ng \$0.00
					Total	\$12,377.48
Support Support Order Status			Account Account			
Drivers & Downloads			Dell Contacts			
Product Support			Address Book			
Support by Topic						
Warranty Information						
Order Support						
Your Products Your Produc Quotes	ts About Dell About Dell Dell Technologies					
Sales Quotes						
Systems						
Peripherals						
Copyright © 2022 Dell Inc.	Legal & Regulatory Term	ns of Sale	Privacy Statement	Do Not Sell My Per	sonal Information	
Accessibility Anti-Slave	ery & Human Trafficking					

Ultrabook, Celeron, Celeron Inside, Core Inside, Intel, Intel, Logo, Intel Atom, Intel Atom Inside, Intel Core, Intel Inside, Intel Inside Logo, Intel vPro, Itanium, Itanium Inside, Pentium, Pentium Inside, vPro Inside, Xeon, Xeon Phi, Xeon Inside, and Intel Optane are trademarks of Intel Corporation or its subsidiaries in the U.S. and/or other countries.

Same day shipment subject to order size limitations, Dell standard shipping methods and payment via credit card, gift card or Dell Business Credit. Notification will be provided if there are payment delays which could impact shipping date. Electronics and accessories may ship separately.

Smart Selection. Limited quantities. Only available for orders placed by 5:59 p.m. CT Mon.-Thurs. Systems shipped the next business day after an order is placed. Subject to order approval. Software and accessories not part of the configuration will be shipped separately and may arrive after your system. Please note that Smart Selection Configuration pricing cannot be combined with other pricing offers or discounts provided or agreed to by Dell. ** Orders with Custom Factory Integration might require additional processing time.

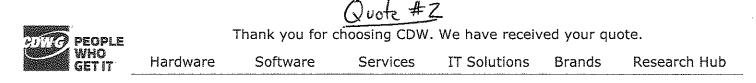
*DELL BUSINESS CREDIT (DBC): Offered to business customers by WebBank, who determines qualifications for and terms of credit. Taxes, shipping and other charges are extra and vary. The Total Minimum Payment Due is the greater of either \$20 or 3% of the New Balance shown on the statement rounded up to the next dollar, plus all past due amounts. Dell and the Dell logo are trademarks of Dell Inc.

**Payment solutions provided and serviced by Dell Financial Services L.L.C. or its affiliate or designee ("DFS") for qualified customers. Offers may not be Rage of 7 of 82

may vary in certain countries. Where available offers may be changed without notice and are subject to product availability, applicable law, credit approval, documentation provided by and acceptable to DFS and may be subject to minimum transaction size. Offers not available for personal, family or household use. Dell Technologies and the Dell Technologies logo are trademarks of Dell Inc. Restrictions and additional requirements may apply to transactions with governmental or public entities.

¹Subject to applicable law and regulations. ALL ORDERS ARE SUBJECT TO APPROVAL AND ACCEPTANCE BY DELL. Pricing, availability and other terms of offer may be withdrawn or changed without notice. Dell cannot be held responsible for errors in typography or photography.

-



Review and Complete Purchase

STEVE ANDERSON,

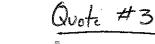
Thank you for considering CDW•G for your technology needs. The details of your quote are below. <u>If</u> you are an eProcurement or single sign on customer, please log into your system to access the CDW site. You can search for your quote to retrieve and transfer back into your system for processing.

For all other customers, click below to convert your quote to an order.

Convert Quote to Order

QUOTE #	QUOTE DATE	QUOTE R	REFERENCE	CUSTOM	ER# GRAN	ID TOTAL	
1C93JQ8	11/4/2022	R3-2020	0-80-0083	43899:	20 \$26	,726.36	
QUOTE DETAILS	*****						
ITEM			QTY	CDW#	UNIT PRICE	EXT. PRIC	
	<u> 71es IBR920-1200M-8 - w</u>	reless router	4	5766206	\$1,691.95	\$6,767.80	
<u>- WIWAN - 802.11a</u> Mfg. Part#: MA5-090012(OB-NNA						
UNSPSC: 43233204	UD-NINA						
Contract: Michigan Maste	r Computing-MiDEAL (071B6	600110)					
Panorama Low-Profile	5-in-1 Sherkfin Antenne -	siada	4	5776205	\$259.64	\$1,038.56	
Mfg. Part#: SH-IN2440							
Contract: Michigan Maste	r Computing-MiDEAL (071B6	600110)					
<u>dell cto bavis ds-di</u>	<u> 211-426-2</u>		4	7240608	\$755.00	\$3,020.00	
Mfg. Part#: 30001360529	998						
Contract: Michigan Maste	r Computing-MiDEAL (071B6	600110)					
osli ovo 5430 IF-112	567 512 16		4	7240610	\$3,975.00	\$15,900.00	
Mfg. Part#: 30001360529			-1	7240010	\$0,575,600	413,500.00	
	r Computing-MiDEAL (071B6	600110)					
					SUBTOTAL	\$26,726.30	
					SHIPPING	\$0.00	
					SALES TAX	\$0.00	
				<u>_</u>	AND TOTAL	\$26,726.36	
				12 F	WING IVING	720,120.	

	GRAND IDIAL	\$20,720.30
PURCHASER BILLING INFO	DELIVER TO	
Billing Address: TUSCOLA COUNTY SHERIFF'S DEPT ACCTS PAYABLE 420 COURT ST CARO, MI 48723-1606 Phone: (989) 673-8161	Shipping Address: TUSCOLA COUNTY SHERIFF'S DEPT ATTN:STEVE ANDERSON 420 COURT ST CARO, MI 48723-1606 Phone: (989) 673-8161	
Payment Terms: Request Terms	Shipping Method: DROP SHIP-GROUND	
	Please remit payments to:	





Customer Name: Contact Name: Phone: Email: Street City, State Zip Tuscola County Steve Anderson 989-673-5181 teemanderson@tuscolacounty.org 420 Court St, Suite #1 Caro, MI 48723

Order / Payment Address

Street Address City, State Zip Toll Free #: Email: Website: 6860 Dallas Pkwy Suite 200 Plano, TX, 75024 (214) 234-9361 support@vcloudchoice.com www.vcloudchoice.com

Quotation

Date:	11/16/2022
Quotation #	1026
Customer ID:	TUSCO
Contract Name:	Open Market
DUNS #:	118401960
Fed TAX ID:	87-3339514
Terms:	UPFRONT
Quote Expiry	12/10/2022

 Sales Rep Name:
 Walter John

 Sales Rep Email:
 wiohn@vcloudchoice.com

 Phone:
 (213) 527-2716

Line Item #	Part#	Description	Qty	Unit I	rice	1	Ext. Price
1	3000136353334	CTO LATI 5430 RUG 17-1185G7 16G 12/10/22	4	\$	3,799.00	\$	15,196.00
2	TCA5-0900120B-NN	CRADLEPOINT INC : 5-yr NetCloud Ruggedized IoT Essentials Plan, Advanced Plan, and IBR900 router	4	\$	2,099.99	\$	8,399.96
3	DS-DELL-426-3-R	HAVISDEVMT, DOCKST, DELL, LAT12-14,3 HGANT, ATOS	4	\$	949.99	\$	3,799.96
4	SH-IN2440	PANORAMA ANTENNAS Low profile Sharkfin, 5 in 1	4	\$	265.00	\$	1,060.00
	h			Sub Total		\$	28,455.92
		、		Shipping		\$	-
				Sales Tax		\$	1,707.36
				Total		\$	30,163.28

 Quote #4

 PEOPLE
 Thank you for choosing CDW. We have received your quote.

 WHO GET IT
 Hardware
 Software

 Hardware
 Software
 Services
 IT Solutions

 Brands
 Research Hub

Review and Complete Purchase

STEVE ANDERSON,

Thank you for considering CDW•G for your technology needs. The details of your quote are below. If you are an eProcurement or single sign on customer, please log into your system to access the CDW site. You can search for your quote to retrieve and transfer back into your system for processing.

For all other customers, click below to convert your quote to an order.

Convert Quote to Order

QUOTE #	QUOTE DATE	QUOTE REFERENCE	CUSTOMER #	GRAND TOTAL
1C93JQ8	11/4/2022	R3-2020-80-0083	4389920	\$10,497.68

QUOTE DETAILS				
ITEM	QTY	CDW#	UNIT PRICE	EXT. PRICE
<u>Crediopoint ISR900 Series ISR900–1200H–8 – wirelezs roster</u> – WWAN – 502.113	4	5766206	\$1,620.71	\$6,482.84
Mfg. Part#: MA5-0900120B-NNA				
UNSPSC: 43233204				
Contract: Sourcewell 081419#CDW Technology Catalog/NSA (081419-CDW)				
<u> Panorama Low-Profile B-lo-1 Sharkfin Autenna - Black</u>	4	5776205	\$248.71	\$994.84
Mfg. Part#: SH-IN2440				
Contract: Sourcewell 081419#CDW Technology Catalog/NSA (081419-CDW)				
Dell CTO Savis DS-Dell-425-3	4	7242522	\$755.00	\$3,020.00
Mfg. Part#: 3000136087773			4,00100	407020100
Contract: Sourcewell 081419#CDW Technology Catalog/NSA (081419-CDW)				

	SUBTOTAL	\$10,497.68
	SHIPPING	\$0.00
	SALES TAX	\$0.00
	GRAND TOTAL	\$10,497.68
PURCHASER BILLING INFO	DELIVER TO	
Billing Address: TUSCOLA COUNTY SHERIFF'S DEPT ACCTS PAYABLE 420 COURT ST CARO, MI 48723-1606 Phone: (989) 673-8161 Payment Terms: Request Terms	Shipping Address: TUSCOLA COUNTY SHERIFF'S DEPT ATTN:STEVE ANDERSON 420 COURT ST CARO, MI 48723-1606 Phone: (989) 673-8161 Shipping Method: DROP SHIP-GROUND	· · · · ·
	Please remit payments to:	
	CDW Government 75 Remittance Drive Suite 1515 Chicago, IL 60675-1515	

Purchase Request - Rescue Task Force Body Armor

Looking for BOC approval to purchase the following items with FY 2020 Homeland Security Grant Money, which is 100% reimbursable expense.

National Institute of Justice (NIJ) Level III Body Armor (front/rear/sides) including carrier; Quantity: 12 vests total

CMP Distributors, Inc	Spartan Armor Systems	Ace Link Armor
	\$7,740.37 (x13)	\$9,798.00 (x12)

This body armor will be placed strategically at various fire departments in the county for response to active assailant type events.

\$7,851.44



Ballistic Vest Carrier and Plate quote for Rescue Task Force

2 messages

Steve Anderson <tcemanderson@tuscolacounty.org> To: sales@cmpdist.com

Tue, Nov 15, 2022 at 11:51 AM

Greetings,

I am trying to obtain a quote for the purchase of 12 Level III vest carriers with front/rear and side plates for a rescue task force. Something like the Point Blank FRK or anything else similar...

Steve

Deputy Steven Anderson Emergency Manager 420 Court St. Suite #1 Caro, MI 48723 Office # 989-673-5181 Cell # 989-450-0147 Fax # 989-673-8164

CONFIDENTIALITY WARNING: This email may contain confidential or proprietary business information and is for the sole use of the intended recipient(s). Any unauthorized use or disclosure of this communication, including attachments, is strictly prohibited. If you believe that you have received this email in error, please notify the sender immediately and delete it from your system.

Catherine Parks <catherine@cmpdist.com> To: Steve Anderson <tcemanderson@tuscolacounty.org> Cc: Info <info@cmpdist.com>

Fri, Nov 18, 2022 at 3:24 PM

Hello Deputy Anderson,

Thank you for your email. We are happy to get a quote sent to you.

Thank you and please let us know if we can help you with anything else.

Catherine M. Parks

CMP Distributors, Inc.

517-721-0970 office

517-974-4276 cell

[Quoted text hidden]

This email and any files transmitted with it are intended solely for the use of the individual or entity to whom they are addressed. If you have received this email in error please notify the message sender. This message contains confidential information and is intended only for the individual named. If you are not the named addressee you should not disseminate, distribute or copy this e-mail. Please notify the sender immediately by e-mail if you have received this e-mail by mistake and delete this e-mail from your system. If you are not the intended recipient you are notified that disclosing, copying, distributing or taking any action in reliance on the contents of this information is strictly prohibited.

Invoice

Date

Estimate

Spartan Armor Systems

Address ARMAR SYSTEMS 1830 W Copper St Tucson, AZ 85745 Phone: (520) 396-3335 Email: admin@spartanarmorsystems.com

S20731	11/02/2022

Order #

Bill To:
Tuscola County Sheriffs Office
Attn: Steven Anderson
420 Court St. Suite #1
Caro, MI 48723

Ship To:	
Tuscola County Sheriffs Office	
Attn: Steven Anderson	
420 Court St. Suite #1	
Caro, MI 48723	
Contact: Tuscola County Sheriffs Office	

Customer: Tuscola County Sheriffs Office

Memos

Date	User	Memo				
Sale	s Rep	Payment Terms	FOB Point	Carrier	Ship Service	Date Scheduled
	ailey	Net 30	Origin	USPS1		11/02/2022

ltem				Qty	
#	Туре	Number / Description	Unit Price C	Ordered	Total Price
1	Kit	SAS-AR550PKG-AC-BK-ATC-FC-KIT - AR550 Body Armor and Achilles Shooters Laser Cut Plate Carrier - Black, ATC, FC	\$661.57	13 ea	\$ 8,600.41
2	Sale	SAS-AC-LC-BK - Spartan Armor Systems Achilles Shooters Laser Cut Plate Carrier - Black	\$0.00	13 ea	\$ 0.00
3	Sale	SA-550-10 X 12 SH ATC FC - STEEL 550, 10 X 12 SHOOTERS CUT, ATC FULL COAT	5 \$0.00	26 ea	\$ 0.00
4	Kit	SAS-55066-FC-KIT - AR550 6x6 Side Plates Set of Two - Full Coat	\$0.00	12 ea	\$ 0.00
5	Sale	SA-550-6 X 6 SIDE PLATE FC - STEEL 550, 6 X 6 SIDE PLATE FULL COAT	\$0.00	24 ea	\$ 0.00
6	Kit	SAS-TP1012 - Trauma Pad Set of Two - 10x12	\$0.00	12 ea	\$ 0.00
7	Sale	SA-TRPD-10 X 12 SHOOTERS - TRAUMA PAD, 10 X 12 SHOOTERS CUT	\$0.00	24 ea	\$ 0.00
8	Subtotal	Subtotal	en e		\$ 8,600.41
9	Discount	LEO Discount	1 PU		-\$ 860.04
10	Subtotal	Subtotal		· · · . · ·	\$ 7,740.37

Subtotal:	\$7,740.37
Sales Tax:	\$0.00
Total:	\$7,740.37
Paid:	\$0.00
Balance Due:	\$7,740.37

November 22, 2022 12:42:35 PM MST



CART

Тах	\$0.00	
	Shipping to Caro, MI 48723. Change address	
	Orders above \$350 receives free shi	oping.
Shipping	UPS GROUND (FREE SHIPPING)	
Subtotal	\$9,798.00	
	್ "ಹಿತಿ ಹಿಳಿದರಿಸಿದೆ. ಕ್ರಿ	
Name		
· · ·	\$979.80 - 10 + REMOVE	\$9,798.0
	QUADRELEASE 2.0 TACTICAL PLAT COMPONENTS: 10 × QUADRELEASE 2.0 CARRIER ONLY 20 × LEVEL 3+ MULTI-CURVE SPECIAL × 6×13" LEVEL 3A SIDE ARMOR INSERT	- BLACK, SIZE XL - 47-52"
	g costs updated.	

10

TERMS OF SERVICE	
AFFILATE PROGRAM	TACTICAL VEST
DEALERS INQUIRIES	BULLETPROOF VESTS
ARMOR GUIDE	BALLISTIC ARMOR
	BALLISTIC PLATES
	ARMOR CARRIERS

PRIVACY POLICY SHIPPING AND DELIVERY RETURN AND REFUND POLICY MODE OF PAYMENT

2

ORDER TRACKING

MY ACCOUNT

3 CHRYSLER, STE 150. IRVINE, CA 92618

INFO@ACELINKUSA.COM

(949)521-6625

PROCEIRE TO CHECKOUT Pay now or pay later

or 4 interest-free payments on orders up to \$1500 with **Z**

PayPal As low as 0% APR for up to 12 months. Learn more

Page 26 of 82



Apportionment Report

TUSCOLA COUNTY

October 2022

Tuscola County 2022 Apportionment Report

Table of Contents

Mills Apportioned by the County Board of Commissioners	Page 1
Statement of Taxable Values for Various Taxing Authorities	Page 10
Comparison Charts	Page 15
Ad Valorem Taxes Levied By Government Unit	
Akron Township -Village of Akron	Page 17
Almer Township	Page 18
Arbela Township	Page 19
Columbia Township -Village of Unionville	Page 20
Dayton Township	Page 22
Denmark Township - Village of Reese	Page 23
Elkland Township - Village of Cass City	Page 25
Ellington Township	Page 26
Elmwood Township - Village of Gagetown	Page 27
Fairgrove Township - Village of Akron, Village of Fairgrove	Page 28
Fremont Township - Village of Mayville	Page 30
Gilford Township	Page 31
Indianfields Township	Page 32
Juniata Township	Page 33
Kingston Township - Village of Kingston	Page 35
Koylton Township - Village of Kingston	Page 37
Millington Township - Village of Millington	Page 38
Novesta Township	Page 39
Tuscola Township	Page 40
Vassar Township	Page 41
Watertown Township	Page 42
Wells Township	Page 43
Wisner Township	Page 44
City of Caro	Page 45
City of Vassar	Page 46
Compilation of Overall Estimated Tax Revenue	Page 47

Government Unit School District & Taxable Status	Gov't Unit (summer)	Gov't Unit (winter)	Total Gov't Unit	Village (summer)	Village T (winter) V	Total I Village (s	Library I summer) (i	Library (winter) l	Total Au Library N	Authority A Name (s	Authority Au (summer) (v	Authority T (winter) Aut	Total Co Authority (sur	County Co (summer) (w	County T (winter) Cc	Total Sch County (sum	School School summer) (winter)	ool Total iter) School	l I.S.D. ol Name	I.S.D. (summer). I.S.D. ier) (winter)	. Total er) I.S.D.	SET	Total Annual Levy	Total Summer Levy	Total Winter Levy	
Atron-Towakip Atron-Fairgrowe School District [Non-PRE] Atron-Fairgrowe School District [PRE] Atron-Fairgrowe School District [Ion. Personal] Atron-Fairgrowe School District [Ind. Personal]	00000 00000 00000 000000	5.2224 5.2224 5.2224 5.2224	5.2224 5.2224 5.2224 5.2224				0.0000.0	0.7916 0.7916 0.7916 0.7916 0.7916	0.7916 0.7916 0.7916 0.7916		0.0000 0.00000 0.00000 0.00000	0.0000.0	0.0000 0.0000 0.0000 3. 0.0000 3. 0.0000	3.9141 4 3.9141 4 3.9141 4 3.9141 4	4.3980 8. 4.3980 8. 4.3980 8. 4.3980 8.	8.3121 0.0 8.3121 0.0 8.3121 0.0 8.3121 0.0	0.0000 20.6500 0.0000 2.6500 0.0000 8.6500 0.0000 2.6500	500 20.6500 500 2.6500 500 8.6500 500 2.6500	00 Tuscola 00	0.0000 0.00000 0.00000	00 4.2409 00 4.2409 00 4.2409 00 4.2409 00 4.2409	19 4.2409 19 4.2409 19 4.2409 19 4.2409	6.0000 6.0000 9.00000 9.00000 9.000000	45.2170 27.2170 33.2170 21.2170	1419.9 1419.9 1419.9 1419.9 1419.9 1419.8	35.3029 17.3029 23.3029 17.3029	
Unioniville-Selewaing School District (Non-PRE) Unionville-Selewaing School District (PRE) Unionville-Selewaing School District (con. Personal) Unionville-Selewaing School District (Ind. Personal)	0000.0	5.2224 5.2224 5.2224 5.2224	5.2224 5.2224 5.2224 5.2224			-	0.0000 0.0000 0.0000 0.0000	0.0000 0.0000 0.0000 0.0000	0.0000 0.0000 0.0000	-	0.0000 0.0000 0.0000 0.0000	0.0000.0	0.0000 3. 0.0000 3. 0.0000 3. 0.0000 3.	3.9141 4 3.9141 4 3.9141 4 3.9141 4	4.3980 8. 4.3980 8. 4.3980 8. 4.3980 8.	8.3121 0.0 8.3121 0.0 8.3121 0.0 8.3121 0.0	0.0000 23.7 0.0000 5.72 0.0000 11.7 0.0000 5.72	23.7200 23.7200 5.7200 5.7200 11.7200 11.7200 5.7200 5.7200	00 10 Tuscola 10	0.0000 0.0000 0.0000 0.000000	00 4.2409 00 4.2409 00 4.2409 00 4.2409 00 4.2409	9 4.2409 9 4.2409 9 4.2409 9 4.2409	9 6.0000 9 6.0000 9 6.0000	47.4954 29.4954 35.4954 23.4954	1 9.9141 9.9141 1 9.9141 1 9.9141 1 3.9141	37.5813 19.5813 25.5813 19.5813	
Almer Charter Township Akron-Fairgrowe School District [Non-PRE] Akron-Fairgrowe School District [PRE] Akron-Fairgrowe School District [Ioch. Personal] Akron-Fairgrowe School District [Ind. Personal]	0000.0 0000.0 0000.0	3.4364 3.4364 3.4364 3.4364	3.4364 3.4364 3.4364 3.4364 3.4364					0.7916 0.7916 0.7916 0.7916 0.7916	0.7916 0.7916 0.7916 0.7916 0.7916	Caro Transit Authority					4,3980 8. 4,3980 8. 4,3980 8. 4,3980 8. 4,3980 8.	8.3121 0.0 8.3121 0.0 8.3121 0.0 8.3121 0.0	0.0000 20.6500 0.0000 2.6500 0.0000 8.6500 0.0000 2.6500	500 20.6500 500 2.6500 500 8.6500 500 2.6500	00 10 Tuscola 10 0		00 4.2409 00 4.2409 00 4.2409 00 4.2409 00 4.2409	9 4.2409 9 4.2409 9 4.2409 9 4.2409	6.0000 6.0000 6.0000 9.0.0000	45.4214 27.4214 33.4214 21.4214			
Gros School District [Neu-PHE] Garo School District [Neu-PHE] Garo School District [Com. Personal] Garo School District [Ind. Personal]	0000.0 0000.0 0000.0	3.4364 3.4364 3.4364 3.4364	3.4364 3.4364 3.4364 3.4364 3.4364	6		-	0.0000 0.0000 0.0000 0.0000	1.4882 1.4882 1.4882 1.4882	1.4882 1.4882 1.4882 1.4882 1.4882	Caro Caro A Transit Authority	000000000000000000000000000000000000000	1.9904 1. 1.9904 1. 1.9904 1. 1.9904 1.	1.9904 3. 1.9904 3. 1.9904 3. 1.9904 3.	3.9141 4 3.9141 4 3.9141 4 3.9141 4 3.9141 4	4.3980 8. 4.3980 8. 4.3980 8. 4.3980 8. 4.3980 8.	8.3121 0.0 8.3121 0.0 8.3121 0.0 8.3121 0.0	0.0000 23.6 0.0000 5.65 0.0000 11.6 0.0000 5.65	23.6428 23.6428 5.6500 5.6500 11.6428 11.6428 5.6500 5.6500	28 00 Tuscola 00	0.0000.0	00 4.2409 00 4.2409 00 4.2409 00 4.2409 00 4.2409	9 4.2409 9 4.2409 9 4.2409 9 4.2409	9 6.0000 9 6.0000 9 6.0000	49.1108 31.1180 37.1108 25.1180	8 9.9141 0 9.9141 8 9.9141 0 3.9141	39.1967 21.2039 27.1967 21.2039	N 0 2 0
Cass ChySchool District [Non-PRE] Cass ChySchool District [PRE] Cass ChySchool District [Com. Personal] Cass ChySchool District [Ind. Personal]	0.000.0 0.000.0 0.0000.0	3.4364 3.4364 3.4364 3.4364 3.4364	3.4364 3.4364 3.4364 3.4364 3.4364			-	0.0000 0.0000 0.0000 0.0000 0.0000	0.0000 0.0000 0.0000 0.0000	0.0000 T 0.0000 A 0.0000 Au 0.0000	Caro Caro (Transit (Authority (0.0000 0.0000 0.0000 0.0000	1.9904 1. 1.9904 1. 1.9904 1. 1.9904 1.	1.9904 3. 1.9904 3. 1.9904 3. 1.9904 3.	3.9141 4 3.9141 4 3.9141 4 3.9141 4	4.3980 8. 4.3980 8. 4.3980 8. 4.3980 8.	8.3121 0.0 8.3121 0.0 8.3121 0.0 8.3121 0.0	0.0000 20.8813 0.0000 3.0000 0.0000 8.8813 0.0000 3.0000	813 20.8813 000 3.0000 813 8.8813 000 3.0000	13 10 Tuscola 10	0.0000	00 4.2409 00 4.2409 00 4.2409 00 4.2409 00 4.2409	9 4.2409 9 4.2409 9 4.2409 9 4.2409	9 6.0000 9 6.0000 9 6.0000	44.8611 26.9798 32.8611 20.9798	1 9.9141 8 9.9141 1 9.9141 8 3.9141	34.9470 17.0657 22.9470 17.0657	0 0 0 0
Arbeit Township Frankenmuth School District (Non-PRE) Frankenmuth School District (PRE) Frankenmuth School District (Cun. Personal) Frankenmuth School District (Ind. Personal)	0000'0 0000'0 0000'0	3.7652 3.7652 3.7652 3.7652	3.7652 3.7652 3.7652 3.7652 3.7652				0.0000 0.0000.0 0.0000.0	0.9498 0.9498 0.9498 0.9498 0.9498	0.9498 0.9498 0.9498 0.9498			0.0000.0	0.0000 0.0000 0.0000 3. 0.0000 3. 0.0000 3.	3.9141 4 3.9141 4 3.9141 4 3.9141 4 3.9141 4	4.3980 8. 4.3980 8. 4.3980 8. 4.3980 8.	8.3121 0.0 8.3121 0.0 8.3121 0.0 8.3121 0.0	0.0000 22.0 0.0000 4.07 0.0000 10.0 0.0000 10.0	22.0764 22.0764 4.0764 4.0764 10.0764 10.0764 4.0764 4.0764	64 64 Saginaw 64 Saginaw	0.0000	00 4.6438 00 4.6438 00 4.6438 00 4.6438 00 4.6438	 4.6438 4.6438 4.6438 4.6438 4.6438 4.6438 	8 6.0000 8 6.0000 8 6.0000 8 0.0000	45.7473 27.7473 33.7473 21.7473	9.9141 9.9141 9.9141 3 9.9141	35.8332 17.8332 23.8332 17.8332	~ ~ ~ ~
Millington School District (Non-PRE) Millington School District (PRE) Millington School District (com Personal) Millington School District (Ind. Personal)	0000.0 0000.0 0000.0	3.7652 3.7652 3.7652 3.7652	3.7652 3.7652 3.7652 3.7652			-		0.9498 0.9498 0.9498 0.9498 0.9498	0.9498 0.9498 0.9498 0.9498	_		0.0000 0.00000 0.000000	0.0000 3. 0.00000 3. 000000 3. 000000 3. 000000 3. 000000 3. 000000 3. 000000 3. 000000 3. 000000 3. 000000 3. 0000000 3. 00000000	3.9141 4 3.9141 4 3.9141 4 3.9141 4 3.9141 4	4.3980 8. 4.3980 8. 4.3980 8. 4.3980 8.	8.3121 0.0 8.3121 0.0 8.3121 0.0 8.3121 0.0	0.0000 20.9017 0.0000 2.9017 0.0000 8.9017 0.0000 2.9017	017 20.9017 017 2.9017 017 8.9017 017 2.9017 017 2.9017	17 7 7 7	0.0000	00 4.2409 00 4.2409 00 4.2409 00 4.2409	9 4.2409 9 4.2409 9 4.2409 9 4.2409	9 6.0000 9 6.0000 9 0.0000	44.1697 26.1697 32.1697 20.1697	7 9.9141 7 9.9141 7 9.9141 7 3.9141	34.2556 16.2556 22.2556 16.2556	10, 10, 10, 10,
Vasar School District (Non-PRE) Vasar School District (PRE) Vasar School District (Com. Personal) Vasar School District (Ind. Personal)	0000.0 0000.0 0000.0	3.7652 3.7652 3.7652 3.7652 3.7652	3.7652 3.7652 3.7652 3.7652			-	0.0000 0.0000.0 0.0000.0	0.9498 0.9498 0.9498 0.9498 0.9498	0.9498 0.9498 0.9498 0.9498	-	0.0000 0.0000 0.0000 0.0000 0.0000	0.0000 0.00000 0.00000 0.00000 0.00000	0.0000 0.0000 0.0000 0.0000 0.0000 0.0000 0.0000	3.9141 4 3.9141 4 3.9141 4 3.9141 4 3.9141 4	4.3980 8. 4.3980 8. 4.3980 8. 4.3980 8.	8.3121 0.0 8.3121 0.0 8.3121 0.0 8.3121 0.0	0.0000 20.8 0.0000 3.00 0.0000 8.83 0.0000 3.00	20.8312 20.8312 3.0000 3.0000 8.8312 8.8312 3.0000 3.0000	12 0 Tuscola 0	0.0000 0.0000 0.0000	00 4.2409 00 4.2409 00 4.2409 00 4.2409 00 4.2409	9 4.2409 9 4.2409 9 4.2409 9 4.2409	9 6.0000 9 6.0000 9 6.0000 9 0.0000	44.0992 26.2680 32.0992 20.2680	2 9.9141 0 9.9141 2 9.9141 0 3.9141	34.1851 16.3539 22.1851 16.3539	

Government Unit	Gov't Unit			Village	Village	Total	Library	Library		····· >									I ISD.	I.S.D.		Total		Total Annual	Total Summer	Total Winter
School District & Taxable Status	(summer)	(winter)	Gov t Unit	(summer)	(winter)	VIIIage	(summer)	(winter)	LIDrary	Name (si	(summer) (w	(winter) Auti	Authority (sur	(summer) (w	(winter) CO	county (sum	(summer) (wini	(winter) School		(summer)	er) (winter	_	ж.	Levy	Levy	Levy
Columbia Township Owendale-Gagetown School District [Non-PRE]	0.0000	6.3912	6.3912				0.0000	0,0000	0.0000					3.9141 4.	3980 8.5			20.0500 20.0500	0(0,0000	0 4.8886	5 4.8886	6.0000	45,6419	9.9141	35.7278
Owendale-Gagetown School District [PRE]	0.0000	6.3912	6.3912				0.0000	0.0000	0.0000		0.0000	0.0000 0.0	0.0000 3.			8.3121 0.0	0.0000 2.0500							27.6419	9.9141	17.7278
Owendale-Gagetown School District [Com. Personal]	0.0000	6.3912	6.3912				0.0000	0.0000	0.0000										00 Huron					33.6419	9.9141	23.7278
Owendale-Gagetown School District [Ind. Personal]	0.0000	6.3912	6.3912				0.0000	0.0000	0.0000	-				3.9141 4.	1.3980 8.5		0.0000 2.0500		0	0.0000	0 4.8886	5 4.8886	0.0000	21.6419	3.9141	17.7278
Akron-Fairgrove School District [Non-PRE]	0.0000	6.3912	6.3912				0.0000	0.7916	0.7916			Ē	0.0000 3.		1.3980 8.3	8.3121 0.0	0.0000 20.6	20.6500 20.6500	0	0.0000	0 4.2409	9 4.2409	6.0000	46.3858	9.9141	36.4717
Akron-Fairgrove School District [PRE]	0.0000	6.3912	6.3912				0.0000	0.7916	0.7916		0.0000 0								ol Turcol			9 4.2409		28.3858	9.9141	18.4717
Akron-Fairgrove School District [Com. Personal]	0.0000	6.3912	6.3912				0.0000	0.7916	0.7916					3.9141 4.										34.3858	9.9141	24.4717
Akron-Fairgrove School District [Ind. Personal]	0.0000	6.3912	6.3912				0.0000	0.7916	0.7916				0.0000 3.	3.9141 4.	1,3980 8.3	8.3121 0.0	0.0000 2.6500	500 2.6500	9	0.0000	0 4.2409	9 4.2409	0.0000	22.3858	3.9141	18.4717
Caro School District [Non-PRE]	0.0000	6.3912	6.3912				0.0000	0.0000	0.0000			0.0000 0.0			1.3980 8.3	. 	0.0000 23.6	23.6428 23.6428	28	0.0000	0 4.2409	9 4.2409	6.0000	48.5870	9.9141	38.6729
Caro School District [PRE]	0.0000	6.3912	6.3912				0.0000	0.0000	0.0000	-			0.0000 3.	3.9141 4.		8.3121 0.0		5.6500 5.6500				9 4.2409		30.5942	9.9141	20.6801
Caro School District [Com. Personal]	0.0000	6.3912	6.3912				0.0000	0.0000	0.0000		0.0000 0		0.0000 3.	3.9141 4.	1.3980 8.3		0.0000 11.6	11.6428 11.6428	28 105004		0 4.2409	9 4.2409	6.0000	36.5870	9.9141	26.6729
Caro School District [Ind. Personal]	0.0000	6.3912	6.3912				0.0000	0.0000	0.0000				0.0000 3.	8.9141 4.	1,3980 8.3	8.3121 0.0	0.0000 5.6500	500 5.6500	0	0.0000	0 4.2409	9 4.2409	0.0000	24.5942	3.9141	20.6801
Case City School District Non-PBFI	0,000	6 3012	6 3012				00000	0,000	00000				2 0000	_	13980 8	8 3 1 2 1	0 0000 20 8	20.8813 20.8813	13	0000	0 4 2409	4 2409	60000	45 8255	9 9141	35 9114
Case City School District [DRF]	0,000	6 3912	6 3912				00000	0,000 0	00000			00000		3 9141 4										27 9442	9 9141	18.0301
Cass City School District [Com. Personal]	0.0000	6.3912	6.3912				0.0000	0.0000	0.0000										Tuscola					33.8255		23.9114
Cass City School District [Ind. Personal]	0.0000	6.3912	6.3912				0.0000	0.0000	0.0000		0.0000					8.3121 0.0			9	0.0000				21.9442		18.0301
Unionville-Sebewaing School District [Non-PRE]	0.0000	6.3912	6.3912				0.0000	0.0000	0.0000		0.0000 0	0.0000 0.0		3.9141 4.	·····				00	0.0000				48.6642	9.9141	38.7501
Unionville-Sebewaing School District [PRE]	0.0000	6.3912	6.3912				0.0000	0.0000	0.0000				0.0000 3.					5.7200 5.720	D0 Tuerola	0.0000				30.6642	9.9141	20.7501
Unionville-Sebewaing School District [Com. Personal]	0.0000	6.3912	6.3912				0.0000	0.0000	0.0000															36.6642	9.9141	26.7501
Unionville-Sebewaing School District [Ind. Personal]	0.0000	6.3912	6.3912				0.0000	0.0000	0.0000		0.0000	0.0000.0	0.0000 3.	3.9141 4.	1,3980 8.5	8.3121 0.0	0.0000 5.7200	200 5.7200	9	0.0000	0 4.2409	9 4.2409	0.0000	24.6642	3.9141	20.7501
Dayton Township																										
Kingston School District [Non-PRE]	0.0000	3.1431	3.1431				0.0000	0.7500	0.7500	-			0.0000 3.	3.9141 4.	1,3980 8.3	8.3121 0.0	0.0000 23.00	23.0000 23.0000	00	0.0000	0 4.2409	9 4.2409	6.0000	45.4461	9.9141	35.5320
Kingston School District [PRE]	0.0000	3.1431	3.1431				0.0000	0.7500	0.7500	-	0.0000 0	0.0000 0.0			1.3980 8.3			5.0000 5.0000	D0 Turroh		0 4.2409	9 4.2409	6.0000	27.4461	9.9141	17.5320
Kingston School District [Com. Personal]	0.0000	3.1431	3.1431				0.0000	0.7500	0.7500						1.3980 8.3	8.3121 0.0		11.0000 11.0000						33.4461	9.9141	23.5320
Kingston School District [Ind. Personal]	0.0000	3.1431	3.1431				0.0000	0.7500	0.7500	-			0.0000 3.		4.3980 8.3		0.0000 5.00		0	0.0000		9 4.2409	0.0000	21.4461	3.9141	17.5320
Manufis Cohool District (Non DDE)	00000	1011 0	1011 0				00000	0.7500	0.7500		-		c 0000 0			00 1010	0 0 0 0 0 0	000300 000300	0	00000	0070 7 0	0070 7	0000	0461 64	0.0141	000000
Manuallo Solvool District (NOFF NL)	00000	10110	10410				00000	0.7500	0.7500										8 4		••••			5000 JC	14100	0003700
Mayothe School District [FAG]	0,000 0	1041.0	1047.0				000000	0057.0	0.7500										Tuscola					1044.02		070001
Mayville School District [Doil. Personal]	0.0000	3.1431	3.1431				0.0000	0.7500	0.7500		0.0000	0.0000						000 4.0000	ç ç	0.0000				20.4461		16.5320
Mayville School District [Ind. Personal]	0.0000	3.1431	3.1431				0.0000	0.7500	0.7500			••••					••••		0	0.00		1.240	•••	4.2409	4.2409 0.0000	4.2409 0.0000 20.4461

Rates
lage
Ξ
County
Tuscola

MertorMertor00 <td< th=""><th>Government Unit School District & Taxable Status</th><th>Gov't Unit (summer)</th><th>Gov't Unit (winter)</th><th>Total Gov't Unit</th><th>Village (summer)</th><th>Village (winter)</th><th>Total Village</th><th>Library (summer)</th><th>Ubrary (winter)</th><th>Total Library</th><th>Authority Name</th><th>Authority (summer)</th><th>Authority (winter)</th><th>Total Authority</th><th>County (summer)</th><th>County (winter)</th><th>Total County (</th><th>School [summer] (</th><th>School T (winter) Sc</th><th>School h</th><th>I.S.D. Name (s</th><th>I.S.D. I (summer) (v</th><th>l.S.D. ' (winter) I</th><th>Total I.S.D.</th><th>A SET</th><th>Annual Sur Levy L</th><th>Summer Winter Levy Levy</th></td<>	Government Unit School District & Taxable Status	Gov't Unit (summer)	Gov't Unit (winter)	Total Gov't Unit	Village (summer)	Village (winter)	Total Village	Library (summer)	Ubrary (winter)	Total Library	Authority Name	Authority (summer)	Authority (winter)	Total Authority	County (summer)	County (winter)	Total County (School [summer] (School T (winter) Sc	School h	I.S.D. Name (s	I.S.D. I (summer) (v	l.S.D. ' (winter) I	Total I.S.D.	A SET	Annual Sur Levy L	Summer Winter Levy Levy
Openentiation Openenti	enmark Township Frankenmuth School District [Non-PRF]	00000	3.4518	3.4518				00000	0.9965	5966.0		0.000	0.000	0.000	3.9141	4.3980	8.3121			0764							141 35,5665
Interfact000101010101010	Frankenmuth School District [PRE]	0.0000	3.4518	3.4518				0.0000	0.9965	0.9965		0.0000	0.0000	0.0000	3.9141	4.3980	8.3121										
Open clupped from Open Jos	Frankenmuth School District [Com. Personal]	0.0000	3.4518	3.4518				0.0000	0.9965	0.9965		0.0000	0.0000	0.0000	3.9141	4.3980	8.3121		•••••								
1000 1010 <th< td=""><td>Frankenmuth School District [Ind. Personal]</td><td>0.0000</td><td>3.4518</td><td>3.4518</td><td></td><td></td><td></td><td>0.0000</td><td>0.9965</td><td>0.9965</td><td></td><td>0.0000</td><td>0.0000</td><td>0.0000</td><td>3.9141</td><td>4.3980</td><td>8.3121</td><td></td><td></td><td>.0764</td><td></td><td></td><td></td><td></td><td></td><td></td><td></td></th<>	Frankenmuth School District [Ind. Personal]	0.0000	3.4518	3.4518				0.0000	0.9965	0.9965		0.0000	0.0000	0.0000	3.9141	4.3980	8.3121			.0764							
Interfact00001001<	Raass School District [Non-DRF]	00000	3 4518	3 45.18		Î	Ī	0,000	0 QQAE	0 qq65		0,000	00000	0,000	3 01/1	4 3080	8 3 1 2 1	Ť		8000					Ŧ		141 34 887
Differention Display	reces outdot plantet (rooth root) Passa Sabaal District (root)	00000	01010	14140				00000	10000	10000		00000	00000	00000	14100		1210.0			0000							
Indevending to the probability of the probabi	Reese School District [Com_Barrood]	0.0000	01010	0101.0				0,0000	2000.0	0.9900		00000	00000	0,0000	1416.0	000001	1210.0										
Image: international control of the contro	Reese School District (Lotti. Personal) Reese School District (Ind. Dersonal)	0,000	3.4518	3.4518				0.0000	0.9965	2966.0		0.000	0.000.0	0.0000	3 9141	43980	8.3121			0000							141 16.8877
CircleCom <th< td=""><td></td><td></td><td></td><td></td><td></td><td></td><td></td><td></td><td></td><td></td><td></td><td></td><td></td><td></td><td></td><td></td><td></td><td></td><td></td><td></td><td></td><td></td><td></td><td></td><td></td><td></td><td></td></th<>																											
Include <t< td=""><td>Vassar School District [Non-PRE]</td><td>0.0000</td><td>3.4518</td><td>3.4518</td><td></td><td></td><td></td><td>0.0000</td><td>0.9965</td><td>0.9965</td><td></td><td>0.0000</td><td>0.0000</td><td>0.0000</td><td>3.9141</td><td>4.3980</td><td>8.3121</td><td></td><td>ļ</td><td>1,8312</td><td></td><td></td><td>ļ</td><td>ļ</td><td>-</td><td></td><td>·····</td></t<>	Vassar School District [Non-PRE]	0.0000	3.4518	3.4518				0.0000	0.9965	0.9965		0.0000	0.0000	0.0000	3.9141	4.3980	8.3121		ļ	1,8312			ļ	ļ	-		·····
Circle MeriantCold34363	Vassar School District [PRE]	0.0000	3.4518	3.4518				0.0000	0.9965	0.9965		0.0000	0.0000	0.0000	3.9141	4.3980	8.3121										141 16.0872
Interfluttrenel00013121321421	Vassar School District [Com. Personal]	0.0000	3.4518	3.4518				0.0000	0.9965	0.9965		0.0000	0.0000	0.0000	3.9141	4,3980	8.3121										
molecularity 0000 137 347 1300 2000	Vassar School District [Ind. Personal]	0.0000	3.4518	3.4518				0.0000	0.9965	0.9965		0.0000	0.0000	0.0000	3.9141	4.3980	8.3121			0000							141 16.0872
Standbulktict000051313174 </td <td>kland Township</td> <td></td> <td> </td> <td></td> <td></td> <td></td> <td></td> <td> </td> <td></td> <td> </td> <td></td> <td></td> <td></td> <td>-</td> <td></td> <td></td>	kland Township																								-		
Monolinet(Family 2000 5511 531) Monoline (Family 2000 55	Owendale-Gagetown School District [Non-PRE]	0.0000	3.6374	3.6374				0.0000	1.0936	1.0936		0.0000	0.0000	0.0000	3.9141	4.3980	8.3121			0.0500							
way found31331343134313443803134438031344380313443804386 <t< td=""><td>Owendale-Gagetown School District [PRE]</td><td>0.0000</td><td>3.6374</td><td>3.6374</td><td></td><td>••••</td><td></td><td>0.0000</td><td>1.0936</td><td>1.0936</td><td></td><td>0.0000</td><td>0.0000</td><td>0.0000</td><td>3.9141</td><td>4.3980</td><td>8.3121</td><td></td><td>••••</td><td></td><td></td><td>••••</td><td></td><td></td><td></td><td></td><td>141 16.0676</td></t<>	Owendale-Gagetown School District [PRE]	0.0000	3.6374	3.6374		••••		0.0000	1.0936	1.0936		0.0000	0.0000	0.0000	3.9141	4.3980	8.3121		••••			••••					141 16.0676
wischelichtricht00003541370	Owendale-Gagetown School District [Com. Personal]	0.0000	3.6374	3.6374				0.0000	1.0936	1.0936		0.0000	0.0000	0.0000	3.9141	4.3980	8.3121										
Interform Interform <t< td=""><td>Owendale-Gagetown School District [Ind. Personal]</td><td>0.0000</td><td>3.6374</td><td>3.6374</td><td></td><td></td><td></td><td>0.0000</td><td>1.0936</td><td>1.0936</td><td></td><td>0.0000</td><td>0.0000</td><td>0.0000</td><td>3.9141</td><td>4.3980</td><td>8.3121</td><td></td><td></td><td>.0500</td><td></td><td></td><td></td><td></td><td></td><td></td><td></td></t<>	Owendale-Gagetown School District [Ind. Personal]	0.0000	3.6374	3.6374				0.0000	1.0936	1.0936		0.0000	0.0000	0.0000	3.9141	4.3980	8.3121			.0500							
Interplative00003511371137113701 <td>Case City School District [Non-DBF]</td> <td>00000</td> <td>3 6374</td> <td>3 6374</td> <td></td> <td>Ì</td> <td></td> <td>00000</td> <td>1 0036</td> <td>1 0036</td> <td></td> <td>0,000</td> <td>00000</td> <td>0,000</td> <td>3 01/11</td> <td>4 3080</td> <td>8 3121</td> <td>-</td> <td></td> <td>8813</td> <td></td> <td></td> <td></td> <td></td> <td>Ŧ</td> <td></td> <td></td>	Case City School District [Non-DBF]	00000	3 6374	3 6374		Ì		00000	1 0036	1 0036		0,000	00000	0,000	3 01/11	4 3080	8 3121	-		8813					Ŧ		
Sint from record00005435645645601361436053143605314360531436053343605302360 <td>Case City School District [PRF]</td> <td>0.000</td> <td>3 6374</td> <td>3 6374</td> <td></td> <td></td> <td></td> <td>0.000.0</td> <td>1 0936</td> <td>1 0936</td> <td></td> <td>0.000</td> <td>0,000</td> <td>0.000</td> <td>3 9141</td> <td>43980</td> <td>8.3121</td> <td></td> <td></td> <td></td> <td></td> <td></td> <td></td> <td></td> <td></td> <td></td> <td>141 16.3699</td>	Case City School District [PRF]	0.000	3 6374	3 6374				0.000.0	1 0936	1 0936		0.000	0,000	0.000	3 9141	43980	8.3121										141 16.3699
Interfluit 0000 3434 3434 3434 3434 3434 3436	Cass City School District (Com. Personal)	0.0000	3.6374	3.6374				0.0000	1.0936	1.0936		0.0000	0.0000	0.0000	3.9141	4.3980	8.3121										
CHICAPPEII COUDD 4755 4756 4706	Cass City School District [Ind. Personal]	0.0000	3.6374	3.6374				0.0000	1.0936	1.0936		0.0000	0.0000	0.0000	3.9141	4.3980	8.3121			0000							141 16.3699
Internation 0.0000 4.753																									_		
Internation0.00001.7534.733 </td <td>llington Township</td> <td>0000 0</td> <td>C235.4</td> <td>1 75.60</td> <td></td> <td></td> <td></td> <td>00000</td> <td>1 400</td> <td>0007 1</td> <td></td> <td>00000</td> <td>00000</td> <td>00000</td> <td>10.00</td> <td>0000.4</td> <td>1010</td> <td></td> <td></td> <td>0040</td> <td></td> <td></td> <td></td> <td></td> <td></td> <td></td> <td>144 201707</td>	llington Township	0000 0	C235.4	1 75.60				00000	1 400	0007 1		00000	00000	00000	10.00	0000.4	1010			0040							144 201707
Cline Propried 0.0000 1.753 7.730	Caro School District [Non-PKE]	0,000,0	4.7563	4./503				0,0000	1.4682	1 4007		0,000 0	0,000,0	0.0000	1416.5	4,3980	8.5121			5.0428 6500							
clind. Frenerali00004.7534.75	Caro School District [Com. Personal]	0,000	4 7563	4.7563				0.0000	1.4882	1 4887		0.000	0,000,0	0.000.0	3.9141	43980	8.3121										
Internation	Caro School District [Ind. Personal]	0.0000	4.7563	4.7563				0.0000	1.4882	1.4882		0.0000	0,0000	0.0000	3.9141	4.3980	8.3121			6500							141 20.5334
Interfer 0000 1753																								•••••			•••••
Instrict (FMI) 0.0000 1.75333 1.75333 1.75333 1.753333 1.753333 1.75333	Cass City School District [Non-PRE]	0.0000	4.7563	4.7563				0.0000	0.0000	0.0000		0.0000	0.0000	0.0000	3.9141	4.3980	8.3121			1,8813					-		141 34.2765
District [cm, Personal] 0.000 3.753 4.753 7.713 0.000 10.001 <td>Cass City School District [PRE]</td> <td>0.0000</td> <td>4.7563</td> <td>4.7563</td> <td></td> <td></td> <td></td> <td>0.0000</td> <td>0.0000</td> <td>0.0000</td> <td></td> <td>0.0000</td> <td>0.0000</td> <td>0.0000</td> <td>3.9141</td> <td>4,3980</td> <td>8.3121</td> <td></td> <td></td> <td></td> <td></td> <td></td> <td></td> <td></td> <td></td> <td></td> <td>•••••</td>	Cass City School District [PRE]	0.0000	4.7563	4.7563				0.0000	0.0000	0.0000		0.0000	0.0000	0.0000	3.9141	4,3980	8.3121										•••••
Markenel (Interference) Markenel (Inte	Cass City School District (com. Personal)	0,000,0	4./503	4./503				0.0000	0.0000	0,0000		0,000	0,000,0	0.0000	3.9141	4 2000	1215.8			.8813							141 22.2765
witchelbert(hen-FHE) 0.0000 7.075 7.0705		00000							00000					00000	1.100	-											
0.000 7/05 <t< td=""><td>mwood Township</td><td></td><td></td><td></td><td> </td><td></td><td></td><td></td><td></td><td></td><td></td><td></td><td></td><td> </td><td></td><td></td><td> </td><td></td><td></td><td> </td><td> </td><td>•••••</td><td>·····</td><td></td><td>-</td><td>I</td><td>•••••</td></t<>	mwood Township																					•••••	·····		-	I	•••••
$ \ \ \ \ \ \ \ \ \ \ \ \ \ $	Owendale-Gagetown School District [Non-PRE]	0.0000	7.0705	7.0705				0.0000	1.0936	1.0936		0.0000	0.0000	0.0000	3.9141	4.3980	8.3121			0.0500							141 37,5007
0.000 7/05 7/05 7/05 7/05 7/05 7/05 7/05 7/05 7/06 8.311 0.000 8.341 6.393 8.311 0.000 8.466 6.600 1.3448 8.486 6.600 1.3448 8.446 6.000 1.3444 8.311 0.000 2.660 0.000 1.3444 8.4360 8.600 1.366 4.366 4.366 6.364 4.366 4.366 6.360 1.3444 6.3448 6.366 0.000 1.3444 8.4360 8.501 0.500 1.3444 8.436 6.3611 0.360 1.3446 6.3486 4.366 6.3611 0.361 4.366 6.3611 0.3614 4.366 6.3611 0.3611 2.3448 6.3660 2.3448 0.000 2.3448 0.3486 6.366 0.3001 2.3448 0.3486 0.3486 0.3486 0.000 2.3448 0.000 1.395 1.391 0.311 0.000 2.3811 0.300 2.3438 2.3498 2.3496 6.	Owendale-Gagetown School District [PRE]	0.0000	7.0705	7.0705				0.0000	1.0936	1.0936		0.0000	0.0000	0.0000	3.9141	4,3980	8.3121										
I Personal 0.000 7/05 7/05 7/05 7/05 7/05 7/05 7/05 7/05 7/05 7/06 4.396 8.311 0.000 2/66 0.000 4.386 4.3495 0.314 0.0000 7/05 7/05 7/05 7/05 7/05 0.000 4.395 8.311 0.000 2/680 4.3495 6.000 4.7348 0.0000 7/05 7/05 7/05 0.0000 1/935 0.000 0.000 8.311 0.000 2/680 4.3495 6.000 4.7349 0.0000 7/05 7/05 0.0000 1/935 0.0000 0.0000 3.944 4.3996 8.311 0.0000 4.3495 6.0000 4.7394 0.0000 1/935 0.0000 0.0000 0.0000 0.0000 0.0000 4.3496 6.0000 4.7495 6.0000 2.7714 0.0000 1/935 8.311 0.0000 8.833 14.3495 6.0000 4.3495 6.0000	Owendale-Gagetown School District [Com. Personal]	0.0000	7.0705	7.0705				0.0000	1.0936	1.0936		0.0000	0.0000	0.0000	3.9141	4.3980	8.3121								_		
00000 7/705 <th< td=""><td>Owendale-Gagetown School District [Ind. Personal]</td><td>0.0000</td><td>7.0705</td><td>7.0705</td><td></td><td></td><td></td><td>0.0000</td><td>1.0936</td><td>1.0936</td><td></td><td>0.0000</td><td>0.0000</td><td>0.0000</td><td>3.9141</td><td>4.3980</td><td>8.3121</td><td></td><td></td><td>.0500</td><td></td><td></td><td></td><td></td><td>_</td><td></td><td>141 19.5007</td></th<>	Owendale-Gagetown School District [Ind. Personal]	0.0000	7.0705	7.0705				0.0000	1.0936	1.0936		0.0000	0.0000	0.0000	3.9141	4.3980	8.3121			.0500					_		141 19.5007
0 0000 7 0705 7 0705 7 0705 7 0705 7 0700 3 0300 3 3941 3 3941 3 3940 8 1311 0 0000 3 00000 3 0000 3 0000	Cass City School District [Non-PRE]	0.0000	7.0705	7.0705	***			0.0000	1.0936	1.0936		0.0000	0.0000	0.0000	3.9141	4.3980	8.3121	1		\8813		ł	ł	ļ	İ	÷	ł
0 0000 7 7075 7 7 7075 7 7 705 7 7 705 7 7 7 7	Cass City School District [PRE]	0.0000	7.0705	7.0705				0.0000	1.0936	1.0936		0.0000	0.0000	0.0000	3.9141	4.3980	8.3121										141 19,8030
0.0000 7.0705 7.0	Cass City School District [Com. Personal]	0.0000	7.0705	7.0705				0.0000	1.0936	1.0936		0.0000	0.0000	0.0000	3.9141	4.3980	8.3121										
	Cass City School District [Ind. Personal]	0.0000	7.0705	7.0705				0.0000	1.0936	1.0936		0.0000	0.0000	0.0000	3.9141	4.3980	8.3121			0000							

Millage Rates	
Tuscola County I	

Approx 1000ColubrationColubratio	Government Unit School District & Taxable Status	Gov't Unit (summer)	Gov't Unit (winter)	Total Gov't Unit	Village (summer)	Village (winter)	Total Village	Library (summer)	Library (winter)	Total A Library	Authority A Name (s	Authority Ai (summer) (i	Authority T (winter) Aut	Total Co Authority (sui	County C (summer) (v	County T (winter) Cc	Total Sc County (sun	School Scl (summer) (wi	School To (winter) Sch	Total I.S.D. School Name	I.S.D. (summer	D. I.S.D. her) (winter)). Total er) I.S.D.	I SET	Total Annual Levy	Total Summer Levy	Levy
matrix matrix<	Fairgrove Township Akron-Fairgrove School District [Non-PRE]	0.0000	5.1263	5.1263				0.0000	0.7916	0.7916	-									500	0.00				45.1209		35.2068
Interferential100101	Akron-Fairgrove School District [PRE] Akron-Fairgrove School District [Com. Personal]	0.0000	5.1263	5.1263 5.1263				0.0000	0.7916	0.7916															27.1209		17.2068 23.2068
Considentification0.000513513513513513514514514514514513<	Akron-Fairgrove School District [Ind. Personal]	0.0000	5.1263	5.1263				0.0000	0.7916	0.7916										200	0.00				21.1209		17.2068
Considenticative conditicative conditi	Caro School District [Non-PRE]	0.0000	5.1263	5.1263	- 		1	0.0000	0.0000	0.0000	-				-	- <u> </u>		1		428	00.0				47.3221		37.4080
ConditionationalComC	Caro School District [PRE]	0.0000	5.1263	5.1263				0.0000	0.0000	0.0000															29.3293		19.4152
Independent0.0001.010 <td>Caro School District [Com. Personal]</td> <td>0.0000</td> <td>5.1263</td> <td>5.1263</td> <td></td> <td></td> <td></td> <td>0.0000</td> <td>0.0000</td> <td>0.0000</td> <td></td> <td>35.3221</td> <td></td> <td>25.4080</td>	Caro School District [Com. Personal]	0.0000	5.1263	5.1263				0.0000	0.0000	0.0000															35.3221		25.4080
The exercised free (with the first free (with the f	Caro School District [Ind. Personal]	0.0000	5.1263	5.1263				0.0000	0.0000	0.0000										200	0.00				23.3293		19.4152
Secondimiction 0000 133 033 033 0340 1340	Reese School District [Non-PRE]	0.0000	5.1263	5.1263				0.0000	0.0000	0.0000	ĺ		·••···				. .	1		000	0.0		45.4793		35.5652
Interfact000013313313300001331341300133 </td <td>Reese School District [PRE]</td> <td>0.0000</td> <td>5.1263</td> <td>5.1263</td> <td></td> <td></td> <td></td> <td>0.0000</td> <td>0.0000</td> <td>0.0000</td> <td></td> <td>27.4793</td> <td></td> <td>17.5652</td>	Reese School District [PRE]	0.0000	5.1263	5.1263				0.0000	0.0000	0.0000															27.4793		17.5652
Metrol formulation 0.000 1313 </td <td>Reese School District [Com. Personal]</td> <td>0.0000</td> <td>5.1263</td> <td>5.1263</td> <td></td> <td></td> <td></td> <td>0.0000</td> <td>0.0000</td> <td>0.0000</td> <td></td> <td>33.4793</td> <td></td> <td>23.5652</td>	Reese School District [Com. Personal]	0.0000	5.1263	5.1263				0.0000	0.0000	0.0000															33.4793		23.5652
Image: instantial conditioner (instantial conditioner (instantinal conditen (instantial conditioner (instantial conditioner (in	Reese School District [Ind. Personal]	0.0000	5.1263	5.1263				0.0000	0.0000	0.0000										000	0.0				21.4793		17.5652
Interferential000013331133<	Fremont Township					 																					
Including 0000 11333 1133 1133	Caro School District [Non-Prkt]	0.000	1.3135	1.3135				0.000	0.02	0.7500				•••••						428	00.0				44.2533		34.3452
Conconditicatifiant framewale and an analysis and an an an analysis and an an an analysis and an	Caro School District [PRE]	0.0000	1.3135	1.3135				0.0000	0.7500	0.7500															26.2665		16.3524
Matrix construction Matrix	Caro School District (com. Personal)	0.000	1.3135	1.3135				0.0000	0.7500	0.7500															32.2593		22.3452
Wavelescolationt0000013151315000001315	caro scribbi District (irid. Persoriar)	00000	CCTC-T	CCTC-T					000/10	00670										000					CD07-07		#700'0T
District (FM) 0.0000 1315 1135	Mayville School District [Non-PRE]	0.0000	1.3135	1.3135				0.0000	0.7500	0.7500			ļ			·	ļ	†		888	0.00	·	ļ		41.3053		31.3912
Maywelschololistrict(on: Personal) 0000 1315 13133 1313 1313	Mayville School District [PRE]	0.0000	1.3135	1.3135				0.0000	0.7500	0.7500															24.6165		14.7024
Myrike frond bistrict (rule drectand) 0.000 1.315 1.335 0.300 0.3141 4.396 5.311 0.000 4.346 6.000 1.315 1.335 3.311 0.000 1.315 1.335 3.311 0.000 1.315 1.335 4.369 6.000 1.315 1.335 4.353 4.363 5.000 1.356 7.36	Mayville School District [Com. Personal]	0.0000	1.3135	1.3135				0.0000	0.7500	0.7500															29.3053		19.3912
effect Towney effect T	Mayville School District [Ind. Personal]	0.0000	1.3135	1.3135				0.0000	0.7500	0.7500										00	0.0				18.6165		14.7024
0000 3333 <th< td=""><td>Gilford Township</td><td></td><td>I</td><td></td><td></td><td>1</td><td>1</td><td></td><td>ľ</td><td>ŀ</td><td> </td><td></td><td> </td><td> </td><td> </td><td> </td><td> </td><td> </td><td> </td><td></td><td></td><td></td><td></td><td></td><td></td><td></td><td></td></th<>	Gilford Township		I			1	1		ľ	ŀ																	
Attentifiques/schoolbirtic(Enterime) 0.0000 4.343 4.353 5.500 7.734	Akron-Fairgrove School District [Non-PRE]	0.0000	4.3553	4.3553				0.0000	0.7916	0.7916										500	0.00				44.3499		34,4358
Attorn Flagtwork School District (or Presonal) 0.0000 4.353 4.363 6.0000 2.343 4.396 6.0000 2.343 4.396 6.0000 2.343 4.396	Akron-Fairgrove School District [PRE]	0.0000	4.3553	4.3553				0.0000	0.7916	0.7916															26.3499		16.4358
Matrix Matrix <thmatrix< th=""> <thmatrix< th=""> <thmatrix< td="" th<=""><td>Akron-Fairgrove School District [Com. Personal] Akron-Eairgrows School District [Ind. Darsonal]</td><td>0.0000</td><td>4.3553</td><td>4.3553</td><td></td><td></td><td></td><td>0.0000</td><td>0.7916</td><td>0.7916</td><td></td><td></td><td></td><td></td><td></td><td></td><td></td><td></td><td></td><td></td><td></td><td></td><td></td><td></td><td>32.3499</td><td></td><td>22.4358</td></thmatrix<></thmatrix<></thmatrix<>	Akron-Fairgrove School District [Com. Personal] Akron-Eairgrows School District [Ind. Darsonal]	0.0000	4.3553	4.3553				0.0000	0.7916	0.7916															32.3499		22.4358
Reservencie 00000 4353 4553 00000 4353 45343 45343 45343		2000	2000							240.00																	
Reve Resolution Color	Reese School District [Non-PRE]	0.0000	4.3553	4.3553				0.0000	0.9965	0.9965										000	00.0				45.7048		35.7907
Reses Cound Cound <th< td=""><td>Keese School District [PKt.]</td><td>0,000</td><td>4.3553</td><td>4.3533</td><td></td><td></td><td></td><td>0,000</td><td>5965.0</td><td>5966.0</td><td></td><td></td><td>•••••</td><td>•••••</td><td></td><td></td><td></td><td>••••</td><td></td><td></td><td></td><td></td><td></td><td></td><td>27.7048</td><td></td><td>1///1</td></th<>	Keese School District [PKt.]	0,000	4.3553	4.3533				0,000	5965.0	5966.0			•••••	•••••				••••							27.7048		1///1
Time Personal 0000 4.305 4.305 4.305 0.000 0.955 0.955 0.955 0.955 0.955 0.955 0.955 0.050 0.000 0.000 0.2614 4.380 8.311 0.000 3.640 4.249 4.249 6.000 1.4938 0.9944 1.994 3.341 4.380 8.311 0.000 2.567 3.560 4.249 4.249 6.000 1.4988 0.9944 1.954 0.000 1.4618 1.954 3.341 4.380 8.311 0.000 1.556 0.000 1.482 1.956 0.994 1.994 3.341 4.380 8.311 0.000 1.556 0.000 1.489 6.000 1.3988 9.941 1.956 0.000 1.481 1.956 0.000 1.482 1.482 0.000 1.482 1.482 0.000 1.994 3.341 4.380 3.311 0.000 1.556 0.000 1.568 6.000 1.3986 9.941 1.994 0.941 1.994 3.341 4.380 3.311 0.000 1.556 0.000 1.569 4.249 6.000 1.3988 9.941 1.956 0.000 1.481 1.948 0.000 1.482 1.482 1.482 1.944 1.994 3.341 4.380 3.311 0.000 1.568 0.000 1.429 4.249 6.000 2.398 9.941 1.940 1.	Reese School District [Com. Personal]	0.0000	4.3553	4.3553				0.0000	0.9965	0.9965															33.7048		23.7907
Indicativativality Carro 00000 1.4822 Carro 00000 1.4823 L4822 Carro 00000 1.4823 L4822 Carro 00000 1.4823 L4823 Carro 00000 1.4823 L4823 Tank 1.4823 L4823 L4823 L4823 L4823 L4823 L4823 L4823 L4833 L4833 <thl433< th=""> L4830 L4833<</thl433<>	Reese School District [Ind. Personal]	0,000.0	4,3003	4.505				00000	c066.0	5966.0										00	000				21./048		/06//11
0.0000 1.3052 3.301 0.0000 5.500 0.0000 5.500 0.0000 5.500 0.0000 7.306 9.311 0.0000 5.500 0.0000 7.306 9.314 9.311 0.0000 5.500 7.3000 7.3000 9.311 9.301	Indianfields Township	0000 0	1 2067	C306 V				00000	C001 1											001	000				0000 04		40.0665
Carocherologicarchic for Personal 0 0000 1.962 1.862 1.486		00000	4 3067	7 306.7				00000	1 4887																21 0878		7570.00
0.0000 4.3662 4.3662 4.3662 4.3662 9.25694 1.9904 1.9904 1.9904 1.9904 1.9904 3.9141 4.3880 8.3121 0.0000 5.6500 5.6500 0.0000 4.2409 4.2409 0.0000 25.9578 3.9411		0.0000	4.3062	4.3062				0.0000	1.4882																37.9806		28.0665
	Caro School District [Ind. Personal]	0.0000	4.3062	4.3062				0.0000	1.4882	1.4882										200	0.00				25.9878		22.0737

Government Unit School District & Taxable Status	Gov't Unit (summer)	Gov't Unit (winter)	Total Gov't Unit	Village (summer)	Village (winter)	Total Village	Library (summer)	Library (winter)	Total Library	Authority Name	Authority (summer)	Authority (winter)	Total Authority	County (summer)	County (winter)	Total County	School (summer)	School (winter)	Total School	I.S.D. Name	I.S.D. (summer)	I.S.D. (winter)	Total I.S.D.	SET	Annual S Levy	Summer Winter Levy Levy
Juniata Township Akron-Eairerrove School District [Non-PRF]	0.0000	4.4319	4.4319				0.000.0	1.2500	1.2500		0.000	0.000	0.000.0	3.9141	4.3980	8.3121	0.000		10.6500		0.000	4.2409		6.0000	44.88.49	9.9141 34.9708
Akron-Fairgrove School District [PRE]	0.0000	4.4319	4.4319				0.0000	1.2500	1.2500		0.0000	0,0000	0,0000	3.9141	4.3980	8.3121	0,0000	2.6500	2.6500		0.0000	4.2409	4.2409	6.0000		
Akron-Fairgrove School District [Com. Personal]	0.0000	4.4319	4.4319				0.0000	1.2500	1.2500		0.0000	0.0000	0.0000	3.9141	4.3980	8.3121	0.0000		8.6500	Tuscola	0.0000	4.2409			32.8849	
Akron-Fairgrove School District [Ind. Personal]	0.0000	4.4319	4.4319				0.0000	1.2500	1.2500		0.0000	0.0000	0.0000	3.9141	4.3980	8.3121	0.0000		2.6500		0.0000	4.2409				
Caro School District [Non-PRE]	0.0000	4.4319	4.4319				0.0000	1.4882	1.4882		0.0000	0.0000	0.0000	3.9141	4,3980	8.3121	0.0000	23.6428	23.6428		0.0000	4.2409		6.0000	48.1159	9.9141 38.2018
Caro School District [PRE]	0.0000	4.4319	4.4319				0.0000	1.4882	1.4882		0.0000	0.0000	0.0000	3.9141	4.3980	8.3121	0.0000		5.6500		0.0000	4.2409	4.2409	6.0000		
Caro School District [Com. Personal]	0.0000	4.4319	4.4319				0.0000	1.4882	1.4882		0.0000	0.0000	0.0000	3.9141	4.3980	8.3121	0.0000		11.6428	Tuscola	0.0000	4.2409		6.0000		
Caro School District [ind. Personal]	0.0000	4.4319	4.4319				0.0000	1.4882	1.4882		0.0000	0.0000	0.0000	3.9141	4.3980	8.3121	0.0000		5.6500		0.0000	4.2409		0.0000		
Reese School District [Non-PRE]	0.0000	4.4319	4.4319				0.0000	1.2500	1.2500		0.0000	0.0000	0.0000	3.9141	4.3980	8.3121	0.0000	21.8000	21,8000		0.0000	4.2409	4.2409	6.0000	46.0349	9.9141 36.1208
Reese School District [PRE]	0.0000	4.4319	4.4319				0.0000	1.2500	1.2500		0.0000	0.0000	0.0000	3.9141	4.3980	8.3121	0.0000		3.8000	Treads	0.0000	4.2409		6.0000		•••••
Reese School District [Com. Personal]	0.0000	4.4319	4.4319				0.0000	1.2500	1.2500		0.0000	0.0000	0.0000	3.9141	4.3980	8.3121	0.0000		9.8000	Inscold	0.0000	4.2409		6.0000		
Reese School District [Ind. Personal]	0.0000	4.4319	4.4319				0.0000	1.2500	1.2500		0.0000	0.0000	0.0000	3.9141	4.3980	8.3121	0.0000		3.8000		0.0000	4.2409	4.2409	0.0000		3.9141 18.1208
Vassar School District [Non-PRE]	0.0000	4.4319	4.4319				0.0000	1.2500	1.2500		0.0000	0.0000	0.0000	3.9141	4.3980	8.3121	0.0000	20.8312	20,8312		0.0000	4.2409	4.2409	6.0000	45.0661	9.9141 35.1520
Vassar School District [PRE]	0.0000	4.4319	4.4319				0.0000	1.2500	1.2500		0.0000	0.0000	0.0000	3.9141	4.3980	8.3121	0.0000		3.0000	Turcolo	0.0000	4.2409		6.0000		
Vassar School District [Com. Personal]	0.0000	4.4319	4.4319				0.0000	1.2500	1.2500		0.0000	0.0000	0.0000	3.9141	4.3980	8.3121	0.0000		8.8312	I USCOID	0.0000	4.2409		6.0000		
Vassar School District [Ind. Personal]	0.0000	4.4319	4.4319				0.0000	1.2500	1.2500		0.0000	0.0000	0.0000	3.9141	4.3980	8.3121	0.0000	3.0000	3.0000		0.0000	4.2409	4.2409	0.0000	21.2349	3.9141 17.3208
t in actors Township													[I									
Marlette School District [Non-PRE]	0.0000	3.2867	3.2867				0.0000	0.0000	0.0000		0.0000	0.0000	0.0000	3.9141	4.3980	8.3121	0.0000		19,4000		0.0000	2.5551	2.5551	6.0000	39.5539	9.9141 29.6398
Marlette School District [PRE]	0.0000	3.2867	3.2867				0.0000	0.0000	0.0000		0.0000	0.0000	0.0000	3.9141	4.3980	8.3121	0.0000	1.4000	1.4000		0.0000	2.5551	•••••	6.0000		9.9141 11.6398
Marlette School District [Com. Personal]	0.0000	3.2867	3.2867				0.0000	0.0000	0.0000		0.0000	0.0000	0.0000	3.9141	4.3980	8.3121	0.0000		7.4000	Sanilac	0.0000	2.5551	2.5551		27.5539	
Marlette School District [Ind. Personal]	0.0000	3.2867	3.2867				0.0000	0.0000	0.0000		0.0000	0.0000	0.0000	3.9141	4,3980	8.3121	0.0000		1.4000		0.0000	2.5551		0.0000		3.9141 11.6398
Cass City School District [Non-PRE]	0.0000	3.2867	3.2867				0.0000	0.0000	0.0000		0.0000	0.0000	0.0000	3.9141	4.3980	8.3121	0.0000	20.8813	20.8813		0.0000	4.2409	4.2409	6.0000		9.9141 32.8069
Cass City School District [PRE]	0.0000	3.2867	3.2867				0.0000	0.0000	0.0000		0.0000	0.0000	0.0000	3.9141	4.3980	8.3121	0.0000		3.0000	Tuccola	0.0000	4.2409		6.0000		
Cass City School District [Com. Personal]	0.0000	3.2867	3.2867				0.0000	0.0000	0.0000		0.0000	0.0000	0.0000	3.9141	4.3980	8.3121	0.0000	8.8813	8.8813	BIOTEN	0.0000	4.2409		6.0000		9.9141 20.8069
Cass City School District [Ind. Personal]	0.0000	3.2867	3.2867				0.0000	0.0000	0.0000		0.0000	0.0000	0.0000	3.9141	4.3980	8.3121	0.0000		3.0000		0.0000	4.2409	4.2409	0.0000	18.8397	3.9141 14.9256
Kingston School District [Non-PRE]	0.0000	3.2867	3.2867				0.0000	0.0000	0.0000		0.0000	0.0000	0.0000	3.9141	4.3980	8.3121	0.0000	23.0000	23.0000		0.0000	4.2409	4.2409	6.0000	44.8397	9.9141 34.9256
Kingston School District [PRE]	0.0000	3.2867	3.2867				0.0000	0.0000	0.0000		0.0000	0.0000	0.0000	3.9141	4.3980	8.3121	0.0000		5.0000		0.0000	4.2409		6.0000		9.9141 16.9256
Kingston School District [Com. Personal]	0.0000	3.2867	3.2867				0.0000	0.0000	0.0000		0.0000	0.0000	0.0000	3.9141	4.3980	8.3121	0.0000		11.0000	I uscola	0.0000	4.2409				
Kingston School District [Ind. Personal]	0.0000	3.2867	3.2867				0.0000	0.0000	0.0000		0.0000	0.0000	0.0000	3.9141	4,3980	8.3121	0.0000		5.0000		0.0000	4.2409				
Coylton Township																										
Marlette School District [Non-PRE]	0.0000	4.9786	4.9786				0.0000	0.0000	0.0000		0.0000	0.0000	0.0000	3.9141	4.3980	8.3121	0.0000		19.4000		0.0000	2.5551	2.5551	6.0000		9.9141 31.3317
Marlette School District [PRE]	0.0000	4.9786	4.9786				0.0000	0.0000	0.0000		0.0000	0.0000	0.0000	3.9141	4.3980	8.3121	0.0000		1.4000	Sanilac	0.0000	2.5551		6.0000		
Marlette School District [Com. Personal]	0.0000	4.9786	4.9786				0.0000	0.0000	0.0000		0.0000	0.0000	0.0000	3.9141	4.3980	8.3121	0.0000	7.4000	7.4000		0.0000	2.5551		6.0000	29.2458	
Mariette School District [Ind. Personal]	00000	4.9786	4.9/86				0.0000	0.000	0,0000		0.0000	0.0000	0,000	3.9141	4.3980	8.3121	0.0000		1.4000		0.0000	2.5551	1555.2	0.000		5.9141 13.331/
Kingston School District [Non-PRE]	0.0000	4.9786	4.9786				0.0000	0.0000	0.0000		0.0000	0.0000	0.0000	3.9141	4.3980	8.3121	0.0000		23.0000		0.0000	4.2409			46.5316	
Kingston School District [PRE]	0.0000	4.9786	4.9786				0.0000	0.0000	0.0000		0.0000	0.0000	0.0000	3.9141	4.3980	8.3121	0.0000		5.0000	Tuscola	0.0000	4.2409	4.2409			
Kingston School District [Com. Personal]	0.0000	4.9786	4.9786				0.0000	0.0000	0.0000		0.0000	0.0000	0.0000	3.9141	4.3980	8.3121	0.0000	11.0000	11.0000		0.0000	4.2409		6.0000	34.5316	9.9141 24.6175
Viscotos Cobool District (Ind. Dorrosol)	00000	A 0726	4 9786				0.0000	0,0000	00000		00000	00000	0.0000	3 9141	43980	0 2171	00000		5.0000		0,0000	4.2409	4.2409			3.9141 18.6175

Page 33 of 82

Americand11<	Government Unit School District & Taxable Status	Gov't Unit ((summer)	Gov't Unit (winter) 0	Total Gov't Unit (Village (summer) (Village T (winter) V	Total L Village (su	Library L summer) (v	Ubrary . (winter) L	Total Auth Library Na	Authority Aut Name (sur	Authority Aut (summer) (wi	Authority T (winter) Aut	Total Cc Authority (sur	County C (summer) (v	County T (winter) Cc	Total Sc County (sur	School Scl summer) (wi	School Total (winter) School	al I.S.D. ool Name		I.S.D. I.S. (summer) (win	I.S.D. Total (winter) I.S.D.	al SET	Total Annual Levy	Total I Summer Levy	er Winter Levy
Operational Operational <	illington Township																										
Omerication 000 111 011 <th< td=""><td>Millington School District [Non-PRE]</td><td>0.0000</td><td>2.1133</td><td>2.1133</td><td></td><td></td><td></td><td></td><td></td><td>J.9498</td><td>0</td><td></td><td></td><td></td><td></td><td></td><td></td><td></td><td></td><td>117</td><td>0.0</td><td></td><td></td><td></td><td></td><td></td><td></td></th<>	Millington School District [Non-PRE]	0.0000	2.1133	2.1133						J.9498	0									117	0.0						
Interformed 000 113 <th< td=""><td>Millington School District [PRE]</td><td>0.0000</td><td>2.1133</td><td>2.1133</td><td></td><td></td><td></td><td></td><td></td><td>7.9498</td><td>0</td><td></td><td></td><td></td><td></td><td></td><td></td><td></td><td></td><td></td><td></td><td></td><td></td><td></td><td></td><td></td><td></td></th<>	Millington School District [PRE]	0.0000	2.1133	2.1133						7.9498	0																
Operational (mark) 1111 111 111	Millington School District [Com. Personal]	0.0000	2.1133	2.1133						J.9498	0		•••••					•••••									••••
···································	Millington School District [Ind. Personal]	0.0000	2.1133	2.1133						0.9498	0									17	0.0						
Interferention0.0004.0410.0004.0410.0004.0400.0004.0404.000	ovesta Township			ľ																							
Interfact0.000.460.460.460.001.060.00<	Cass City School District [Non-PRE]	0.0000	4.2648	4.2648						1.0936	0									113	0.0						1 34,8786
District (Fine-Merial)Com0134434Com01391139113911301 <th< td=""><td>Cass City School District [PRE]</td><td>0.0000</td><td>4.2648</td><td>4.2648</td><td></td><td></td><td></td><td></td><td></td><td>1.0936</td><td></td><td></td><td></td><td></td><td></td><td></td><td></td><td></td><td></td><td></td><td></td><td></td><td></td><td></td><td>_</td><td></td><td></td></th<>	Cass City School District [PRE]	0.0000	4.2648	4.2648						1.0936															_		
Outer legitime Outo 344	Cass City School District [Com. Personal]	0.0000	4.2648	4.2648						1.0936	ö																•••••
Mol fortificienti00001256136600001266126012	Cass City School District [ind. Personal]	0.0000	4.2648	4.2648			-			1.0936	0									8	0.0						
Constrained (C)	scola Township	(•••••
Monobleric<	Frankenmuth School District [Non-PRE]	0,0000	1.5265	1.5265			ر 			1.2500	ö									764	0.0						
Toring the function of the conditionation of the conditionatindiversity of the conditionation of the conditionation of the con	Frankenmuth School District [PRE]	0.0000	1.5265	1.5265			_			1.2500	0																
Orie Distriction 1336 1365 1365 1365 1366 1376 139711 139711 139711	Frankenmuth School District [Com. Personal]	0.0000	1.5265	1.5265						1.2500	0														_		
Obstact Obstact Obstact Obstact SSB11 SSB17	Frankenmuth School District [Ind. Personal]	0.0000	1.5265	1.5265			-			1.2500	0									64	0.0						1 15,8947
00000 1325 1325 1325 1326 <t< td=""><td>Millington School District [Non-PRE]</td><td>0.0000</td><td>1.5265</td><td>1.5265</td><td></td><td></td><td>,</td><td>ļ</td><td>ļ</td><td>1.2500</td><td>0</td><td></td><td></td><td></td><td></td><td></td><td></td><td>1</td><td></td><td>117</td><td>0.0</td><td>ļ</td><td>·</td><td></td><td>t</td><td></td><td>·</td></t<>	Millington School District [Non-PRE]	0.0000	1.5265	1.5265			,	ļ	ļ	1.2500	0							1		117	0.0	ļ	·		t		·
Obstrict (functione) 0.000 1.355 1.365 1.360 1.300 1.301 3.311 0.000 4.300 3.301 3.301 3.011 3.001 3.011 3.010 3.011 </td <td>Aillington School District [PRE]</td> <td>0.0000</td> <td>1.5265</td> <td>1.5265</td> <td></td> <td></td> <td></td> <td></td> <td></td> <td>1.2500</td> <td>0</td> <td>•••••</td> <td></td> <td></td> <td></td> <td></td> <td></td> <td>••••</td> <td></td> <td></td> <td></td> <td></td> <td></td> <td></td> <td></td> <td></td> <td>1 14.3171</td>	Aillington School District [PRE]	0.0000	1.5265	1.5265						1.2500	0	•••••						••••									1 14.3171
Obstrict (Ind-Free) 0.000 1.256 1.256 0.000 1.256 1.256 0.000 1.256 1.256 0.000 1.256 1.256 <th1.256< th=""> 1.256 1.256<td>Aillington School District [Com. Personal]</td><td>0.0000</td><td>1.5265</td><td>1.5265</td><td></td><td></td><td></td><td></td><td></td><td>1.2500</td><td>0</td><td></td><td></td><td></td><td></td><td></td><td></td><td></td><td></td><td></td><td></td><td></td><td></td><td></td><td></td><td></td><td></td></th1.256<>	Aillington School District [Com. Personal]	0.0000	1.5265	1.5265						1.2500	0																
Districtiveneriti 0000 1236 <td>Villington School District [Ind. Personal]</td> <td>0.0000</td> <td>1.5265</td> <td>1.5265</td> <td></td> <td></td> <td></td> <td></td> <td></td> <td>1.2500</td> <td>0</td> <td></td> <td></td> <td></td> <td></td> <td></td> <td></td> <td></td> <td></td> <td>17</td> <td>0.0</td> <td></td> <td></td> <td></td> <td>_</td> <td></td> <td>1 14.3171</td>	Villington School District [Ind. Personal]	0.0000	1.5265	1.5265						1.2500	0									17	0.0				_		1 14.3171
Image: relation 0.0000 1.550 1.200 0.0000 1.550 1.200 0.0000 2.433 2.433 2.433 <td></td> <td>1</td> <td></td> <td>····r</td>																									1		····r
Distriction Distriction <thdistriction< th=""> <thdistriction< th=""></thdistriction<></thdistriction<>	/assar School District [Non-PRE]	0,000	1.5265	1.5265						1.2500	э (212 	0.0						
District (Mode Freenal) DODD 1.755 1.750 DODD 3.311 0.332 DODD 3.311 0.333 0.000 3.311 0.333 0.000 3.311 0.333 0.000 3.311 0.333 0.000 3.311 0.333 0.000 3.311 0.333 0.000 3.311 0.333 0.000 3.311 0.000 3.311 0.000 3.311 0.000 3.311 0.000 3.311 0.000 3.311 3.313 0.000 3.311 3.313 0.000 3.311 3.313 0.000 3.311 3.313 0.000 3.311 3.313 0.000 3.311 3.313 0.000 3.311 3.313 0.000 3.311 3.313 0.000 3.311 3.313 3.311 3.313 3.311 3.311 3.311 3.313 3.311 3.311 3.311 3.311 3.311 3.311 3.311 3.311 3.311 3.311 3.311 3.311 3.311 3.311 3.311 3.311 3.311 </td <td>Vassar School Uistrict (MKE)</td> <td>0,0000</td> <td>C07C-T</td> <td>C07C1</td> <td></td> <td></td> <td></td> <td></td> <td></td> <td>1.2500</td> <td></td>	Vassar School Uistrict (MKE)	0,0000	C07C-T	C07C1						1.2500																	
Outsit (Fig) Outor I = 000 I = 0000 I = 000 I = 000	vassar school District (Lom. Personal) Ascess School District (Ind. Bosconal)	0.000.0	1 5265	1 5265			- c			1.2500	⇒ ⊂ 							•••••		1 2							
IDenter (Hen-FHE] 0000 1000 1000 1250 <td>vasari suruu usuruu jiriu. Persoriarj</td> <td>nnnn n</td> <td>C07C-T</td> <td>C07C'T</td> <td></td> <td></td> <td></td> <td></td> <td></td> <td>00027</td> <td></td> <td></td> <td></td> <td></td> <td></td> <td></td> <td></td> <td></td> <td></td> <td>3</td> <td>3</td> <td></td> <td></td> <td></td> <td></td> <td></td> <td></td>	vasari suruu usuruu jiriu. Persoriarj	nnnn n	C07C-T	C07C'T						00027										3	3						
00000 12000 12000 <th< td=""><td>ssar Township</td><td>1</td><td> </td><td> </td><td> </td><td> </td><td> </td><td>ł</td><td>ł</td><td> </td><td> </td><td> </td><td>ł</td><td>ļ</td><td>ł</td><td>••••</td><td>ļ</td><td>h</td><td>.</td><td> </td><td> </td><td>ł</td><td> </td><td>ł</td><td></td><td>Ļ</td><td>ł</td></th<>	ssar Township	1	 	 	 	 		ł	ł			 	ł	ļ	ł	••••	ļ	h	.			ł	 	ł		Ļ	ł
Image: 10000 10000 10000 10000 10000 13210 00000 3311 4380 3311 00000 13414 3981 3311 00000 13414 3941 34300 13400 <t< td=""><td>Vlayville School District [Non-PRE]</td><td>0.0000</td><td>1.0000</td><td>1.0000</td><td></td><td></td><td></td><td></td><td></td><td>1.2500</td><td>0</td><td></td><td></td><td></td><td></td><td></td><td></td><td></td><td></td><td>388</td><td>0.0</td><td></td><td></td><td></td><td></td><td></td><td></td></t<>	Vlayville School District [Non-PRE]	0.0000	1.0000	1.0000						1.2500	0									388	0.0						
II 0.0000 1.0000 1.0000 1.2000	Mayville School District [PRE]	0.0000	1.0000	1.0000			_			1.2500	0																
1 0.000 1.000 1.000 1.2	Mayville School District [Com. Personal]	0.0000	1.0000	1.0000						1.2500	•	•••••															
0.0000 1.0000 1.0000 1.200 1.2000 1.2000 1.2000 1.2000 1.2000 3.311 0.0000 2.911 2.9917 0.0000 4.2495 5.0010 4.7040 5.9341 01000 10000 10000 1.200 1.200 0.0000 3.314 4.386 3.3121 0.0000 2.9917 7.069 5.000 2.7704 9.941 01000 1.0000 1.200 1.200 0.0000 0.0000 0.0000 3.3141 4.386 3.3121 0.0000 2.9917 7.069 5.000 2.7704 9.941 01000 1.0000 1.2500 1.2500 0.0000 0.0000 3.3141 4.386 3.311 0.0000 4.2494 4.2495 6.0000 2.7704 9.941 010000 1.0000 1.2500 1.2500 0.0000 0.0000 0.311 4.3496 5.0010 17.704 9.941 010000 1.0000 1.2001 1.2501 0.0000 0.0000 2.9311 <td>Mayville School District [Ind. Personal]</td> <td>0.0000</td> <td>1.0000</td> <td>1.0000</td> <td></td> <td></td> <td></td> <td></td> <td></td> <td>1.2500</td> <td>•</td> <td></td> <td></td> <td></td> <td></td> <td></td> <td></td> <td></td> <td></td> <td>8</td> <td>0.0</td> <td></td> <td></td> <td></td> <td></td> <td></td> <td></td>	Mayville School District [Ind. Personal]	0.0000	1.0000	1.0000						1.2500	•									8	0.0						
0000 10000 10000 10000 10000 10000 12500 <th1< td=""><td>Millington School District [Non-PRE]</td><td>0.0000</td><td>1.0000</td><td>1.0000</td><td></td><td></td><td>2</td><td></td><td></td><td>1.2500</td><td>.0</td><td>-</td><td></td><td></td><td></td><td></td><td></td><td>1</td><td></td><td>17</td><td>0.0</td><td></td><td></td><td></td><td>Ŧ</td><td></td><td></td></th1<>	Millington School District [Non-PRE]	0.0000	1.0000	1.0000			2			1.2500	.0	-						1		17	0.0				Ŧ		
all 0.000 1.000 1.000 1.000 2.340 3.341 4.386 3.341 4.386 3.341 4.386 3.341 4.386 3.341 4.386 3.341 4.386 3.341 2.360 2.704 2.000 2.704 2.001 2.704 3.941 0.000 1.000 1.000 1.000 2.500 0.000 3.341 4.386 8.311 0.000 4.249 6.000 1.7764 3.941 0.0000 1.000 1.000 1.000 1.000 2.740 0.000 4.249 6.000 1.7764 3.941 0.0000 1.000 1.000 1.000 2.341 4.386 3.311 0.000 2.341 4.386 4.249 6.000 1.7764 3.941 0.0000 1.000 1.000 1.000 1.260 0.000 0.000 3.311 0.000 2.341 4.386 3.311 0.000 2.341 4.386 3.341 4.386 3.311 0.0000 2.341	Millington School District [PRE]	0.0000	1.0000	1.0000						1.2500	0																
all 0000 10000 10000 10000 10000 12500 12500 12500 0000 00	Millington School District [Com. Personal]	0.0000	1.0000	1.0000						1.2500	ö																
0.0000 1.0000 1.0000 0.0000 1.5500 0.0000 33141 4.3860 33121 0.0000 2.04312 2.04312 7.0490 4.2499 6.0000 14.5442 9.9441 0.0000 1.0000 1.0000 1.2500 0.0000 0.0000 33141 4.3860 33121 0.0000 4.2499 6.0000 14.5542 9.9441 0.0000 1.0000 1.0000 1.2500 0.0000 0.0000 33111 0.0000 3.000 4.2499 6.0000 2.8542 9.9441 0.0000 1.0000 1.0000 1.2500 0.0000 0.0000 3.3111 0.0000 3.000 4.2499 6.0000 2.8543 9.9441 0.0000 1.0000 1.2500 0.0000 0.0000 3.3111 0.0000 3.000 4.2499 6.0000 2.8543 9.9441 0.0000 1.0000 1.0000 1.2500 0.0000 0.0000 3.000 3.014 4.3890 3.3111 0.0000 2.8312	Millington School District [Ind. Personal]	0.000	1.0000	1.0000						1.2500	0									17	0.0						
00000 10000 10000 12500 12500 00000 3341 4.386 3.311 0000 3000 4.349 4.349 5.311 0000 3000 4.349 5.311 5.312 5.311 5.312 5.311 5.312 5.311 5.31	Vassar School District [Non-PRE]	0.0000	1.0000	1.0000			2		.	1.2500	.0						.			12	0.0	··•	ļ		-		
0.0000 1.0000 0.0000 1.2500 0.0000 0.0000 8.8312 8.8312 1.05008 4.2409 6.0000 29.5421 9.9141 0.0000 1.0000 1.2500 0.0000 0.0000 3.8121 8.8312 8.8312 1.05008 4.2409 4.2409 5.000 29.5421 9.9141 0.0000 1.0000 1.2500 0.0000 0.0000 3.0003 3.0003 3.0003 3.0003 3.0003 3.0003 1.78030 3.9141	Vassar School District [PRE]	0.0000	1.0000	1.0000						1.2500	0																
0.0000 1.0000 1.0000 1.2500 1.2500 0.0000 0.0000 0.0000 33141 4.3890 3.3141 0.0000 3.000 3.000 4.2409 0.0000 1.78030 3.39141	Vassar School District [Com. Personal]	0.0000	1.0000	1.0000						1.2500	0																•••••
	Vassar School District [Ind. Personal]	0.0000	1.0000	1.0000						1.2500	0							•••••		00	0.0						

Tuscola County Millage Rates

Government Unit School District & Taxable Status	Gov't Unit G (summer) (Gov't Unit (winter) G	Total Village Gov't Unit (summer)	ge Village ner) (winter)	Total Village	Library (summer)	Library (winter)	Total Library	Authority Name	Authority (summer)	Authority (winter)	Total Authority	County (summer)	County (winter)	Total County	School (summer)	School (winter) 5	Total School	I.S.D. Name (s	I.S.D. (summer)	1.S.D. 1 (winter) 1	Total I.S.D. S	SET Le	Total Total Annual Summer Levy Levy	ner Winter y Levy
Watertown Township Mayville School District [Non-PRE]	0.0000	1.0660	1.0660			0.0000	0.0000	0.0000		0.0000	0.0000	0.0000	3.9141	4.3980	8.3121	0.0000	20.6888 2	0.6888			4.2409 4	4.2409 6.0	6.0000 40.	40.3078 9.9141	
Mayville School District [PRE] Mawville School District [Com Personal]		1.0660 1.0660	1.0660 1.0660			0.0000	0.0000	0.0000		0.0000	0.0000	0.0000	3.9141	4.3980	8.3121 8.3121	0.0000		4.0000 T	Tuscola	00000					
Mayville School District [Ind. Personal]	0.0000	1.0660	1.0660			0.0000	0.0000	0.0000		0.0000	0.0000	0.0000	3.9141	4.3980	8.3121	0.0000	4.0000	1.0000			4.2409 4	4.2409 0.0	0.0000 17.	17.6190 3.9141	41 13.7049
Millington School District [Non-PRE]	0.0000	1.0660	1.0660			0.0000	0.0000	0.0000		0,0000	0.0000	0.0000	3.9141	4.3980	8.3121	0.0000	20.9017 2	20.9017					+	207 9.9141	41 30,6066
Millington School District [PRE]	0.000	1.0660	1.0660			0.0000	0.0000	0.0000		0.0000	0.0000	0.0000	3.9141	4.3980	8.3121	0.0000			Tuecola		4.2409 4		6.0000 22.		
Millington School District [Com. Personal]	0.0000	1.0660	1.0660			0.0000	0.0000	0.0000		0.0000	0.0000	0.0000	3.9141	4.3980	8.3121	0.0000	8.9017	8.9017		000000		4.2409 6.0		28.5207 9.9141	41 18.6066
ואווווווקנטון אמרטטן טואנוגנן וווען. דפואטומן	0,000	0000/T	00001T			0,000	0.0000	00000		nonnin	0,000	0.000	T+T6.C	0066.4	1710.0	0.000		/TOG-7							
Wells Township							 		 														-		
Caro School District [Non-PRE]		3.1560	3.1560			0.0000	1.4882	1.4882		0.0000	0.0000	0.0000	3.9141	4.3980	8.3121	0.0000	23.6428 2	23.6428			4.2409 4	4.2409 6.0	6.0000 46.	46.8400 9.9141	
Caro School District [PRE]			3.1560			0.0000	1.4882	1.4882		0.0000	0.0000	0.0000	3.9141	4.3980	8.3121				Tuscola						
Caro School District (com. Personal) Caro School District (Ind. Parconal)	0.000.0	3.1560	3.1560			0.0000	1.4882	1.4882		0.0000	0.000	0.000	3.9141	4.3980	8.3121	0.0000	11.6428 1 5.6500 5	11.6428 5.6500		0,000	4 2409 4 4 2409 4	4.2409 b.(4.2409 D.(0.0000 34.	34.8400 9.9141 22.8472 3.9141	41 24.929
			2011-0			2000	7006-17	7001-1		0000	2000	2000-0	TETCO	Doccit.	1710.0			2000-0							
Cass City School District [Non-PRE]		3.1560	3.1560			0.0000	0.0000	0.0000		0.0000	0.0000	0.0000	3.9141	4,3980	8.3121	0.0000		20.8813		0.0000	4.2409 4		6.0000 42.	42.5903 9.9141	·
Cass City School District [PRE]		3.1560	3.1560			0.0000	0.0000	0.0000		0.0000	0.0000	0.0000	3.9141	4,3980	8.3121	0.0000			Tuscola						
Cass City School District [Com. Personal]		3.1560	3.1560			0.0000	0.0000	0.0000		0.0000	0.0000	0.0000	3.9141	4.3980	8.3121	0.0000								30.5903 9.9141	
Cass City School District [Ind. Personal]	0.0000	3.1560	3.1560			0.0000	0.0000	0.0000		0.0000	0.0000	0.0000	3.9141	4.3980	8.3121	0.0000	3.0000	3.0000			4.2409 4	4.2409 0.0	0.0000 18.	090 3.9141	41 14.7949
Kingston School District [Non-PRE]	1	3.1560	3.1560		ļ	0.0000	0.0000	0.0000		0.0000	0.0000	0.0000	3.9141	4.3980	8.3121	0.0000	i	23.0000					÷		41 34.7949
Kingston School District [PRE]	0.0000	3.1560	3.1560			0.0000	0.0000	0.0000		0.0000	0.0000	0.0000	3.9141	4.3980	8.3121							4.2409 6.0		090 9.9141	
Kingston School District [Com. Personal]		3.1560	3.1560			0.0000	0.0000	0.0000		0.0000	0.0000	0.0000	3.9141	4,3980	8.3121				I USCOIA	0.0000				32.7090 9.9141	
Kingston School District [Ind. Personal]	0.0000	3.1560	3.1560			0.0000	0.0000	0.0000		0.0000	0.0000	0.0000	3.9141	4,3980	8.3121			5.0000				4.2409 0.0		090 3.9141	41 16.7949
Wisner Township																			 						
Akron-Fairgrove School District [Non-PRE]	0.0000	5.0197	5.0197			0.0000	0.7916	0.7916		0.0000	0.0000	0.0000	3.9141	4,3980	8.3121	0.0000		20.6500							
Akron-Fairgrove School District [PRE]		5.0197	5.0197			0.0000	0.7916	0.7916		0.0000	0.0000	0.0000	3.9141	4.3980	8.3121	0.0000	2.6500		Tuecola	0.0000	4.2409 4	4.2409 6.0	6.0000 27.0		
Akron-Fairgrove School District [Com. Personal]		5.0197	5.0197			0.0000	0.7916	0.7916		0.0000	0.0000	0.0000	3.9141	4,3980	8.3121	0.0000	•••••								
Akron-Fairgrove School District [Ind. Personal]	0.0000	5.0197	5.0197			0.0000	0.7916	0.7916		0.0000	0.0000	0.0000	3.9141	4.3980	8.3121	0.0000	2.6500	2.6500			4.2409 4	4.2409 0.0	0.0000 21.	143 3.9141	41 17.1002
Unionville-Sebewaing School District [Non-PRE]	0.0000	5.0197	5.0197		ļ	0.0000	0.0000	0.0000		0.0000	0.0000	0.0000	3.9141	4.3980	8.3121	0.0000	23.7200 2	23.7200				4.2409 6.0	÷	927 9.9141	
Unionville-Sebewaing School District [PRE]		5.0197	5.0197			0.0000	0.0000	0.0000		0.0000	0.0000	0.0000	3.9141	4,3980	8.3121				Tuscola						•••••
Unionville-Sebewaing School District [Com. Personal] Unionville-Sebewaing School District [Ind. Personal]	0.0000	5.0197	5.0197			0.0000	0.0000	0,0000		0.0000	0.0000	0.0000	3.9141 3.9141	4,3980 4,3980	8.3121 8.3121	0.0000	5.7200	11.7200 5.7200		000000	4.2409 4 4.2409 4	4.2409 6.0 4.2409 0.0	6.0000 35. 0.0000 23.	35.2927 9.9141 23.2927 3.9141	41 25.3786 41 19.3786
1												ľ													
ury or Caro Caro School District [Non-PRE]	16.1643	0.0000	16.1643			0.0000	1.4882	1.4882	Caro		1.9904	1.9904	3.9141	4.3980	8.3121			3.6428						61.8387 26.0784	84 35.7603
Caro School District [PRE]			16.1643			0.0000	1.4882	1.4882	Transit	0.0000	1.9904	1.9904	3.9141	4.3980	8.3121	0.0000	5.6500	5.6500	Treede	0.0000	4.2409 4	4.2409 6.0	6.0000 43.		
Caro School District [Com. Personal]		0.0000	16.1643			0.0000	1.4882	1.4882	Authority		1.9904	1.9904	3.9141	4,3980	8.3121					•••••				49.8387 26.0784	
Caro School District [Ind. Personal]	16.1643		16.1643			0.0000	1.4882	1.4882		0.0000	1.9904	1.9904	3.9141	4.3980	8.3121			5.6500				4.2409 0.0	0.0000 37.		84 17.7675
City of Vassar																							-		
Vassar School District [Non-PRE]			17.0000			1.2500	0.0000	1.2500		0.0000	0.0000	0.0000	3.9141	4.3980	8.3121			20.8312			4.2409 4			342 28.1	
Vassar School District [PRE]	17.0000	0.0000	17.0000			1.2500	0.0000	1.2500		0.0000	0.0000	0.0000	3.9141	4,3980	8.3121	0.0000	3.0000	3.0000 T	Tuscola	0.0000		4.2409 6.0	6.0000 39.	39.8030 28.1641	11.6389
Vassar School District [Com. Personal]		•••	1/.000			1.25UU	0.000	1.2500		0.000	0.000	0.000	3.9141	4.5980	8.5121					•••	••••			247 2 28.1	

Page 35 of 82

Government Unit School District & Taxable Status	Gov't Unit (summer)	Gov't Unit (winter)	Total Gov't Unit	Village (summer)	Village (winter)	Total Village	Library (summer)	Library (winter)	Total Library	Authority Name	Authority (summer)	Authority (winter)	Total Authority	County (summer)	County (winter)	Total County	School (summer) (School ((winter) S	Total School	I.S.D. Name (I.S.D. (summer) (I.S.D.	Total I.S.D.	SET L	Annual Sur Levy L	I otal I otal Summer Winter Levy Levy
Atron Village (Atron Two) Atron Faigrove School District [Non-PRE] Atron Faigrove School District [Ret] Atron Faigrove School District [Gom. Personal] Atron-Faigrove School District [Ind. Personal]	00000 00000 00000 00000	5.2224 5.2224 5.2224 5.2224	5.2224 5.2224 5.2224 5.2224	13.8912 13.8912 13.8912 13.8912 13.8912	000000	13.8912 13.8912 13.8912 13.8912	0.0000 0.0000 0.0000	0.7916 0.7916 0.7916 0.7916	0.7916 0.7916 0.7916 0.7916		0.000.0 0.000.0 0.0000.0	0.0000 0.0000 0.0000 0.0000	0.0000 0.0000 0.0000 0.0000	3.9141 3.9141 3.9141 3.9141	4.3980 4.3980 4.3980 4.3980	8.3121 8.3121 8.3121 8.3121 8.3121	0.0000 00000000000000000000000000000000	20.6500 20 2.6500 2 8.6500 8 2.6500 2	20.6500 2.6500 8.6500 2.6500	Tu scola	0.0000 0.0000 0.0000 0.0000	4.2409 4 4.2409 4 4.2409 4 4.2409 4	4.2409 6.0 4.2409 6.0 4.2409 6.0 4.2409 0.0	6.0000 59 6.0000 41 6.0000 47 0.0000 35	59.1082 23. 41.1082 23. 47.1082 23. 35.1082 17.	23.8053 35.3029 23.8053 17.3029 23.8053 23.3029 17.8053 17.3029
Akron Village (Faligrove Twp.) Akron Village (Faligrove Twp.) Akron-Faligrove School District [PRE] Akron-Faligrove School District [Com. Personal] Akron-Faligrove School District [Ind. Personal]	00000 00000 00000 00000 00000	5.1263 5.1263 5.1263 5.1263	5.1263 5.1263 5.1263 5.1263	13.8912 13.8912 13.8912 13.8912 13.8912	00000.0 00000.0 00000.0	13.8912 13.8912 13.8912 13.8912 13.8912	0.0000 0.0000 0.0000 0.0000	0.7916 0.7916 0.7916 0.7916	0.7916 0.7916 0.7916 0.7916		0.0000.0000.00000.000000000000000000000	0.0000 0.0000 0.0000	0.0000 0.0000 0.0000 0.0000	3.9141 3.9141 3.9141 3.9141	4.3980 4.3980 4.3980 4.3980	8.3121 8.3121 8.3121 8.3121 8.3121	00000.0	20.6500 20 2.6500 2 8.6500 8 2.6500 2 2.6500 2	20.6500 2.6500 8.6500 2.6500 2.6500	Tuscola	0.0000 0.0000 0.0000 0.0000	4.2409 4 4.2409 4 4.2409 4 4.2409 4	4.2409 6.0 4.2409 6.0 4.2409 6.0 4.2409 6.0	6.0000 59 6.0000 41 6.0000 47 0.0000 35	59.0121 23. 41.0121 23. 47.0121 23. 35.0121 17.	23.8053 35.2068 23.8053 17.2068 23.8053 23.2068 17.8053 17.2068
Cars Cby Village (Ekkand Twp.) Cars Chy-Shool District (Non-PRE] Cars Chy-Shool District (PRE] Cars Chy-School District (Com. Personal) Cars Chy-School District (Ind. Personal)	00000 00000 00000 00000	3.6374 3.6374 3.6374 3.6374 3.6374	3.6374 3.6374 3.6374 3.6374	18.0051 18.0051 18.0051 18.0051 18.0051	0000'0 0000'0 0000'0	18.0051 18.0051 18.0051 18.0051	0.0000 0.0000 0.0000 0.0000	1.0936 1.0936 1.0936 1.0936	1.0936 1.0936 1.0936 1.0936		0.000.0 0.0000.0 0.0000.0	0.0000 0.0000 0.0000 0.0000	0.0000 0.0000 0.0000 0.0000	3.9141 3.9141 3.9141 3.9141	4,3980 4,3980 4,3980 4,3980	8.3121 8.3121 8.3121 8.3121 8.3121	0000.0 00000.0 00000.0	20.8813 20 3.0000 3 8.8813 8 3.0000 3	20.8813 3.0000 8.8813 3.0000	Tu scola	0.0000 0.0000 0.00000	4.2409 4 4.2409 4 4.2409 4 4.2409 4	4.2409 6.0 4.2409 6.0 4.2409 6.0 4.2409 0.0	6.0000 62 6.0000 62 6.0000 50 0.0000 38	62.1704 27. 44.2891 27. 50.1704 27. 38.2891 21.	27.9192 34.2512 27.9192 16.3699 27.9192 16.3699 27.9192 22.2512 21.9192 16.3699
Ealgrove Vitage (Fairgrove Ywg.) Anon-Pairgrove School District (Non-PRE) Akton-Fairgrove School District (PRE) Akton-Fairgrove School District (Com. Personal) Akton-Fairgrove School District (Ind. Personal)	00000 00000 00000 00000	5.1263 5.1263 5.1263 5.1263	5.1263 5.1263 5.1263 5.1263	14.5126 14.5126 14.5126 14.5126 14.5126	0000.0 0000.0 0000.0	14.5126 14.5126 14.5126 14.5126	0.0000 0.0000 0.0000 0.0000	0.7916 0.7916 0.7916 0.7916	0.7916 0.7916 0.7916 0.7916 0.7916		0.0000.0 0.0000.0 0.0000.0	0.0000 0.0000 0.0000 0.0000	0.0000 0.0000 0.0000 0.0000	3.9141 3.9141 3.9141 3.9141	4.3980 4.3980 4.3980 4.3980	8.3121 8.3121 8.3121 8.3121 8.3121	0.0000 0.00000 0.0000000	20.6500 20 2.6500 2 8.6500 8 2.6500 2	20.6500 2.6500 8.6500 2.6500	Tu scola	0.0000 0.0000 0.0000 0.0000	4.2409 4 4.2409 4 4.2409 4 4.2409 4	4.2409 6.0 4.2409 6.0 4.2409 6.0 4.2409 0.0	6.0000 59 6.0000 41 6.0000 47 0.0000 35	59.6335 24. 41.6335 24. 47.6335 24. 35.6335 18.	24.4267 35.2068 24.4267 17.2068 24.4267 23.2068 18.4267 17.2068
Gagettown Village (Einwood Twp.) Corentale Gagetown School District (Nor-PfE) Owendale Gagetown School District (PfE) Owendale Gagetown School District (non. Personal) Owendale Gagetown School District (nd. Personal)	0.000 0.0000 0.0000 0.0000 0.0000	7.0705 7.0705 7.0705 7.0705	7.0705 7.0705 7.0705 7.0705	21.7164 21.7164 21.7164 21.7164	0000.0 0000.0 0000.0	21.7164 21.7164 21.7164 21.7164	0.0000 0.00000 0.00000	1.0936 1.0936 1.0936 1.0936	1.0936 1.0936 1.0936 1.0936		0.000.0 0.000.0 0.0000.0	0.0000 0.0000 0.0000 0.0000	0.0000 0.0000 0.0000 0.0000	3.9141 3.9141 3.9141 3.9141	4.3980 4.3980 4.3980 4.3980	8.3121 8.3121 8.3121 8.3121 8.3121	0.0000 0.00000 0.000000	20.0500 2(2.0500 2 8.0500 8 2.0500 2	20.0500 2.0500 8.0500 2.0500	Huron	0.0000 0.0000 0.0000 0.0000	4.8886 4 4.8886 4 4.8886 4 4.8886 4	4.8886 6.0 4.8886 6.0 4.8886 6.0 4.8886 6.0	6.0000 69 6.0000 51 6.0000 57 0.0000 45	69.1312 31. 51.1312 31. 57.1312 31. 45.1312 25.	31.6305 37.5007 31.6305 19.5007 31.6305 25.5007 25.6305 19.5007
Kingston Village (Kingston Twp.) Kingston Sobol District (Non-PRE] Kingston Sobol District (PRE] Kingston Sobol District (com. Personal) Kingston School District (ind. Personal)	0.0000	3.2867 3.2867 3.2867 3.2867 3.2867	3.2867 3.2867 3.2867 3.2867	12.3584 12.3584 12.3584 12.3584	0000.0	12.3584 12.3584 12.3584 12.3584	0.0000	00000.0	0.0000 0.00000 0.00000		0.000.0 0.0000.0 0.0000.0	0.0000 0.0000 0.0000	0.0000 0.0000 0.0000 0.0000	3.9141 3.9141 3.9141 3.9141	4.3980 4.3980 4.3980 4.3980	8.3121 8.3121 8.3121 8.3121 8.3121	0.0000 00000000000000000000000000000000	23.0000 2: 5.0000 5 11.0000 1: 5.0000 5	23.0000 5.0000 11.0000 5.0000	Tuscola	0.0000 0.0000 0.0000 0.0000	4.2409 4 4.2409 4 4.2409 4 4.2409 4 4.2409 4	4.2409 6.0 4.2409 6.0 4.2409 6.0 4.2409 6.0	6.0000 57 6.0000 39 6.0000 45 0.0000 33	57.1981 22. 39.1981 22. 45.1981 22. 33.1981 16	22.2725 34.9256 22.2725 16.9256 22.2725 22.9256 16.2725 16.9256
Kingston Village (Koyfkon Twp.) Kingston Sobol District (Non-PRE] Kingston Sobol District (PRE] Kingston Sobol District (com. Personal) Kingston School District (ind. Personal)	0.0000	4.9786 4.9786 4.9786 4.9786	4.9786 4.9786 4.9786 4.9786	12.3584 12.3584 12.3584 12.3584	0000.0	12.3584 12.3584 12.3584 12.3584	0.0000	00000.0	0.0000 0.00000 0.00000		0.000.0 0.0000.0 0.0000.0	0.0000 0.0000 0.0000	0.0000 0.0000 0.0000 0.0000	3.9141 3.9141 3.9141 3.9141	4.3980 4.3980 4.3980 4.3980	8.3121 8.3121 8.3121 8.3121 8.3121	0.0000 00000000000000000000000000000000	23.0000 21 5.0000 5 11.0000 11 5.0000 5	23.0000 5.0000 11.0000 5.0000	Tuscola	0.0000 0.0000 0.0000 0.0000	4.2409 4 4.2409 4 4.2409 4 4.2409 4 4.2409 4	4.2409 6.0 4.2409 6.0 4.2409 6.0 4.2409 6.0	6.0000 58 6.0000 40 6.0000 46 0.0000 34	58.8900 22. 40.8900 22. 46.8900 22. 34.8900 16	22.2725 36.6175 22.2725 18.6175 22.2725 24.6175 16.2725 18.6175
Mayville Village (Fremont Twp.) Mayville School District (Non-PRE) Mayville School District (PRE) Mayville School District (Com. Personal) Mayville School District (Ind. Personal)	0000.0	1.3135 1.3135 1.3135 1.3135 1.3135	1.3135 1.3135 1.3135 1.3135	14.1986 14.1986 14.1986 14.1986	0000.0	14.1986 14.1986 14.1986 14.1986	0.0000 0.0000 0.0000 0.0000	0.7500 0.7500 0.7500 0.7500	0.7500 0.7500 0.7500 0.7500		0.000.0	0.0000 0.0000 0.0000 0.0000	0.0000 0.0000 0.0000 0.0000	3.9141 3.9141 3.9141 3.9141	4.3980 4.3980 4.3980 4.3980	8.3121 8.3121 8.3121 8.3121 8.3121	0.0000 00000000000000000000000000000000	20.6888 2(4.0000 4 8.6888 8 4.0000 4	20.6888 4.0000 8.6888 4.0000	Tuscola	0.0000 0.0000 0.0000 0.0000	4.2409 4 4.2409 4 4.2409 4 4.2409 4	4.2409 6.0 4.2409 6.0 4.2409 6.0 4.2409 6.0	6.0000 55 6.0000 38 6.0000 43 0.0000 32	55.5039 24 38.8151 24 43.5039 24 32.8151 18	24.1127 31.3912 24.1127 14.7024 24.1127 19.3912 18.1127 19.3912 18.1127 14.7024

```
Page 36 of 82
```

Month Openant Month <	Government Unit school Diserte B Tavohlo Sterrie	Gov't Unit G	Gov't Unit	Total	Village	Village	Total	Library 1	Library (winter)	Total Au	Authority Aut	Authority Auth	Authority To	Total County		County Total	tal School	ool School	ol Total	I.S.D.	I.S.D.	I.S.D.	Total	CET	Annual Annual	Summer	Vinter Vinter
H 0.000 1113 2.113 13336 0.000 13336 0.000 3.941 4.390 3.911 4.390 3.911 1.000 2.031 2.0917 0.0000 2.031 2.0917 0.0000 2.031 2.0917 0.0000 2.031 2.0917 0.0000 2.031 2.0917 0.0000 2.031 2.0917 0.0000 2.031 2.0917 0.0000 2.031 2.0917 0.0000 2.031 2.0917 0.0000 2.0017 0.0000 2.0017 0.0010 0.0000 2.0017 2.0917 0.0000 2.0017 0.0010 0.0000 2.0017 0.0011 0.0000 2.0017 0.0011 0.0000 2.0017 0.0011 0.0000		Ϊ			. Į	1.77	Ť	4		-	1		ł			÷	-	ł	4			1	. .		1	Lana	64.77
RI 0.0000 2.1133 113336 0.0000 13336 0.0000 13336 0.0000 23331 0.0000 23331 0.0000 23331 0.0000 23331 0.0000 23331 0.0000 23331 0.0000 23331 0.0000 23331 0.0000 23331 0.0000 23331 0.0000 23331 0.0000 23331 0.0000 23331 0.0000 23331 0.0000 23331 23011 1.03010 0.0000 renowill 0.0000 34518 3.4518 10.5000 0.0000 0.9965 0.0000 0.0000 2.9311 0.0000 2.9311 0.0000 2.9311 0.0000 0.0000 renowill 0.0000 3.4518 1.05000 0.0000 0.9965 0.9965 0.0000 3.914 4.3960 8.3111 0.0000 2.9017 1.4068 0.0000 renowill 0.0000 3.9414 4.3960 8.3111 0.0000 2.9012 0.0000 0.0000 0.0000 0.0000																											
Perconal 0.000 2.113 113335 0.0000 10000 13331 1.0000 13311 0.0000 100000 100000 100000	Millington School District [Non-PRE]	0:0000	2.1133	2.1133	13.9396		13.9396	0.0000	0.9498	0.9498	0				ч 						0.0000	4.2409	4.2409	6.0000	56.4574		32.6037
Personal 0.000 2.113 2.000 3.941 4.396 8.311 0.000 2.901 2.001 0.000 0.000 3.4518 3.4518 10.5000 0.0000 0.9965 0.9965 0.9965 0.9965 0.9965 0.9965 0.9965 0.9965 0.000 3.914 4.3960 8.311 0.000 1.8000 0.000 out 0.0000 3.9455 0.0000 0.9965 0.9965 0.9965 0.9965 0.9965 0.9965 0.9965 0.9965 0.9966 0.9966 0.9966 0.9966 0.9966 0.9966 0.9966 0.9966 0.9966 0.9966 0.9966 0.9966	Millington School District [PRE]	0.0000	2.1133	2.1133	13.9396		13.9396		0.9498	0.9498	0.									Tuesda	0.0000	4.2409	4.2409	6.0000	38.4574	23.8537 1	14.6037
resoluti 0 000 2.113 2.113 13.356 0000 13.395 0000 0.948 0.948 0.000 0.000 0.000 3.911 4.390 8.311 0.000 2.901 2.901 2.901 0.000 0.000 0.000 0.000 0.000 3.911 4.398 8.311 0.000 2.1800 2.1800 2.1800 0.000 0.000 0.000 0.000 0.000 0.000 3.911 4.398 8.311 0.000 2.800 3.900 0.000 0.000 0.000 0.000 0.000 0.000 0.000 2.900 0.000	Millington School District [Com. Personal]			2.1133	13.9396		13.9396		0.9498	0.9498	0.1									I USCOID	0.0000	4.2409	4.2409	6.0000	44.4574	23.8537 2	20.6037
00000 34518 34518 105000 00000 105000 105000 105000 105000 105000 105000 105000 105000 105000 105000 105000 <t< td=""><td>Millington School District [Ind. Personal]</td><td>0.0000</td><td>2.1133</td><td>2.1133</td><td>13.9396</td><td></td><td></td><td></td><td>0.9498</td><td>0.9498</td><td>ö</td><td></td><td></td><td></td><td></td><td></td><td></td><td></td><td></td><td></td><td>0.0000</td><td>4.2409</td><td>4.2409</td><td>0.0000</td><td>32.4574</td><td>17.8537</td><td>14.6037</td></t<>	Millington School District [Ind. Personal]	0.0000	2.1133	2.1133	13.9396				0.9498	0.9498	ö										0.0000	4.2409	4.2409	0.0000	32.4574	17.8537	14.6037
0.0000 3.4518 3.4518 10.5000 0.0000 10.9610 0.0000 3.9914 4.3960 8.311 0.0000 3.8000 12.8000 </td <td>Reese Village (Denmark Twp.)</td> <td></td>	Reese Village (Denmark Twp.)																										
Mile 0,000 34518 3.4518 10.5000 0,0000 0,0000 34914 4390 81211 0,0000 3800 10400 0,0000 10400 10400 0,0000 3800 3800 10400 0,0000 10400	Reese School District [Non-PRE]	0.0000	3.4518		10.5000		10.5000	0.0000	0.9965	0.9965	0.										0.0000	4.2409	4.2409	6.0000	55.3013	20.4141 3	34,8872
onl 0.000 3.4518 3.4518 10.5000 0.0000 0.0000 0.9800 0.0000 3.9914 4.3960 8.311 0.0000 9.8000 10000 0.0000 10000 3.4518 10.5000 0.0000 0.9800 0.0000 0.0000 3.9141 4.3960 8.311 0.0000 9.8000 100000 10000 10000 <th< td=""><td>Reese School District [PRE]</td><td>0.0000</td><td>3.4518</td><td>3.4518</td><td>10.5000</td><td></td><td>10.5000</td><td>0.0000</td><td>0.9965</td><td>0.9965</td><td>0.</td><td></td><td></td><td></td><td></td><td></td><td></td><td></td><td></td><td>1</td><td>0.0000</td><td>4.2409</td><td>4.2409</td><td>6.0000</td><td>37.3013</td><td>20.4141 1</td><td>16.8872</td></th<>	Reese School District [PRE]	0.0000	3.4518	3.4518	10.5000		10.5000	0.0000	0.9965	0.9965	0.									1	0.0000	4.2409	4.2409	6.0000	37.3013	20.4141 1	16.8872
mail 0.000 3.4518 3.4518 10.5000 0.0000 0.9965 0.9965 0.9965 0.9965 0.9965 0.9965 0.9000 3.9141 4.3950 8.3111 0.0000 3.8000 3.8000 0.0000 10.9000 10.9000 3.8000 10.0000 3.8000 3.8000 10.0000 3.8000 10.0000 3.8000 10.0000 3.8000 10.0000 3.8000 10.0000 3.8000 10.0000 3.8000 10.0000 3.8000 10.0000 11.200 10.0000 10.0000 11.200 10.0000 10.0000 10.0000 10.0000 11.200 10.0000 10.0000 10.0000 10.0000 10.0000 10.0000 10.0000 10.0000 10.0000 10.0000 10.0000 10.0000<	Reese School District [Com. Personal]	0.0000	3.4518	3.4518	10.5000		10.5000	0.0000	0.9965	0.9965	ö									I USCOID	0.0000	4.2409	4.2409	6.0000	43.3013	20.4141 2	22,8872
Hird (Men-PfE] 0.0000 6.3312 6.3312 12.5500 0.0000 12.5500 0.0000 0.0000 0.0000 0.0000 0.0000 3.5141 4.3960 8.3121 0.0000 2.37200 2.37200 0.0000 Hird (PfE] 0.0000 6.3312 6.3312 1.25500 0.0000 0.0000 0.0000 0.0000 0.0000 3.5141 4.3960 8.3121 0.0000 1.77200 1.77200 1.77200 0.0000 Hird (PfE) 0.0000 0.0000 0.0000 0.0000 0.0000 0.0000 0.0000 0.0000 0.0000 0.0000 0.0000 0.0000 0.0000 0.0000 1.77200 1.77200 1.77200 1.77200 0.0000 0.	Reese School District [Ind. Personal]	0.0000	3.4518	3.4518	10.5000			0.0000	0.9965	0.9965	0										0.0000	4.2409	4.2409	0.0000	31.3013	14.4141	16.8872
Intril/Ner-PfEl 0.0000 6.3912 6.3912 6.3912 6.3912 6.3912 6.3912 6.3912 6.3912 6.3912 6.3912 6.3912 6.3912 6.3912 6.3912 7.2560 0.0000 0.0000 0.0000 3.9141 4.3960 8.3121 0.0000 2.7200 2.7200 0.0000 0.0000 10.0000 3.9141 4.3960 8.3121 0.0000 2.7200 2.7200 0.0000 0.0000 10.0000 3.9141 4.3960 8.3121 0.0000 10.0000 10.0000 10.0000 10.0000 2.7200 7.700 10.0000 10.0000 10.0000 10.0000 10.0000 10.0000 10.0000 2.7200 7.700 10.0000 <td></td>																											
00000 53312 53312 123500 00000 123500 0000 00000 00000 00000 0000 3341 4398 8311 00000 57200 57200 0000 0000 0000 63312 00000 5720 5720 0000 0000 0000 63312 0000 5720 5720 5720 5720 5720 5720 572	Unionville Columbia Twp.) This insuits Cohematics Cohematics Extend District (New DDE)	00000	C106 2	C 201.2	12 0500		12 0500		00000	00000											0000	0000	0000	0000	C1 C1 A7	5 14 20 CC	20.7501
0000 63912 63912 125500 0000 125600 0000 0000 0000 0000 0000 0000 0000		00000	7160.0	77.60.0	0000077		0000077		0,000 0		5 0										0,000	1047.4	10,400	0,000	7410.10		100/00
0000 63912 63912 129500 0000 129500 0000 0000 0000 0000 0000 0000 3944 43980 83121 0000 17200 17200 0000 0000 0000 0000	Unionville-Sebewaing School District (PKE)		0.3912	0.5912	0056.21		0066.21	0,000	0.000		5 					••••				Tuscola	0,000	4.2409	4.2409	9.0000	43.0142	÷	105/.02
0.0000 6.3912 6.3912 12.9500 0.0000 12.5500 0.0000 0.0000 0.0000 0.0000 0.0000 0.0000 3.7200 5.7200 5.7200 5.7200 0.0000 0.0000 1	Unionville-Sebewaing School District [Com. Personal]	0.0000	6.3912	6.3912	12.9500		12.9500	0.0000	0.0000	0.0000	0				~				_		0.0000	4.2409	4.2409	6.0000	49.6142	22.8641 2	26.7501
	Unionville-Sebewaing School District [Ind. Personal]	0.0000	6.3912	6.3912	12.9500			0.0000	0.0000	0.0000	ö										0.0000	4.2409	4.2409	0.0000	37.6142	16.8641 2	20.7501

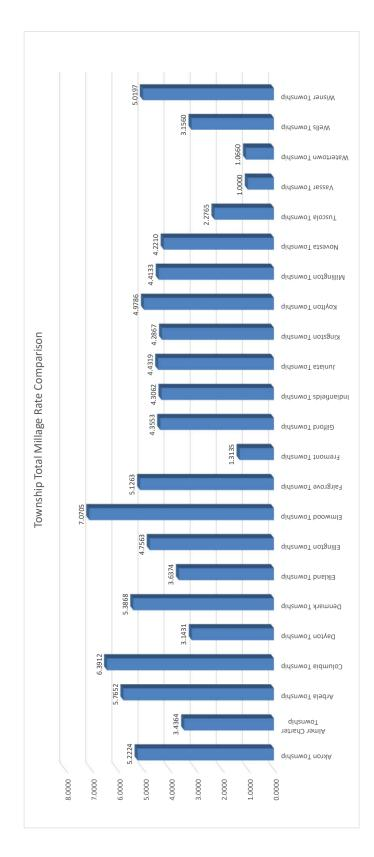
Government Unit School District & Taxable Status	School	15	SD.	Total G	Gov't Unit	Authority/Special Asse	essment Millage
Akron Township				All Property	\$143,411,598		
Akron-Fairgrove School District [Non-PRE]	\$16,076,443	Tuscola ISD	\$76,353,188			Fairgrove Library	\$76,353,188
Akron-Fairgrove School District [PRE]	\$60,276,745						
Akron-Fairgrove School District [Com. Personal]	\$17,100						
Akron-Fairgrove School District [Ind. Personal]	\$38,329,100						
	\$114,699,388						
Unionville-Sebewaing School District [Non-PRE]	\$18,674,312	Tuscola ISD	\$67,058,410				
Unionville-Sebewaing School District [PRE]	\$48,384,098						
Unionville-Sebewaing School District [Com. Personal]	\$341,100						
Unionville-Sebewaing School District [Ind. Personal]	\$13,032,600						
	\$80,432,110						
lmer Charter Township				All Property	\$68,414,462	Caro Transit Authority	\$68,414,462
Akron-Fairgrove School District [Non-PRE]	\$517,124	Tuscola ISD	\$9,464,762				
Akron-Fairgrove School District [PRE]	\$8,947,638					Fairgrove Library	\$9,464,762
Akron-Fairgrove School District [Com. Personal]	\$0						
Akron-Fairgrove School District [Ind. Personal]	\$0						
	\$9,464,762						
Caro School District [Non-PRE]	\$12,344,398	Tuscola ISD	\$57,701,561				
Caro School District [PRE]	\$45,357,163					Caro Library	\$57,701,561
Caro School District [Com. Personal]	\$575,700					,	
Caro School District [Ind. Personal]	\$0						
	\$58,277,261						
Cass City School District [Non-PRE]	\$29,683	Tuscola ISD	\$1,248,139		1		
Cass City School District [PRE]	\$1,218,456						
Cass City School District [Com. Personal]	\$0					1	
Cass City School District [Ind. Personal]	\$0					1	
· · · · · · · · · · · · · · · · · · ·	\$1,248,139						
bela Township		1		All Property	\$78,940,874	Millington Arbela Library	\$78,940,874
Frankenmuth School District [Non-PRE]	\$5,200	Tuscola ISD	\$340,362		,,	Police Millage	\$74,648,574
Frankenmuth School District [PRE]	\$335,162					· · · · · · · · · · · · · · · · · · ·	
Frankenmuth School District [Com. Personal]	\$0						
Frankenmuth School District [Ind. Personal]	\$0						
	\$340,362						
Millington School District [Non-PRE]	\$11,611,642	Tuscola ISD	\$78,309,564				
Millington School District [PRE]	\$66,697,922	russoid iob	φ10,000,004				
Millington School District [Com. Personal]	\$127,500						
Millington School District [Ind. Personal]	\$0						
	\$78,437,064						
Vassar School District [Non-PRE]	\$14,200	Tuscola ISD	\$290,948				
Vassar School District [PRE]	\$276,748	russoid iob	φ200,040				
Vassar School District [Com. Personal]	\$0						
Vassar School District [Ind. Personal]	\$0						
	\$290,948						
olumbia Township	\$200,010			All Property	\$168,957,879		
Owendale-Gagetown School District [Non-PRE]	\$261,013	Tuscola ISD	\$5,911,538	Varrioporty	\$100,001,010		
Owendale-Gagetown School District [PRE]	\$5,650,525	russolu lob	φ0,011,000				
Owendale-Gagetown School District [Com. Personal]	\$0						
Owendale-Gagetown School District [Com. Personal]	\$4,825,500						
Owendale-Gagetown School District [Ind. Fersonal]	\$10,737,038						
Akron-Fairgrove School District [Non-PRE]	\$240,900	Tuscola ISD	\$5,233,501			Fairgrove Library	\$5,233,501
Akron-Fairgrove School District [PRE]	\$4,992,601	ruscola IOD	ψ0,200,001			Taligiove Library	ψ0,200,001
	\$4,992,001						
Akron-Fairgrove School District [Com. Personal] Akron-Fairgrove School District [Ind. Personal]	\$3,599,500						
Akron-Pairgrove School District [ind. Personal]	\$8,833,001						
Caro School District [Non-PRE]		Tuscola ISD	\$2,753,158				
Caro School District [PRE]	\$37,400 \$2,715,758	ruscola ISD	ψ <u>2</u> ,133,130				
Caro School District [PRE]	\$2,715,758					1	
Caro School District [Com. Personal] Caro School District [Ind. Personal]	\$0 \$2,412,700						
caro sendor District [mu, r ersonal]	\$5,165,858					1	
Cass City School District [Non-PRE]	\$1,379,990	Tuscola ISD	\$30,462,476		+		
Cass City School District [Non-PRE]	\$1,379,990 \$29,082,486		φ30, 4 0∠,470			1	
Cass City School District [PRE] Cass City School District [Com. Personal]	\$29,082,486 \$0						
						1	
Cass City School District [Ind. Personal]	\$22,710,200 \$53,172,676						
Unionville-Sebewaing School District [Non-PRE]		Tuscola ISD	\$124,597,206				
	\$13,524,442	ruscola ISD	φ124,397,200				
Unionville-Sebewaing School District [PRE] Unionville-Sebewaing School District [Com. Personal]	\$111,072,764 \$29,300					1	
Unionville-Sebewaing School District [Ind. Personal]	\$68,885,000 \$193,511,506						
auton Townshin	φ193,311,300			All Property	¢60.093.663	Mayavilla Library	¢60.003.600
ayton Township	\$6 004 070	Tuport- ICD	¢00 E40 404	All Property	\$60,983,662	Mayville Library	\$60,983,662
Kingston School District [Non-PRE]	\$6,994,273	Tuscola ISD	\$20,513,191				
Kingston School District [PRE]	\$13,518,918					1	
Kingston School District [Com. Personal]	\$0						
Kingston School District [Ind. Personal]	\$0						
	\$20,513,191	T	6 40.470.171				
Mayville School District [Non-PRE]	\$11,368,652	Tuscola ISD	\$40,470,471				
Mayville School District [PRE]	\$29,101,819					1	
Mayville School District [Com. Personal]	\$56,400						
Mayville School District [Ind. Personal]	\$0						
	\$40,526,871				1	1	

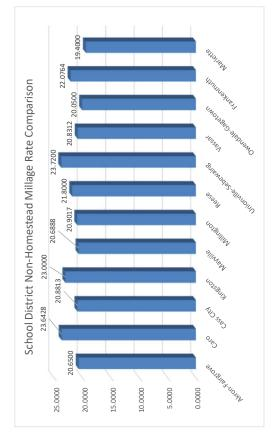
				All Property	\$114,762,524	Reese District Library	\$114,762,524
Frankenmuth School District [Non-PRE]	\$130,502	Tuscola ISD	\$875,607			VAAS	\$98,964,924
Frankenmuth School District [PRE]	\$745,105					Fire	\$67,985,191
Frankenmuth School District [Com. Personal]	\$0					Fire Equipment	\$67,985,191
Frankenmuth School District [Ind. Personal]	\$0						
	\$875,607						
Reese School District [Non-PRE]	\$23,964,079	Tuscola ISD	\$92,867,527				
Reese School District [PRE]	\$68,903,448						
Reese School District [Com. Personal]	\$521,000						
Reese School District [Ind. Personal]	\$24,800						
	\$93,413,327						
Vassar School District [Non-PRE]	\$2,627,846	Tuscola ISD	\$21,019,390				
Vassar School District [PRE]	\$18,391,544						
Vassar School District [Com. Personal]	\$0						
Vassar School District [Ind. Personal]	\$60.800						
	\$21,080,190						
Elkland Township				All Property**	\$96,039,371	Rawson Library**	\$96,039,371
Owendale-Gagetown School District [Non-PRE]	\$1,256,511	Huron ISD	\$4,563,466		+,,		
Owendale-Gagetown School District [PRE]	\$3,306,955						
Owendale-Gagetown School District [Com. Personal]	\$0						
Owendale-Gagetown School District [Ind. Personal]	\$0 \$0						
owendale dagetown benoor bistrict [ind. r ersonal]	\$4,563,466						
Cass City School District [Non-PRE]**	\$27,568,097	Tuscola ISD	\$91,475,905				
Cass City School District [PRE]**	\$27,568,097 \$63,907,808	TUSCOIR ISD	451,470,900				
Cass City School District [Com. Personal]	\$2,007,800						
Cass City School District [Ind. Personal]**	\$178,300						
Ellington Tourshin	\$93,662,005				¢44.007.047		
Ellington Township	C 470 00 1	Tur - 1 - 100	MOT 405 500	All Property	\$44,697,947	One District "	MOT 405 500
Caro School District [Non-PRE]	\$6,478,364	Tuscola ISD	\$37,195,589			Caro District Library	\$37,195,589
Caro School District [PRE]	\$30,717,225						
Caro School District [Com. Personal]	\$96,600						
Caro School District [Ind. Personal]	\$0						
	\$37,292,189						
Cass City School District [Non-PRE]	\$1,073,903	Tuscola ISD	\$7,502,358				
Cass City School District [PRE]	\$6,428,455						
Cass City School District [Com. Personal]	\$0						
Cass City School District [Ind. Personal]	\$0						
	\$7,502,358						
Elmwood Township				All Property	\$44,875,125	Rawson Library	\$44,875,125
Owendale-Gagetown School District [Non-PRE]	\$2,920,092	Huron ISD	\$17,938,877				
Owendale-Gagetown School District [PRE]	\$15,018,785						
Owendale-Gagetown School District [Com. Personal]	\$226,700						
Owendale-Gagetown School District [Ind. Personal]	\$0						
	\$18,165,577						
Cass City School District [Non-PRE]	\$2,481,168	Tuscola ISD	\$26,936,248				
Cass City School District [Non-PRE] Cass City School District [PRE]	\$2,481,168 \$24,455,080	Tuscola ISD	\$26,936,248				
Cass City School District [PRE]	\$24,455,080	Tuscola ISD	\$26,936,248				
Cass City School District [PRE] Cass City School District [Com. Personal]	\$24,455,080 \$0	Tuscola ISD	\$26,936,248				
Cass City School District [PRE]	\$24,455,080 \$0 \$0	Tuscola ISD	\$26,936,248				
Cass City School District [PRE] Cass City School District [Com. Personal] Cass City School District [Ind. Personal]	\$24,455,080 \$0	Tuscola ISD	\$26,936,248	All Property	\$152.029.448		
Cass City School District [PRE] Cass City School District [Com. Personal] Cass City School District [Ind. Personal] Fairgrove Township	\$24,455,080 \$0 \$0 \$26,936,248			All Property	\$152,029,448	Fairgrove Library	\$151 203 135
Cass City School District [PRE] Cass City School District [Com. Personal] Cass City School District [Ind. Personal] Fairgrove Township Akron-Fairgrove School District [Non-PRE]	\$24,455,080 \$0 \$26,936,248 \$27,072,859	Tuscola ISD Tuscola ISD	\$26,936,248 \$151,203,135	All Property	\$152,029,448	Fairgrove Library	\$151,203,135
Cass City School District [PRE] Cass City School District [Com. Personal] Cass City School District [Ind. Personal] Fairgrove Township Akron-Fairgrove School District [Non-PRE] Akron-Fairgrove School District [PRE]	\$24,455,080 \$0 \$26,936,248 \$27,072,859 \$124,130,276			All Property	\$152,029,448	Fairgrove Library	\$151,203,135
Cass City School District [PRE] Cass City School District [Com. Personal] Cass City School District [Ind. Personal] Fairgrove Township Akron-Fairgrove School District [Non-PRE] Akron-Fairgrove School District [PRE] Akron-Fairgrove School District [Com. Personal]	\$24,455,080 \$0 \$26,936,248 \$27,072,859 \$124,130,276 \$455,900			All Property	\$152,029,448	Fairgrove Library	\$151,203,135
Cass City School District [PRE] Cass City School District [Com. Personal] Cass City School District [Ind. Personal] Fairgrove Township Akron-Fairgrove School District [Non-PRE] Akron-Fairgrove School District [PRE]	\$24,455,080 \$0 \$26,936,248 \$27,072,859 \$124,130,276 \$455,900 \$72,895,500			All Property	\$152,029,448	Fairgrove Library	\$151,203,135
Cass City School District [PRE] Cass City School District [Com. Personal] Cass City School District [Ind. Personal] Fairgrove Township Akron-Fairgrove School District [Non-PRE] Akron-Fairgrove School District [PRE] Akron-Fairgrove School District [Com. Personal] Akron-Fairgrove School District [Ind. Personal]	\$24,455,080 \$0 \$26,936,248 \$27,072,859 \$124,130,276 \$455,900 \$72,895,500 \$224,554,535	Tuscola ISD	\$151,203,135	All Property	\$152,029,448	Fairgrove Library	\$151,203,135
Cass City School District [PRE] Cass City School District [Com. Personal] Cass City School District [Ind. Personal] Fairgrove Township Akron-Fairgrove School District [Non-PRE] Akron-Fairgrove School District [PRE] Akron-Fairgrove School District [Com. Personal] Akron-Fairgrove School District [Ind. Personal] Caro School District [Non-PRE]	\$24,455,080 \$0 \$26,936,248 \$27,072,859 \$124,130,276 \$455,900 \$72,895,500 \$224,554,535 \$24,446			All Property	\$152,029,448	Fairgrove Library	\$151,203,135
Cass City School District [PRE] Cass City School District [Com. Personal] Cass City School District [Ind. Personal] Fairgrove Township Akron-Fairgrove School District [Non-PRE] Akron-Fairgrove School District [PRE] Akron-Fairgrove School District [Com. Personal] Akron-Fairgrove School District [Ind. Personal] Caro School District [Non-PRE] Caro School District [PRE]	\$24,455,080 \$0 \$26,936,248 \$27,072,859 \$124,130,276 \$455,900 \$72,895,500 \$224,554,535 \$24,446 \$527,101	Tuscola ISD	\$151,203,135	All Property	\$152,029,448	Fairgrove Library	\$151,203,135
Cass City School District [PRE] Cass City School District [Com. Personal] Cass City School District [Ind. Personal] Fairgrove Township Akron-Fairgrove School District [Non-PRE] Akron-Fairgrove School District [PRE] Akron-Fairgrove School District [Com. Personal] Akron-Fairgrove School District [Ind. Personal] Caro School District [Non-PRE] Caro School District [PRE] Caro School District [Com. Personal]	\$24,455,080 \$0 \$26,936,248 \$27,072,859 \$124,130,276 \$455,900 \$72,895,500 \$224,554,535 \$24,446 \$527,101 \$0	Tuscola ISD	\$151,203,135	All Property	\$152,029,448	Fairgrove Library	\$151,203,135
Cass City School District [PRE] Cass City School District [Com. Personal] Cass City School District [Ind. Personal] Fairgrove Township Akron-Fairgrove School District [Non-PRE] Akron-Fairgrove School District [PRE] Akron-Fairgrove School District [Com. Personal] Akron-Fairgrove School District [Ind. Personal] Caro School District [Non-PRE] Caro School District [PRE]	\$24,455,080 \$0 \$26,936,248 \$27,072,859 \$124,130,276 \$455,900 \$72,895,500 \$224,554,535 \$24,446 \$527,101 \$0 \$0	Tuscola ISD	\$151,203,135	All Property	\$152,029,448	Fairgrove Library	\$151,203,135
Cass City School District [PRE] Cass City School District [Com. Personal] Cass City School District [Ind. Personal] Fairgrove Township Akron-Fairgrove School District [PRE] Akron-Fairgrove School District [PRE] Akron-Fairgrove School District [Com. Personal] Akron-Fairgrove School District [Ind. Personal] Caro School District [Non-PRE] Caro School District [PRE] Caro School District [PRE] Caro School District [Com. Personal] Caro School District [Ind. Personal] Caro School District [Ind. Personal]	\$24,455,080 \$0 \$0 \$26,936,248 \$27,072,859 \$124,130,276 \$455,900 \$72,895,500 \$224,554,535 \$24,446 \$527,101 \$0 \$0 \$50	Tuscola ISD Tuscola ISD	\$151,203,135 \$551,547	All Property	\$152,029,448	Fairgrove Library	\$151,203,135
Cass City School District [PRE] Cass City School District [Com. Personal] Cass City School District [Ind. Personal] Fairgrove Township Akron-Fairgrove School District [Non-PRE] Akron-Fairgrove School District [PRE] Akron-Fairgrove School District [Com. Personal] Akron-Fairgrove School District [Ind. Personal] Caro School District [Non-PRE] Caro School District [PRE] Caro School District [PRE] Caro School District [Com. Personal] Caro School District [Ind. Personal] Caro School District [Non-PRE] Caro School District [Ind. Personal] Caro School District [Ind. Personal]	\$24,455,080 \$0 \$0 \$26,936,248 \$27,072,859 \$124,130,276 \$455,900 \$72,895,500 \$72,895,500 \$224,454,535 \$24,446 \$527,101 \$0 \$0 \$551,547 \$64,700	Tuscola ISD	\$151,203,135	All Property	\$152,029,448	Fairgrove Library	\$151,203,135
Cass City School District [PRE] Cass City School District [Com. Personal] Cass City School District [Ind. Personal] Fairgrove Township Akron-Fairgrove School District [Non-PRE] Akron-Fairgrove School District [PRE] Akron-Fairgrove School District [Com. Personal] Akron-Fairgrove School District [Ind. Personal] Caro School District [Non-PRE] Caro School District [PRE] Caro School District [Com. Personal] Caro School District [Ind. Personal] Caro School District [Re] Caro School District [Re] Reese School District [Non-PRE] Reese School District [PRE]	\$24,455,080 \$0 \$26,936,248 \$27,072,859 \$124,130,276 \$455,900 \$72,895,500 \$224,554,535 \$24,446 \$527,101 \$0 \$0 \$551,547 \$64,700 \$210,066	Tuscola ISD Tuscola ISD	\$151,203,135 \$551,547	All Property	\$152,029,448	Fairgrove Library	\$151,203,135
Cass City School District [PRE] Cass City School District [Com. Personal] Cass City School District [Ind. Personal] Fairgrove Township Akron-Fairgrove School District [Non-PRE] Akron-Fairgrove School District [PRE] Akron-Fairgrove School District [Com. Personal] Akron-Fairgrove School District [Ind. Personal] Caro School District [Non-PRE] Caro School District [PRE] Caro School District [PRE] Caro School District [Com. Personal] Caro School District [Ind. Personal] Caro School District [Non-PRE] Caro School District [Ind. Personal] Caro School District [Ind. Personal]	\$24,455,080 \$0 \$26,936,248 \$27,072,859 \$124,130,276 \$455,900 \$72,895,500 \$224,554,535 \$24,446 \$527,101 \$0 \$0 \$551,547 \$64,700 \$210,066 \$0	Tuscola ISD Tuscola ISD	\$151,203,135 \$551,547	All Property	\$152,029,448	Fairgrove Library	\$151,203,135
Cass City School District [PRE] Cass City School District [Com. Personal] Cass City School District [Ind. Personal] Fairgrove Township Akron-Fairgrove School District [Non-PRE] Akron-Fairgrove School District [PRE] Akron-Fairgrove School District [Com. Personal] Akron-Fairgrove School District [Ind. Personal] Caro School District [Non-PRE] Caro School District [PRE] Caro School District [Com. Personal] Caro School District [Com. Personal] Caro School District [RE] Caro School District [RE] Caro School District [Non-PRE] Reese School District [Non-PRE] Reese School District [PRE]	\$24,455,080 \$0 \$26,936,248 \$27,072,859 \$124,130,276 \$455,900 \$72,895,500 \$224,554,535 \$24,446 \$527,101 \$0 \$0 \$551,547 \$64,700 \$210,066 \$0 \$0 \$0	Tuscola ISD Tuscola ISD	\$151,203,135 \$551,547	All Property	\$152,029,448	Fairgrove Library	\$151,203,135
Cass City School District [PRE] Cass City School District [Com. Personal] Cass City School District [Ind. Personal] Akron-Fairgrove School District [Non-PRE] Akron-Fairgrove School District [PRE] Akron-Fairgrove School District [Com. Personal] Akron-Fairgrove School District [Ind. Personal] Caro School District [Non-PRE] Caro School District [PRE] Caro School District [Com. Personal] Caro School District [Com. Personal] Caro School District [Ind. Personal] Caro School District [Non-PRE] Reese School District [Non-PRE] Reese School District [PRE] Reese School District [Com. Personal] Reese School District [Com. Personal] Reese School District [Ind. Personal]	\$24,455,080 \$0 \$26,936,248 \$27,072,859 \$124,130,276 \$455,900 \$72,895,500 \$224,554,535 \$24,446 \$527,101 \$0 \$0 \$551,547 \$64,700 \$210,066 \$0	Tuscola ISD Tuscola ISD	\$151,203,135 \$551,547				
Cass City School District [PRE] Cass City School District [Com. Personal] Cass City School District [Ind. Personal] Fairgrove Township Akron-Fairgrove School District [Non-PRE] Akron-Fairgrove School District [PRE] Akron-Fairgrove School District [Com. Personal] Akron-Fairgrove School District [Ind. Personal] Caro School District [Non-PRE] Caro School District [PRE] Caro School District [Com. Personal] Caro School District [Ind. Personal] Caro School District [Non-PRE] Reese School District [Non-PRE] Reese School District [PRE] Reese School District [PRE] Reese School District [PRE]	\$24,455,080 \$0 \$26,936,248 \$27,072,859 \$124,130,276 \$455,900 \$72,895,500 \$224,554,535 \$24,446 \$527,101 \$0 \$0 \$551,547 \$64,700 \$210,066 \$0 \$0 \$0	Tuscola ISD Tuscola ISD Tuscola ISD	\$151,203,135 \$551,547 \$274,766	All Property	\$152,029,448 \$85,963,939	Fairgrove Library	\$151,203,135
Cass City School District [PRE] Cass City School District [Com. Personal] Cass City School District [Ind. Personal] Akron-Fairgrove School District [Non-PRE] Akron-Fairgrove School District [PRE] Akron-Fairgrove School District [Com. Personal] Akron-Fairgrove School District [Ind. Personal] Caro School District [Non-PRE] Caro School District [PRE] Caro School District [Com. Personal] Caro School District [Com. Personal] Caro School District [Ind. Personal] Caro School District [Non-PRE] Reese School District [Non-PRE] Reese School District [PRE] Reese School District [Com. Personal] Reese School District [Com. Personal] Reese School District [Ind. Personal]	\$24,455,080 \$0 \$26,936,248 \$27,072,859 \$124,130,276 \$455,900 \$72,895,500 \$224,554,535 \$24,446 \$527,101 \$0 \$0 \$551,547 \$64,700 \$210,066 \$0 \$0 \$0	Tuscola ISD Tuscola ISD	\$151,203,135 \$551,547				
Cass City School District [PRE] Cass City School District [Com. Personal] Cass City School District [Ind. Personal] Akron-Fairgrove School District [Non-PRE] Akron-Fairgrove School District [PRE] Akron-Fairgrove School District [Com. Personal] Akron-Fairgrove School District [Ind. Personal] Caro School District [Non-PRE] Caro School District [PRE] Caro School District [PRE] Caro School District [Com. Personal] Caro School District [Ind. Personal] Caro School District [Ind. Personal] Reese School District [PRE] Reese School District [PRE] Reese School District [PRE] Reese School District [PRE] Reese School District [Ind. Personal] Reese School District [Ind. Personal] Reese School District [Ind. Personal]	\$24,455,080 \$0 \$26,936,248 \$27,072,859 \$124,130,276 \$455,900 \$72,895,500 \$224,454,535 \$24,446 \$527,101 \$0 \$0 \$551,547 \$64,700 \$210,066 \$0 \$0 \$274,766	Tuscola ISD Tuscola ISD Tuscola ISD	\$151,203,135 \$551,547 \$274,766				
Cass City School District [PRE] Cass City School District [Com. Personal] Cass City School District [Ind. Personal] Akron-Fairgrove School District [Non-PRE] Akron-Fairgrove School District [PRE] Akron-Fairgrove School District [Com. Personal] Akron-Fairgrove School District [Ind. Personal] Caro School District [Non-PRE] Caro School District [PRE] Caro School District [Com. Personal] Caro School District [Com. Personal] Caro School District [RE] Caro School District [Ind. Personal] Caro School District [ReE] Reese School District [Non-PRE] Reese School District [Com. Personal] Reese School District [Com. Personal] Reese School District [Ind. Personal] Reese School District [Ind. Personal] Reese School District [Ind. Personal] Reese School District [Ind. Personal]	\$24,455,080 \$0 \$26,936,248 \$27,072,859 \$124,130,276 \$455,900 \$72,895,500 \$224,554,535 \$24,446 \$527,101 \$0 \$0 \$551,547 \$64,700 \$210,066 \$0 \$0 \$274,766 \$6,000	Tuscola ISD Tuscola ISD Tuscola ISD	\$151,203,135 \$551,547 \$274,766				
Cass City School District [PRE] Cass City School District [Com. Personal] Cass City School District [Ind. Personal] Akron-Fairgrove School District [Non-PRE] Akron-Fairgrove School District [PRE] Akron-Fairgrove School District [Com. Personal] Akron-Fairgrove School District [Ind. Personal] Caro School District [Non-PRE] Caro School District [PRE] Caro School District [Com. Personal] Caro School District [Ind. Personal] Caro School District [Ind. Personal] Caro School District [Ind. Personal] Reese School District [Ind. Personal] Reese School District [Om. Personal] Reese School District [Om. Personal] Reese School District [Ind. Personal]	\$24,455,080 \$0 \$26,936,248 \$27,072,859 \$124,130,276 \$455,900 \$72,895,500 \$224,554,535 \$24,446 \$527,101 \$0 \$0 \$551,547 \$64,700 \$210,066 \$0 \$0 \$274,766 \$6,000 \$116,604	Tuscola ISD Tuscola ISD Tuscola ISD	\$151,203,135 \$551,547 \$274,766				
Cass City School District [PRE] Cass City School District [Com. Personal] Cass City School District [Ind. Personal] Akron-Fairgrove School District [Non-PRE] Akron-Fairgrove School District [PRE] Akron-Fairgrove School District [Com. Personal] Akron-Fairgrove School District [Ind. Personal] Caro School District [Non-PRE] Caro School District [RE] Caro School District [RE] Caro School District [Ind. Personal] Caro School District [Ind. Personal] Caro School District [Ind. Personal] Reese School District [RE] Reese School District [PRE] Reese School District [PRE] Reese School District [PRE] Caro School District [Ind. Personal] Caro School District [Non-PRE] Caro School District [Non-PRE] Caro School District [PRE] Caro School District [PRE] Caro School District [PRE]	\$24,455,080 \$0 \$26,936,248 \$27,072,859 \$124,130,276 \$455,900 \$72,895,500 \$224,545,535 \$24,446 \$527,101 \$0 \$0 \$551,547 \$64,700 \$210,066 \$0 \$0 \$274,766 \$6,000 \$116,604 \$0 \$0	Tuscola ISD Tuscola ISD Tuscola ISD	\$151,203,135 \$551,547 \$274,766				
Cass City School District [PRE] Cass City School District [Com. Personal] Cass City School District [Ind. Personal] Akron-Fairgrove School District [Non-PRE] Akron-Fairgrove School District [PRE] Akron-Fairgrove School District [Com. Personal] Akron-Fairgrove School District [Ind. Personal] Akron-Fairgrove School District [Ind. Personal] Caro School District [Non-PRE] Caro School District [RE] Caro School District [Com. Personal] Caro School District [Ind. Personal] Caro School District [RE] Reese School District [RE] Reese School District [PRE] Reese School District [Com. Personal] Reese School District [Ind. Personal] Caro School District [Ind. Personal] Caro School District [Ind. Personal] Caro School District [RE] Caro School District [Ind. Personal] Caro School District [Ind. Personal]	\$24,455,080 \$0 \$0 \$26,936,248 \$27,072,859 \$124,130,276 \$455,900 \$72,895,500 \$224,454,535 \$24,446 \$527,101 \$0 \$0 \$551,547 \$64,700 \$210,066 \$0 \$0 \$274,766 \$6,000 \$116,604 \$0 \$0 \$122,604	Tuscola ISD Tuscola ISD Tuscola ISD	\$151,203,135 \$551,547 \$274,766 \$122,604				
Cass City School District [PRE] Cass City School District [Com. Personal] Cass City School District [Ind. Personal] Akron-Fairgrove School District [Non-PRE] Akron-Fairgrove School District [PRE] Akron-Fairgrove School District [Com. Personal] Akron-Fairgrove School District [Ind. Personal] Caro School District [Non-PRE] Caro School District [RE] Caro School District [Com. Personal] Caro School District [Com. Personal] Caro School District [RE] Caro School District [RE] Caro School District [RE] Reese School District [Ind. Personal] Reese School District [Com. Personal] Reese School District [Com. Personal] Reese School District [RE] Caro School District [Ind. Personal] Fremont Township Caro School District [RE] Caro School District [RE] Caro School District [RE] Caro School District [RE] Caro School District [Ind. Personal] Caro School District [Ind. Personal]	\$24,455,080 \$0 \$26,936,248 \$27,072,859 \$124,130,276 \$455,900 \$72,895,500 \$224,554,535 \$24,446 \$527,101 \$0 \$0 \$551,547 \$64,700 \$210,066 \$0 \$0 \$274,766 \$6,000 \$116,604 \$0 \$0 \$274,766	Tuscola ISD Tuscola ISD Tuscola ISD	\$151,203,135 \$551,547 \$274,766				
Cass City School District [PRE] Cass City School District [Com. Personal] Cass City School District [Ind. Personal] Akron-Fairgrove School District [Non-PRE] Akron-Fairgrove School District [PRE] Akron-Fairgrove School District [Com. Personal] Akron-Fairgrove School District [Com. Personal] Akron-Fairgrove School District [Ind. Personal] Caro School District [Non-PRE] Caro School District [PRE] Caro School District [Com. Personal] Caro School District [Ind. Personal] Caro School District [RE] Reese School District [Ind. Personal] Reese School District [Com. Personal] Reese School District [Com. Personal] Reese School District [Com. Personal] Reese School District [Ind. Personal] Reese School District [Ind. Personal] Caro School District [RE] Caro School District [RE] Caro School District [Com. Personal] Caro School District [RE] Caro School District [RE] Caro School District [Ind. Personal] Caro School District [RE] Caro School District [Ind. Personal] Caro School District [RE] Caro School District [Re] Mayville School District [RE]	\$24,455,080 \$0 \$26,936,248 \$27,072,859 \$124,130,276 \$455,900 \$72,895,500 \$224,554,535 \$24,446 \$527,101 \$0 \$0 \$551,547 \$64,700 \$210,066 \$0 \$0 \$274,766 \$6,000 \$116,604 \$0 \$0 \$122,604 \$22,164,979 \$63,676,356	Tuscola ISD Tuscola ISD Tuscola ISD	\$151,203,135 \$551,547 \$274,766 \$122,604				
Cass City School District [PRE] Cass City School District [Com. Personal] Cass City School District [Ind. Personal] Akron-Fairgrove School District [Non-PRE] Akron-Fairgrove School District [PRE] Akron-Fairgrove School District [Com. Personal] Akron-Fairgrove School District [Ind. Personal] Caro School District [Non-PRE] Caro School District [RE] Caro School District [Com. Personal] Caro School District [Com. Personal] Caro School District [RE] Caro School District [RE] Reese School District [RE] Reese School District [Ind. Personal] Reese School District [Com. Personal] Reese School District [Com. Personal] Reese School District [RE] Caro School District [Ind. Personal] Reese School District [RE] Caro School District [Ind. Personal] Caro School District [Ind. Personal]	\$24,455,080 \$0 \$26,936,248 \$27,072,859 \$124,130,276 \$455,900 \$72,895,500 \$224,554,535 \$24,446 \$527,101 \$0 \$0 \$551,547 \$64,700 \$210,066 \$0 \$0 \$274,766 \$6,000 \$116,604 \$0 \$0 \$274,766	Tuscola ISD Tuscola ISD Tuscola ISD	\$151,203,135 \$551,547 \$274,766 \$122,604				

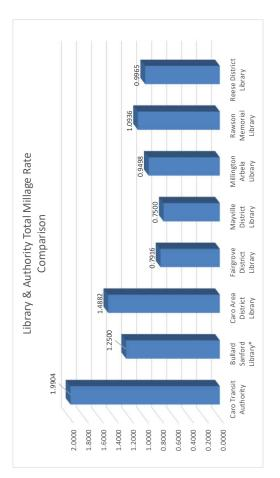
Gilford Township				All Property	\$131,814,668		
Akron-Fairgrove School District [Non-PRE]	\$9,792,701	Tuscola ISD	\$71,576,064			Fairgrove Library	\$71,576,064
Akron-Fairgrove School District [PRE]	\$61,783,363					с ,	
Akron-Fairgrove School District [Com. Personal]	\$0						
Akron-Fairgrove School District [Ind. Personal]	\$40,806,000						
	\$112,382,064						
Reese School District [Non-PRE]	\$8,753,539	Tuscola ISD	\$60,238,604			Reese Library	\$60,238,604
Reese School District [PRE]	\$51,485,065		+;;				+,
Reese School District [Com. Personal]	\$0						
Reese School District [Ind. Personal]	\$27,096,400						
	\$87,335,004						
Indianfields Township				All Property	\$67,796,578	Caro Transit Authority	\$67,796,578
Caro School District [Non-PRE]	\$20,239,527	Tuscola ISD	\$67,796,578		+,,	Caro District Library	\$67,796,578
Caro School District [PRE]	\$47,557,051		+,			• ···· • ····· • ····· • ···· • · ··· • ·	+,
Caro School District [Com. Personal]	\$891,500						
Caro School District [Ind. Personal]	\$56,500						
	\$68,744,578						
Juniata Township				All Property	\$90,662,132		
Akron-Fairgrove School District [Non-PRE]	\$1,892,454	Tuscola ISD	\$6,743,731	/ iopolity	\$55,552,162	Bullard Sanford Library	\$63,381,128
Akron-Fairgrove School District [PRE]	\$4,851,277	Tubbola IOD	φ0,140,101			Buildra Gamora Elbrary	<i>400,001,120</i>
Akron-Fairgrove School District [Com. Personal]	\$0						
Akron-Fairgrove School District [Ind. Personal]	\$1,812,100						
Aktor angrove school bistrict [ind. reisonal]	\$8,555,831						
Caro School District [Non-PRE]	\$3,434,166	Tuscola ISD	\$27,281,004			Caro District Library	\$27,281,004
Caro School District [PRE]	\$23,846,838	Tuscola ISD	φ <i>21</i> ,201,004			Caro District Library	φ <i>21</i> ,201,004
Caro School District [Com. Personal]	\$42,600						
Caro School District [Ind. Personal]	\$5,388,300 \$32,711,904						
Pages School District [Nep DDE]	\$293,633	Tuscola ISD	\$3,424,916				
Reese School District [Non-PRE]		Tuscola ISD	\$3,424,910				
Reese School District [PRE]	\$3,131,283						
Reese School District [Com. Personal]	\$0 \$1 700 400						
Reese School District [Ind. Personal]	\$1,796,100						
	\$5,221,016	T	* 50.040.404				
Vassar School District [Non-PRE]	\$6,109,862	Tuscola ISD	\$53,212,481				
Vassar School District [PRE]	\$47,102,619						
Vassar School District [Com. Personal]	\$84,200						
Vassar School District [Ind. Personal]	\$25,020,700						
	\$78,317,381						
Kingston Township	A04.000	0 11 100	A	All Property	\$43,707,559	Fire Millage	\$36,366,386
Marlette School District [Non-PRE]	\$31,262	Sanilac ISD	\$557,459				
Marlette School District [PRE]	\$526,197						
Marlette School District [Com. Personal]	\$0						
Marlette School District [Ind. Personal]	\$0						
	\$557,459						
Cass City School District [Non-PRE]	\$1,886,666	Tuscola ISD	\$9,277,204			1	
Cass City School District [PRE]	\$7,390,538					1	
Cass City School District [Com. Personal]	\$0					1	
Cass City School District [Ind. Personal]	\$0					1	
	\$9,277,204						
Kingston School District [Non-PRE]	\$8,591,032	Tuscola ISD	\$33,872,896			1	
Kingston School District [PRE]	\$25,281,864					1	
Kingston School District [Com. Personal]	\$255,050						
Kingston School District [Ind. Personal]	\$0						
	\$34,127,946				l		
Koylton Township				All Property	\$53,110,250		
Marlette School District [Non-PRE]	\$3,068,033	Sanilac ISD	\$20,122,945				
Marlette School District [PRE]	\$17,054,912					1	
Marlette School District [Com. Personal]	\$285,700						
Marlette School District [Ind. Personal]	\$0					1	
	\$20,408,645						
Kingston School District [Non-PRE]	\$10,397,486	Tuscola ISD	\$32,987,305		Ι		
Kingston School District [PRE]	\$22,589,819					1	
Kingston School District [Com. Personal]	\$91,500						
Kingston School District [Ind. Personal]	\$0						
	\$33,078,805	1		1	1	1	

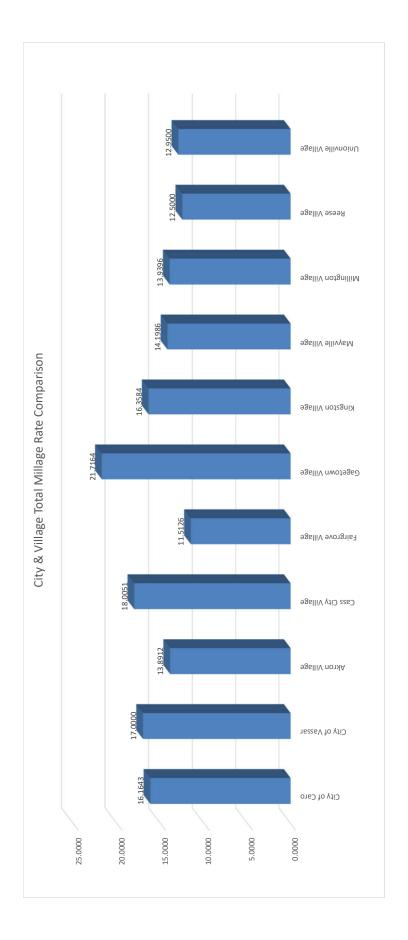
Millington School District [PRE] \$10 Millington School District [Com. Personal] \$1 Millington School District [Ind. Personal] \$12 Novesta Township Cass City School District [Non-PRE] \$7	5,990,940 Tu			All Property	\$126,742,565	Millington Arbela Library	\$126,742,565
Millington School District [PRE] \$10 Millington School District [Com. Personal] \$1 Millington School District [Ind. Personal] \$12 Novesta Township \$7 Cass City School District [Non-PRE] \$7	1,990,940	uscola ISD	\$126,742,565	All Property	\$120,742,505	Millington Arbeia Library	\$120,742,505
Millington School District [Com. Personal] \$1 Millington School District [Ind. Personal] \$ Novesta Township \$12 Cass City School District [Non-PRE] \$7	0,751,625	ISCOIA ISD	\$120,742,303				
Millington School District [Ind. Personal] \$ \$12 \$12 Novesta Township \$ Cass City School District [Non-PRE] \$7							
\$12 Novesta Township Cass City School District [Non-PRE] \$7	,071,900					D. P. A.	\$400 440 044
Novesta Township Cass City School District [Non-PRE] \$7	788,000					Police Millage	\$102,443,641
Cass City School District [Non-PRE] \$7	8,602,465			All Down sets	* 40,000,074	December 1.11 meres	\$40,000,074
	700 700 T		A 40,000,074	All Property	\$43,236,671	Rawson Library	\$43,236,671
		uscola ISD	\$43,236,671				
	5,509,945						
	150,200						
Cass City School District [Ind. Personal]	\$0						
	3,386,871			All Doorsets	* 04 050 004	E 1	A75 700 004
Tuscola Township	754.040	100	000 000 045	All Property	\$91,052,901	Fire	\$75,723,801
	2,754,643 Sa 7.333.672	aginaw ISD	\$30,088,315			Bullard Sanford Library	\$91,052,901
	1 1 -						
Frankenmuth School District [Com. Personal]	\$0 \$0						
Frankenmuth School District [Ind. Personal]	\$0						
),088,315	uscola ISD	¢606 150				
-		Iscola ISD	\$696,159				
-	\$69,309						
Millington School District [Com. Personal]	\$0 \$0						
Millington School District [Ind. Personal]							
	696,159),085,222 Tu	uscola ISD	\$60,268,427				
			φ00,200,42 <i>1</i>				
	0,183,205 808,400						
	528,500						
	,605,327			All Property	¢404 470 504	Dulland Canford Library	\$404 470 FC4
Vassar Township			*000 770	All Property	\$101,170,564	Bullard Sanford Library	\$101,170,564
		uscola ISD	\$288,776				
	60,147						
Mayville School District [Com. Personal]	\$0						
Mayville School District [Ind. Personal]	\$0						
	288,776		\$10.051.001				
		uscola ISD	\$12,354,364				
	,195,792						
Millington School District [Com. Personal]	\$0						
Millington School District [Ind. Personal]	\$0						
	2,354,364		A00 507 404				
		uscola ISD	\$88,527,424				
	5,229,931						
	564,350						
	48,400						
	9,140,174			All Doorsets	\$00 400 507		
Watertown Township	004 700 T		000 504 404	All Property	\$62,132,587		
		uscola ISD	\$38,524,421				
	0,522,625						
	46,200						
	65,120						
	3,635,741		* 00.000.100				
		uscola ISD	\$23,608,166				
Millington School District [Non-PRE] \$5	3,327,076					1	
Millington School District [Non-PRE] \$5 Millington School District [PRE] \$18	C O						
Millington School District (Non-PRE) \$5 Millington School District [PRE] \$18 Millington School District [Com. Personal] \$18	\$0						
Millington School District (Non-PRE) \$5 Millington School District [PRE] \$18 Millington School District [Com. Personal] \$ Millington School District [Ind. Personal] \$	261,050						
Millington School District [Non-PRE] \$5 Millington School District [PRE] \$18 Millington School District [Com. Personal] \$ Millington School District [Ind. Personal] \$ Strict [Strict [Ind. Personal] \$					Acc =		
Millington School District [Non-PRE] \$5 Millington School District [PRE] \$18 Millington School District [Com. Personal] \$ Millington School District [Ind. Personal] \$ Wells Township \$	261,050 3,869,216		£04.047.000	All Property	\$50,535,925	Care District literat	¢04.047.000
Millington School District [Non-PRE] \$5 Millington School District [PRE] \$18 Millington School District [Com. Personal] \$ Millington School District [Ind. Personal] \$ Wells Township Caro School District [Non-PRE] \$5	261,050 3,869,216 ,192,108 Tu	uscola ISD	\$24,347,998	All Property	\$50,535,925	Caro District Library	\$24,347,998
Millington School District [Non-PRE] \$5 Millington School District [PRE] \$18 Millington School District [Com. Personal] \$ Millington School District [Ind. Personal] \$ Wells Township \$ Caro School District [Non-PRE] \$5 Caro School District [PRE] \$15	261,050 8,869,216 ,192,108 Tu 9,155,890	iscola ISD	\$24,347,998	All Property	\$50,535,925	Caro District Library	\$24,347,998
Millington School District [Non-PRE] \$5 Millington School District [PRE] \$18 Millington School District [Com. Personal] \$ Millington School District [Ind. Personal] \$ Wells Township \$22 Caro School District [Non-PRE] \$55 Caro School District [PRE] \$18 Caro School District [Com. Personal] \$19 Caro School District [Com. Personal] \$19	261,050 3,869,216 ,192,108 Tu 9,155,890 \$0	iscola ISD	\$24,347,998	All Property	\$50,535,925	Caro District Library	\$24,347,998
Millington School District [Non-PRE] \$5 Millington School District [PRE] \$18 Millington School District [Com. Personal] \$ Millington School District [Ind. Personal] \$ Wells Township \$22 Wells Township \$5 Caro School District [Non-PRE] \$5 Caro School District [PRE] \$19 Caro School District [Com. Personal] \$19 Caro School District [Com. Personal] \$11 Caro School District [Com. Personal] \$11 Caro School District [Com. Personal] \$11 Caro School District [Son. Personal] \$12 Caro School District [Mon. Personal] \$13 Caro School District [Mon. Personal] \$14 Caro School District [Mon. Personal] \$14	261,050 3,869,216 ,192,108 Tu 9,155,890 \$0 ,162,800	iscola ISD	\$24,347,998	All Property	\$50,535,925	Caro District Library	\$24,347,998
Millington School District [Non-PRE] \$5 Millington School District [PRE] \$18 Millington School District [Com. Personal] \$18 Millington School District [Ind. Personal] \$22 Wells Township \$22 Caro School District [Non-PRE] \$55 Caro School District [RE] \$19 Caro School District [Com. Personal] \$12 Caro School District [Com. Personal] \$12 Caro School District [Ind. Personal] \$12 Caro School District [Ind. Personal] \$12 Caro School District [Ind. Personal] \$12 Caro School District [Son. Personal] \$12 Caro School District [Ind. Personal] \$12 Caro School District [Ind. Personal] \$12 Start [Son School District [Ind. Personal] \$12	261,050 3,869,216 ,192,108 Tu 0,155,890 \$0 ,162,800 5,510,798			All Property	\$50,535,925	Caro District Library	\$24,347,998
Millington School District [Non-PRE] \$5 Millington School District [PRE] \$18 Millington School District [Com. Personal] \$18 Millington School District [Ind. Personal] \$22 Wells Township \$2 Caro School District [Non-PRE] \$55 Caro School District [PRE] \$15 Caro School District [PRE] \$15 Caro School District [Com. Personal] \$12 Caro School District [Ind. Personal] \$12 Caro School District [Ind. Personal] \$14 Caro School District [Ind. Personal] \$14 Caro School District [Ind. Personal] \$15 Caro School District [Non-PRE] \$12	261,050 3,869,216 ,192,108 Tu 9,155,890 \$0 ,162,800 5,510,798 968,301 Tu	uscola ISD uscola ISD	\$24,347,998 \$3,190,247	All Property	\$50,535,925	Caro District Library	\$24,347,998
Millington School District [Non-PRE] \$5 Millington School District [PRE] \$18 Millington School District [Com. Personal] \$18 Millington School District [Ind. Personal] \$22 Wells Township \$22 Caro School District [Non-PRE] \$55 Caro School District [PRE] \$19 Caro School District [Com. Personal] \$21 Caro School District [Ind. Personal] \$22 Caro School District [Ind. Personal] \$15 Caro School District [Ind. Personal] \$22 Cass City School District [Non-PRE] \$25 Cass City School District [Non-PRE] \$25 Cass City School District [PRE] \$25 Cass City School District [PRE] \$26 Cass City School District [PRE] \$27 School District [PRE] \$27	261,050 3,869,216 ,192,108 Tu 0,155,890 \$0 1,62,800 5,510,798 268,301 Tu ,221,946			All Property	\$50,535,925	Caro District Library	\$24,347,998
Millington School District [Non-PRE] \$5 Millington School District [PRE] \$18 Millington School District [Com. Personal] \$18 Millington School District [Ind. Personal] \$22 Wells Township \$23 Caro School District [Non-PRE] \$5 Caro School District [PRE] \$19 Caro School District [Com. Personal] \$1 Caro School District [Ind. Personal] \$1 Caro School District [Ind. Personal] \$1 Caro School District [Ind. Personal] \$22 Cass City School District [Non-PRE] \$2 Cass City School District [ReF] \$2 Cass City School District [Com. Personal] \$2	261,050 3,869,216 ,192,108 ,155,890 \$0 ,162,800 5,510,798 968,301 ,221,946 \$0			All Property	\$50,535,925	Caro District Library	\$24,347,998
Millington School District [Non-PRE] \$5 Millington School District [PRE] \$18 Millington School District [Com. Personal] \$18 Millington School District [Ind. Personal] \$2 Wells Township \$2 Caro School District [Non-PRE] \$15 Caro School District [Non-PRE] \$15 Caro School District [Com. Personal] \$11 Caro School District [Ind. Personal] \$12 Caro School District [Ind. Personal] \$12 Caro School District [Ind. Personal] \$14 Caro School District [Ind. Personal] \$15 Caro School District [Ind. Personal] \$12 Caro School District [Ind. Personal] \$22 Cass City School District [INDPRE] \$24 Cass City School District [INDPRE] \$24 Cass City School District [Ind. Personal] \$24 Cass City School District [Ind. Personal] \$24 Cass City School District [Ind. Personal] \$25 Cass City School District [Ind. Personal] \$26 Cass City School District [Ind. Personal] \$27 Cass City School District [Ind. Personal] \$26 Cass City School District [Ind. Pe	261,050 3,869,216 ,192,108 3,155,890 \$0 ,162,800 5,510,798 3068,301 ,221,946 \$0 \$0 \$0			All Property	\$50,535,925	Caro District Library	\$24,347,998
Millington School District [Non-PRE] \$5 Millington School District [PRE] \$18 Millington School District [Com. Personal] \$18 Millington School District [Ind. Personal] \$22 Wells Township \$2 Caro School District [Non-PRE] \$5 Caro School District [RE] \$19 Caro School District [RE] \$19 Caro School District [Ind. Personal] \$1 Caro School District [Ind. Personal] \$1 Caro School District [Ind. Personal] \$1 Caro School District [Ind. Personal] \$2 Cass City School District [Non-PRE] \$2 Cass City School District [Com. Personal] \$3 Cass City School District [Ind. Personal] \$3	261,050 3,869,216 ,192,108 0,155,890 \$0 ,162,800 5,510,798 968,301 ,221,946 \$0 \$0 \$0 190,247	iscola ISD	\$3,190,247	All Property	\$50,535,925	Caro District Library	\$24,347,998
Millington School District [Non-PRE] \$5 Millington School District [PRE] \$18 Millington School District [Com. Personal] \$18 Millington School District [Ind. Personal] \$22 Wells Township \$2 Caro School District [Non-PRE] \$55 Caro School District [RE] \$19 Caro School District [Com. Personal] \$19 Caro School District [Com. Personal] \$11 Caro School District [Ind. Personal] \$12 Caro School District [Ind. Personal] \$12 Caro School District [Non-PRE] \$22 Cass City School District [Non-PRE] \$2 Cass City School District [PRE] \$2 Cass City School District [Om. Personal] \$2 Cass City School District [Ind. Personal] \$3 Cass City School District [Ind. Personal] \$3 Kingston School District [Non-PRE] \$3 Kingston School District [Non-PRE] \$5	261,050 3,869,216 ,192,108 0,155,890 \$0 ,162,800 5,510,798 968,301 Tu ,221,946 \$0 \$0 ,190,247 ,799,746 Tu			All Property	\$50,535,925	Caro District Library	\$24,347,998
Millington School District [Non-PRE] \$5 Millington School District [PRE] \$18 Millington School District [Com. Personal] \$18 Millington School District [Ind. Personal] \$22 Wells Township \$22 Caro School District [Non-PRE] \$55 Caro School District [PRE] \$15 Caro School District [Com. Personal] \$12 Caro School District [Com. Personal] \$12 Caro School District [Ind. Personal] \$22 Cass City School District [Non-PRE] \$25 Cass City School District [Non-PRE] \$24 Cass City School District [Com. Personal] \$24 Cass City School District [Com. Personal] \$25 Cass City School District [Com. Personal] \$33 Kingston School District [Non-PRE] \$35 Kingston School District [RE] \$17 Stingston School District [RE] \$17	261,050 3,869,216 ,192,108 ,155,890 \$0 ,162,800 5,510,798 968,301 Tu ,221,946 \$0 \$0 \$0 \$0 190,247 ,799,746 Tu ,799,746 Tu	iscola ISD	\$3,190,247	All Property	\$50,535,925	Caro District Library	\$24,347,998
Millington School District [Non-PRE] \$55 Millington School District [PRE] \$16 Millington School District [Com. Personal] \$17 Millington School District [Ind. Personal] \$22 Wells Township \$22 Caro School District [Non-PRE] \$18 Caro School District [Non-PRE] \$19 Caro School District [Com. Personal] \$11 Caro School District [Ind. Personal] \$11 Caro School District [Ind. Personal] \$12 Caro School District [Ind. Personal] \$12 Caro School District [Ind. Personal] \$13 Caro School District [Ind. Personal] \$14 Caro School District [Ind. Personal] \$12 Cass City School District [Ind. Personal] \$22 Cass City School District [Ind. Personal] \$23 Cass City School District [Ind. Personal] \$33 Kingston School District [Ind. Personal] \$35 Kingston School District [RE] \$11 Kingston School District [PRE] \$11 Kingston School District [Com. Personal] \$15	261,050 3,869,216 ,192,108 ,155,890 \$0 ,162,800 ,510,798 968,301 ,221,946 \$0 \$0 \$0 \$0 ,190,247 ,799,746 TL ,197,934 143,200	iscola ISD	\$3,190,247	All Property	\$50,535,925	Caro District Library	\$24,347,998
Millington School District [Non-PRE] \$5 Millington School District [PRE] \$18 Millington School District [Com. Personal] \$18 Millington School District [Ind. Personal] \$2 Wells Township \$2 Caro School District [Non-PRE] \$5 Caro School District [Non-PRE] \$19 Caro School District [Non-PRE] \$19 Caro School District [Ind. Personal] \$11 Caro School District [Ind. Personal] \$12 Caro School District [Ind. Personal] \$12 Caro School District [Ind. Personal] \$22 Cass City School District [Non-PRE] \$22 Cass City School District [Non-PRE] \$24 Cass City School District [Non-PRE] \$25 Cass City School District [Non-PRE] \$33 Kingston School District [Non-PRE] \$35 Kingston School District [Com. Personal] \$31 Kingston School District [Com. Personal] \$31 Kingston School District [Com. Personal] \$31 Kingston School District [Com. Personal] \$32 Kingston School District [Com. Personal] \$32 Kingston School District [Com. Personal] \$	261,050 3,869,216 ,192,108 ,155,890 \$0 ,162,800 5,510,798 968,301 Tu ,221,946 \$0 \$0 \$0 \$0 190,247 ,799,746 Tu ,799,746 Tu	iscola ISD	\$3,190,247	All Property	\$50,535,925	Caro District Library	\$24,347,998

Wisner Township				All Property	\$29,529,162		
Akron-Fairgrove School District [Non-PRE]	\$2,981,264	Tuscola ISD	\$15,649,091			Fairgrove Library	\$15,649,091
Akron-Fairgrove School District [PRE]	\$12,667,827						
Akron-Fairgrove School District [Com. Personal]	\$63,300						
Akron-Fairgrove School District [Ind. Personal]	\$731,800						
	\$16,444,191						
Unionville-Sebewaing School District [Non-PRE]	\$1,909,279	Tuscola ISD	\$13,880,071				
Unionville-Sebewaing School District [PRE]	\$11,970,792						
Unionville-Sebewaing School District [Com. Personal]	\$10,200						
Unionville-Sebewaing School District [Ind. Personal]	\$0						
	\$13,890,271						
City of Caro				All Property	\$93,723,075	Caro District Library	\$93,723,075
Caro School District [Non-PRE]	\$51,226,704	Tuscola ISD	\$93,723,075			Caro Transit Authority	\$93,723,075
Caro School District [PRE]	\$42,496,371						
Caro School District [Com. Personal]	\$2,953,902						
Caro School District [Ind. Personal]	\$915,859						
	\$97,592,836						
City of Vassar				All Property	\$47,839,942	Bullard Sanford Library	\$47,839,942
Vassar School District [Non-PRE]	\$17,377,460	Tuscola ISD	\$47,595,203				
Vassar School District [PRE]	\$30,217,743						
Vassar School District [Com. Personal]	\$1,929,800						
Vassar School District [Ind. Personal]	\$17,000						
	\$49,542,003						
Village of Akron - Akron Twp.	\$4,395,789						
Village of Akron - Fairgrove Twp.	\$2,571,749						
Village of Cass City**	\$51,515,357						
Village of Fairgrove	\$7,584,716						
Village of Gagetown	\$3,934,970						
Village of Kingston - Kingston Twp.	\$5,166,169	real only	\$4,586,991				
Village of Kingston - Koylton Twp.	\$1,393,327	real only	\$1,151,127				
Village of Mayville	\$17,136,315	real only	\$16,063,915				
Village of Millington	\$20,255,724	real only	\$18,207,824				
Village of Reese/Fire Apparatus Special	\$32,294,133	real only	\$30,979,733				
Village of Unionville	\$9,476,738						









Akron Township (001)

Name Tuscola Akron	Purpose of Tax Operating Bridge/Streets Senior Citizens Medical Care Road Patrol Roads/Streets Mosquito Recycling Veterans MSU Extension Operating Emergency Svcs.	Tax Mills 3.9141 0.4807 0.3200 0.2500 1.3300 0.9657 0.6316 0.1500 0.1700 0.1700 0.1000 1.4038 0.9994	Valuation \$143,411,598 \$143,411,598	Tax Dollars \$561,327 \$68,938 \$45,892 \$35,853 \$190,737 \$138,493 \$90,579 \$201,321	Mills 8.3121 5.2224	Tax Dollars
	Bridge/Streets Senior Citizens Medical Care Road Patrol Roads/Streets Mosquito Recycling Veterans MSU Extension Operating Emergency Svcs.	0.4807 0.3200 0.2500 1.3300 0.9657 0.6316 0.1500 0.1700 0.1000 1.4038		\$68,938 \$45,892 \$35,853 \$190,737 \$138,493 \$90,579		
	Senior Citizens Medical Care Road Patrol Roads/Streets Mosquito Recycling Veterans MSU Extension Operating Emergency Svcs.	0.3200 0.2500 1.3300 0.9657 0.6316 0.1500 0.1700 0.1000 1.4038	\$143,411,598	\$45,892 \$35,853 \$190,737 \$138,493 \$90,579	5 2224	6740.05
	Medical Care Road Patrol Roads/Streets Mosquito Recycling Veterans MSU Extension Operating Emergency Svcs.	0.2500 1.3300 0.9657 0.6316 0.1500 0.1700 0.1000 1.4038	\$143,411,598	\$35,853 \$190,737 \$138,493 \$90,579	5 2224	6749.05
	Road Patrol Roads/Streets Mosquito Recycling Veterans MSU Extension Operating Emergency Svcs.	1.3300 0.9657 0.6316 0.1500 0.1700 0.1000 1.4038	\$143,411,598	\$190,737 \$138,493 \$90,579	5 2224	÷749.05
Akron	Roads/Streets Mosquito Recycling Veterans MSU Extension Operating Emergency Svcs.	0.9657 0.6316 0.1500 0.1700 0.1000 1.4038	\$143,411,598	\$138,493 \$90,579	5 2224	
Akron	Mosquito Recycling Veterans MSU Extension Operating Emergency Svcs.	0.6316 0.1500 0.1700 0.1000 1.4038	\$143,411,598	\$90,579	5 2224	6749.057
Akron	Recycling Veterans MSU Extension Operating Emergency Svcs.	0.1500 0.1700 0.1000 1.4038	\$143,411,598	. ,	5 2224	6749.057
Akron	Veterans MSU Extension Operating Emergency Svcs.	0.1700 0.1000 1.4038	\$143,411,598	\$201,321	5 2224	6749.057
Akron	MSU Extension Operating Emergency Svcs.	0.1000	\$143,411,598	\$201,321	5 2224	6740.05
Akron	Operating Emergency Svcs.	1.4038	\$143,411,598	\$201,321	5 2224	6749.057
Akron	Emergency Svcs.		\$143,411,598	\$201,321	5 222/	6740 057
Akron		0.9994			J.2224	\$748,953
Akron	Dig -l-t			\$143,326		
	Blacktop	1.8730		\$268,610		
	Roads	0.9462		\$135,696		
	Operating	10.8880	\$4,395,789	\$47,861	13.8912	\$61,063
Akron	Hydrants	2.0032		\$8,806		
ARION	Streets	1.0000		\$4,396		
		20.6500	¢4.0.070.442	6224 070		6500 400
						\$593,432
Akron-Fairgrove						
		2.6500		Ş101,572		
						\$798,256
Unionville-				. ,		
Sehewaing	Total Com Personal	11.7200	\$341,100	\$3 <i>,</i> 998		
Sevewanig	Total Ind Personal	5.7200	\$13,032,600	\$74,546		
	TOTAL COMBINED		\$80,432,110			
Tuscola ISD	Operating	0.1411	\$143,411,598	\$20,235	4.2409	\$608,194
	Extra Voted	4.0998		\$587,959		
Michigan	State Education Tax	6.0000	\$92,049,898			\$552,299
Fairgrove	Operating & Ex Voted	0.7916	\$76,353,188			\$60,441
•	Sebewaing Tuscola ISD Michigan	AkronHydrants Streetskron-FairgroveTotal Non-PRE Total Com Personal Total Ind Personal Total Non-PREUnionville- SebewaingTotal COMBINEDTotal Com Personal Total Com Personal Total Ind Personal Total Ind Personal Total Ind Personal Total Ind Personal Total Ind Personal Total Ind Personal Total Com Personal Total Ind Personal 	AkronHydrants Streets2.0032 1.0000Kron-FairgroveTotal Non-PRE Total PRE 2.65002.6500 2.6500Kron-FairgroveTotal Com Personal Total Ind Personal 2.65008.6500 2.6500Total Ind Personal Total Non-PRE23.7200 2.37200Total Non-PRE Total Com Personal Total PRE Sebewaing23.7200 Total Com Personal 11.7200Total Com Personal Total Ind Personal Total Ind Personal Total Ind Personal 5.72005.7200 5.7200Total Ind Personal Total Ind Personal Total Ind Personal S.72000.1411 Extra VotedTuscola ISD MichiganOperating State Education Tax6.0000	Akron Hydrants Streets 2.0032 1.0000 kron-Fairgrove Total Non-PRE Total Com Personal 20.6500 \$16,076,443 kron-Fairgrove Total Com Personal 8.6500 \$17,100 Total Ind Personal 2.6500 \$38,329,100 TOTAL COMBINED \$114,699,388 Unionville- Sebewaing Total Com Personal 11.7200 Total Com Personal 11.7200 \$341,100 Total Ind Personal 5.7200 \$48,384,098 Total Com Personal 11.7200 \$341,100 Sebewaing Total Com Personal 5.7200 \$48,384,1100 Total Ind Personal 5.7200 \$48,384,098 \$341,100 Total Ind Personal 11.7200 \$341,100 \$343,29,110 TOTAL COMBINED \$80,432,110 \$13,032,600 \$13,032,600 TOTAL COMBINED \$80,432,110 \$143,411,598 \$20,49,898 Michigan State Education Tax 6.0000 \$92,049,898	Akron Hydrants Streets 2.0032 1.0000 \$8,806 \$4,396 kron-Fairgrove Total Non-PRE Total PRE 20.6500 2.6500 \$16,076,443 \$60,276,745 \$331,979 \$159,733 kron-Fairgrove Total Com Personal Total Ind Personal 8.6500 \$17,100 \$148 \$38,329,100 Total COMBINED 23.7200 \$18,674,312 \$442,955 Total Non-PRE 23.7200 \$18,674,312 \$442,955 Sebewaing Total Com Personal Total Ind Personal 11.7200 \$341,100 \$3,998 Total COMBINED 5.7200 \$48,384,098 \$276,757 Sebewaing Total Com Personal Total Ind Personal 5.7200 \$13,032,600 \$74,546 TOTAL COMBINED \$80,432,110 \$30,398 \$20,235 \$587,959 Michigan State Education Tax 6.0000 \$92,049,898 \$20,235	Akron Hydrants Streets 2.0032 1.0000 \$8,806 \$4,396 kron-Fairgrove Total Non-PRE Total Om Personal 20.6500 \$16,076,443 \$331,979 kron-Fairgrove Total Com Personal 8.6500 \$17,100 \$148 Total Ind Personal 2.6500 \$38,329,100 \$101,572 Total Ind Personal 2.6500 \$18,674,312 \$442,955 Total Non-PRE 23.7200 \$18,674,312 \$442,955 Total Com Personal 11.7200 \$48,384,098 \$276,757 Sebewaing Total Com Personal 11.7200 \$341,100 \$3,998 Total Ind Personal 5.7200 \$48,384,098 \$276,757 Sebewaing Total Com Personal 11.7200 \$341,100 \$3,998 Total Ind Personal 5.7200 \$48,384,098 \$276,757 Total Ind Personal 11.7200 \$341,100 \$3,998 Total Ind Personal 5.7200 \$48,384,098 \$20,235 4.2409 Total ComBINED \$80,432,110 \$3,032,600 \$74,546 \$20,235 4.2409

D2945.2170D2927.2170D2933.2170D2921.2170
029 33.2170
029 21.2170
813 47.4954
813 29.4954
813 35.4954
813 23.4954
59.1082
029 41.1082
029 47.1082
029 35.1082

Almer Township (002)

			Amount of	2022 Taxable	Estimate of	Total Tax	Total Est
Taxing Entity	Name	Purpose of Tax	Tax Mills	Valuation	Tax Dollars	Mills	Tax Dollars
		Operating	3.9141	\$68,414,462	\$267,781	8.3121	\$568,668
		Bridge/Streets	0.4807		\$32,887		
		Senior Citizens	0.3200		\$21,893		
		Medical Care	0.2500		\$17,104		
County	Tuscola	Road Patrol	1.3300		\$90,991		
Jounty	Tuscola	Roads/Streets	0.9657		\$66,068		
		Mosquito	0.6316		\$43,211		
		Recycling	0.1500		\$10,262		
		Veterans	0.1700		\$11,630		
		MSU Extension	0.1000		\$6,841		
		Operating	1.4472	\$68,414,462	\$99,009	3.4364	\$235,099
Fourmahim	A	Roads	0.9946		\$68,045		
Fownship	Almer	Roads	0.9946		\$68,045		
Fownship Special						0.0000	\$0
Assessments	Almer					0.0000	Ą
		Total Non-PRE	20.6500	\$517,124	\$10,679		\$34,39
School		Total PRE	2.6500	\$8,947,638	\$23,711		
	Akron-Fairgrove	Total Com Personal	8.6500	\$0	\$0		
District		Total Ind Personal	2.6500	\$0	\$0		
		TOTAL COMBINED		\$9,464,762			
		Total Non-PRE	23.6428	\$12,344,398	\$291,856		\$554,82
`ah a al		Total PRE	5.6500	\$45,357,163	\$256,268		
School	Caro	Total Com Personal	11.6428	\$575,700	\$6,703		
District		Total Ind Personal	5.6500	\$0	\$0		
		TOTAL COMBINED		\$58,277,261			
		Total Non-PRE	20.8813	\$29,683	\$620		\$4,275
		Total PRE	3.0000	\$1,218,456	\$3,655		
school	Cass City	Total Com Personal	8.8813	\$0	\$0		
District	,	Total Ind Personal	3.0000	\$0	\$0		
		TOTAL COMBINED	0.0000	\$1,248,139	φe		
nterm. School	Tuscola ISD	Operating	0.1411	\$68,414,462	\$9,653	4.2409	\$290,13
		Extra Voted	4.0998	+,,	\$280,486		<i>,,</i>
State Education	Michigan	State Education Tax	6.0000	\$68,414,462	. ,		\$410,48
ibrary	Fairgrove	Operating & Ex Voted	0.7916	\$9,464,762			\$7,49
ibrary	Caro District	Operating & Ex Voted	1.4882	\$57,701,561			\$85,87
Authority	Caro Transit	Operating & Ex Voted	1.9904	\$68,414,462			\$136,17
	<u> </u>						
	Status by School Dis		Summer	Winter		Total	
Akron-Fairgrove So	chool District [Non-P	rej	9.9141	35.5073		45.4214	

9.9141 9.9141	35.5073 17.5073	45.4214
	17 5073	
	17.5075	27.4214
9.9141	23.5073	33.4214
3.9141	17.5073	21.4214
9.9141	39.1967	49.1108
9.9141	21.2039	31.1180
9.9141	27.1967	37.1108
3.9141	21.2039	25.1180
9.9141	34.9470	44.8611
9.9141	17.0657	26.9798
9.9141	22.9470	32.8611
3.9141	17.0657	20.9798
	9.9141 9.9141 9.9141 3.9141 9.9141 9.9141 9.9141	9.9141 39.1967 9.9141 21.2039 9.9141 27.1967 3.9141 21.2039 9.9141 34.9470 9.9141 17.0657 9.9141 22.9470

Arbela Township (003)

			Amount of	2022 Taxable	Estimate of	Total Tax	Total Est.
Taxing Entity	Name	Purpose of Tax	Tax Mills	Valuation	Tax Dollars	Mills	Tax Dollars
		Operating	3.9141	\$78,940,874	\$308,982	8.3121	\$656,164
		Bridge/Streets	0.4807		\$37,947		
		Senior Citizens	0.3200		\$25,261		
		Medical Care	0.2500		\$19,735		
County	Tuscola	Road Patrol	1.3300		\$104,991		
county	ruscola	Roads/Streets	0.9657		\$76,233		
		Mosquito	0.6316		\$49,859		
		Recycling	0.1500		\$11,841		
		Veterans	0.1700		\$13,420		
		MSU Extension	0.1000		\$7,894		
		Operating	1.3440	\$78,940,874	\$106,097	3.7652	\$297,228
		Roads	0.9685		\$76,454		
Township	Arbela	Roads	0.9685		\$76,454		
		Fire Equipment	0.4842		\$38,223		
Township Special	Arbela	Police	2.0000	\$74,648,574	\$149,297	2.0000	\$149,297
Assessments	Arbeia						
		Total Non-PRE	22.0764	\$5,200	\$115		\$1,481
School		Total PRE	4.0764	\$335,162	\$1,366		
	Frankenmuth	Total Com Personal	10.0764	\$0	\$0		
District		Total Ind Personal	4.0764	\$0	\$0		
		TOTAL COMBINED		\$340,362			
		Total Non-PRE	20.9017	\$11,611,642	\$242,703		\$437,375
School		Total PRE	2.9017	\$66,697,922	\$193,537		
	Millington	Total Com Personal	8.9017	\$127,500	\$1,135		
District	-	Total Ind Personal	2.9017	\$0	\$0		
		TOTAL COMBINED		\$78,437,064			
		Total Non-PRE	20.8312	\$14,200	\$296		\$1,126
Cabaal		Total PRE	3.0000	\$276,748	\$830		-
School	Vassar	Total Com Personal	8.8312	\$0	\$0		
District		Total Ind Personal	3.0000	\$0	\$0		
		TOTAL COMBINED		\$290,948	, -		
Interm. School	Saginaw	Operating	0.1452	\$340,362	\$49	4.6438	\$1,581
	5	Extra Voted	4.4986	• • •	\$1,531		• • -
Interm. School	Tuscola	Operating	0.1411	\$78,600,512	\$11,091	4.2409	\$333,337
		Extra Voted	4.0998	. ,,	\$322,246		
State Education	Michigan	State Education Tax	6.0000	\$78,940,874			\$473,645
Library	Millington-Arbela	Operating & Ex Voted	0.9498	\$78,940,874			\$74,978

Totals for Taxable Status by School District	Summer	Winter	Total
Frankenmuth School District [Non-PRE]	9.9141	35.8332	45.7473
Frankenmuth School District [PRE]	9.9141	17.8332	27.7473
Frankenmuth School District [Com. Personal]	9.9141	23.8332	33.7473
Frankenmuth School District [Ind. Personal]	3.9141	17.8332	21.7473
Millington School District [Non-PRE]	9.9141	34.2556	44.1697
Millington School District [PRE]	9.9141	16.2556	26.1697
Millington School District [Com. Personal]	9.9141	22.2556	32.1697
Millington School District [Ind. Personal]	3.9141	16.2556	20.1697
Vassar School District [Non-PRE]	9.9141	34.1851	44.0992
Vassar School District [PRE]	9.9141	16.3539	26.2680
Vassar School District [Com. Personal]	9.9141	22.1851	32.0992
Vassar School District [Ind. Personal]	3.9141	16.3539	20.2680

Columbia Township (004)

			Amount of	2022 Taxable	Estimate of	Total Tax	Total Est
Taxing Entity	Name	Purpose of Tax	Tax Mills	Valuation	Tax Dollars	Mills	Tax Dollars
		Operating	3.9141	\$168,957,879	\$661,318	8.3121	\$1,404,395
		Bridge/Streets	0.4807	+,,	\$81,218		<i>,,,,,,,,,</i> ,,,,,,,,,,,,,,,,,,,,,,,,,,,
		Senior Citizens	0.3200		\$54,067		
		Medical Care	0.2500		\$42,239		
		Road Patrol	1.3300		\$224,714		
County	Tuscola	Roads/Streets	0.9657		\$163,163		
		Mosquito	0.6316		\$106,714		
		Recycling	0.1500		\$25,344		
		Veterans	0.1700		\$28,723		
		MSU Extension	0.1000		\$16,896		
		Operating	1.4106	\$168,957,879	\$238,332	6.3912	\$1,079,844
		Roads	1.4927	<i>\</i> 200,007,070	\$252,203	0.00122	<i>+_,,.</i>
		Emergency Svcs.	0.9952		\$168,147		
Township	Columbia	Roads	1.4927		\$252,203		
			1.4927		\$252,203 \$168,958		
		Library	1.0000		\$100,930		
Township Special	.					0.0000	\$0
Assessments	Columbia						
		Operating	10.9500	\$9,476,738	\$103,770	12.9500	\$122,724
Village	Unionville	Streets/Sidewalks	2.0000		\$18,953		
-							
		Total Non-PRE	20.0500	\$261,013	\$5,233		\$26,709
Cabaal	Ownedate	Total PRE	2.0500	\$5,650,525	\$11,584		
School	Owendale-	Total Com Personal	8.0500	\$0	\$0		
District	Gagetown	Total Ind Personal	2.0500	\$4,825,500	\$9,892		
		TOTAL COMBINED		\$10,737,038	+-)		
		Total Non-PRE	20.6500	\$240,900	\$4,975		\$27,744
		Total PRE	2.6500	\$4,992,601	\$13,230		. ,
School	Akron-Fairgrove	Total Com Personal	8.6500	\$0	\$0		
District		Total Ind Personal	2.6500	\$3,599,500	\$9,539		
		TOTAL COMBINED	2.0500	\$8,833,001	<i>,555</i>		
		Total Non-PRE	23.6428	\$37,400	\$884		\$29,860
		Total PRE	5.6500	\$2,715,758	\$884 \$15,344		329,000
School	Caro			\$2,713,738 \$0			
District	Caro	Total Com Personal	11.6428	•	\$0 ¢12 c22		
		Total Ind Personal	5.6500	\$2,412,700	\$13,632		
		TOTAL COMBINED	20.0040	\$5,165,858	420.046		*****
		Total Non-PRE	20.8813	\$1,379,990	\$28,816		\$184,194
School		Total PRE	3.0000	\$29,082,486	\$87,247		
District	Cass City	Total Com Personal	8.8813	\$0	\$0		
		Total Ind Personal	3.0000	\$22,710,200	\$68,131		
		TOTAL COMBINED		\$53,172,676			
		Total Non-PRE	23.7200	\$13,524,442	\$320,800		\$1,350,502
School	Unionville-	Total PRE	5.7200	\$111,072,764	\$635 <i>,</i> 336		
		Total Com Personal	11.7200	\$29,300	\$343		
District	Sebewaing	Total Ind Personal	5.7200	\$68,885,000	\$394,022		
		TOTAL COMBINED		\$193,511,506			
Interm. School	Huron ISD	Operating	0.1169	\$5,911,538	\$691	4.8886	\$28,899
		Extra Voted	4.7717		\$28,208		
Interm. School	Tuscola ISD	Operating	0.1411	\$163,046,341	\$23,006	4.2409	\$691,463
		Extra Voted	4.0998		\$668,457		
State Education	Michigan	State Education Tax	6.0000	\$66,524,979			\$399,150

Columbia Township (004)			2022 Ad V
Totals for Taxable Status by School District	Summer	Winter	Total
Owendale-Gagetown School District [Non-PRE]	9.9141	35.7278	45.6419
Owendale-Gagetown School District [PRE]	9.9141	17.7278	27.6419
Owendale-Gagetown School District [Com. Personal]	9.9141	23.7278	33.6419
Owendale-Gagetown School District [Ind. Personal]	3.9141	17.7278	21.6419
Akron-Fairgrove School District [Non-PRE]	9.9141	36.4717	46.3858
Akron-Fairgrove School District [PRE]	9.9141	18.4717	28.3858
Akron-Fairgrove School District [Com. Personal]	9.9141	24.4717	34.3858
Akron-Fairgrove School District [Ind. Personal]	3.9141	18.4717	22.3858
Caro School District [Non-PRE]	9.9141	38.6729	48.5870
Caro School District [PRE]	9.9141	20.6801	30.5942
Caro School District [Com. Personal]	9.9141	26.6729	36.5870
Caro School District [Ind. Personal]	3.9141	20.6801	24.5942
Cass City School District [Non-PRE]	9.9141	35.9114	45.8255
Cass City School District [PRE]	9.9141	18.0301	27.9442
Cass City School District [Com. Personal]	9.9141	23.9114	33.8255
Cass City School District [Ind. Personal]	3.9141	18.0301	21.9442
Unionville-Sebewaing School District [Non-PRE]	9.9141	38.7501	48.6642
Unionville-Sebewaing School District [PRE]	9.9141	20.7501	30.6642
Unionville-Sebewaing School District [Com. Personal]	9.9141	26.7501	36.6642
Unionville-Sebewaing School District [Ind. Personal]	3.9141	20.7501	24.6642
Unionville Villag	ge Properties Only		
Unionville-Sebewaing School District [Non-PRE]	22.8641	38.7501	61.6142
Unionville-Sebewaing School District [PRE]	22.8641	20.7501	43.6142
Unionville-Sebewaing School District [Com. Personal]	22.8641	26.7501	49.6142
Unionville-Sebewaing School District [Ind. Personal]	16.8641	20.7501	37.6142

Dayton Township (005)

			Amount of	2022 Taxable	Estimate of	Total Tax	Total Est.
Taxing Entity	Name	Purpose of Tax	Tax Mills	Valuation	Tax Dollars	Mills	Tax Dollars
County	Tuscola	Operating Bridge/Streets Senior Citizens Medical Care Road Patrol Roads/Streets Mosquito Recycling Veterans	3.9141 0.4807 0.3200 0.2500 1.3300 0.9657 0.6316 0.1500 0.1700	\$60,983,662	\$238,696 \$29,315 \$19,515 \$15,246 \$81,108 \$58,892 \$38,517 \$9,148 \$10,367	8.3121	\$506,902
		MSU Extension	0.1000		\$6,098		
Township	Dayton	Operating Roads Roads	1.2073 0.9679 0.9679	\$60,983,662	\$73,626 \$59,026 \$59,026	3.1431	\$191,678
Township Special						0.0000	\$0
Assessments	Dayton						
School District	Kingston	Total Non-PRE Total PRE Total Com Personal Total Ind Personal TOTAL COMBINED	23.0000 5.0000 11.0000 5.0000	\$6,994,273 \$13,518,918 \$0 \$0 \$20,513,191	\$160,868 \$67,595 \$0 \$0		\$228,463
School District	Mayville	Total Non-PRE Total PRE Total Com Personal Total Ind Personal TOTAL COMBINED	20.6888 4.0000 8.6888 4.0000	\$11,368,652 \$29,101,819 \$56,400 \$0 \$40,526,871	\$235,204 \$116,407 \$490 \$0		\$352,101
Interm. School	Tuscola ISD	Operating	0.1411	\$60,983,662	\$8,605	4.2409	\$258,626
		Extra Voted	4.0998		\$250,021		
State Education	Michigan	State Education Tax	6.0000	\$60,983,662			\$365,902
Library	Mayville	Operating & Ex Voted	0.7500	\$60,983,662			\$45,738

Totals for Taxable Status by School District	Summer	Winter	Total
Kingston School District [Non-PRE]	9.9141	35.5320	45.4461
Kingston School District [PRE]	9.9141	17.5320	27.4461
Kingston School District [Com. Personal]	9.9141	23.5320	33.4461
Kingston School District [Ind. Personal]	3.9141	17.5320	21.4461
Mayville School District [Non-PRE]	9.9141	33.2208	43.1349
Mayville School District [PRE]	9.9141	16.5320	26.4461
Mayville School District [Com. Personal]	9.9141	21.2208	31.1349
Mayville School District [Ind. Personal]	3.9141	16.5320	20.4461
inayville School District [Ind. Personal]	3.9141	10.5320	20.446

Denmark Township (006)

			Amount of	2022 Taxable	Estimate of	Total Tax	Total Est.
Taxing Entity	Name	Purpose of Tax	Tax Mills	Valuation	Tax Dollars	Mills	Tax Dollars
		Operating	3.9141	\$114,762,524	\$449,192	8.3121	\$953,918
		Bridge/Streets	0.4807		\$55,166		
		Senior Citizens	0.3200		\$36,724		
		Medical Care	0.2500		\$28,691		
County	Tuscola	Road Patrol	1.3300		\$152,634		
county	Tuscola	Roads/Streets	0.9657		\$110,826		
		Mosquito	0.6316		\$72,484		
		Recycling	0.1500		\$17,214		
		Veterans	0.1700		\$19,510		
		MSU Extension	0.1000		\$11,476		
		Operating	1.4518	\$114,762,524	\$166,612	3.4518	\$396,137
		Roads	1.0000		\$114,763		
Township	Denmark	Roads	1.0000		\$114,763		
					+		
		Fire	1.0000	\$98,964,924	\$98,965	1.9350	\$177,032
Township Special	Denmark	VAAS	0.3100	\$114,762,524	\$35,576		
Assessments	Denmark	Fire Equipment	0.6250	\$67,985,191	\$42,491		
		Operating	10.5000	\$32,294,133	\$339,088	10.5000	\$339,088
Village	Reese						
Village Special		Fire Areastation	1 5000	¢20.070.722	¢46 470	2 0000	662 647
	Reese	Fire Apparatus	1.5000	\$30,979,733	\$46,470	2.0000	\$62,617
Assessments		Sidewalks	0.5000	\$32,294,133	\$16,147		
		Total Non-PRE	22.0764	\$130,502	\$2,881		\$5,918
School		Total PRE	4.0764	\$745,105	\$3,037		
District	Frankenmuth	Total Com Personal	10.0764	\$0	\$0		
District		Total Ind Personal	4.0764	\$0	\$0		
		TOTAL COMBINED		\$875,607			
		Total Non-PRE	21.8000	\$23,964,079	\$522,417		\$789,450
Cabaal		Total PRE	3.8000	\$68,903,448	\$261,833		
School	Reese	Total Com Personal	9.8000	\$521,000	\$5,106		
District		Total Ind Personal	3.8000	\$24,800	\$94		
		TOTAL COMBINED		\$93,413,327	7		
		Total Non-PRE	20.8312	\$2,627,846	\$54,741		\$110,098
		Total PRE	3.0000	\$18,391,544	\$55,175		<i>4110,030</i>
School	Vassar	Total Com Personal	8.8312	\$18,591,544 \$0	\$55,175 \$0		
District	vdSSdI	Total Ind Personal					
			3.0000	\$60,800	\$182		
		TOTAL COMBINED	0.4.475	\$21,080,190	4.4-		* • •
Interm. School	Saginaw ISD	Operating	0.1452	\$875,607	\$127	4.6438	\$4,066
	•	Extra Voted	4.4986	4	\$3,939		4
Interm. School	Tuscola ISD	Operating	0.1411	\$113,886,917	\$16,069	4.2409	\$482,983
		Extra Voted	4.0998		\$466,914		
State Education	Michigan	State Education Tax	6.0000	\$114,676,924			\$688,062
Library	Reese District	Operating & Ex Voted	0.9965	\$114,762,524			\$114,361

Totals for Taxable Status by School District	Summer	Winter	Total
Frankenmuth School District [Non-PRE]	9.9141	35.5665	45.4806
Frankenmuth School District [PRE]	9.9141	17.5665	27.4806
Frankenmuth School District [Com. Personal]	9.9141	23.5665	33.4806
Frankenmuth School District [Ind. Personal]	3.9141	17.5665	21.4806
Reese School District [Non-PRE]	9.9141	34.8872	44.8013
Reese School District [PRE]	9.9141	16.8872	26.8013
Reese School District [Com. Personal]	9.9141	22.8872	32.8013
Reese School District [Ind. Personal]	3.9141	16.8872	20.8013

Denmark Township (006)

Reese Village Properties Only							
Reese School District [Non-PRE]	20.4141	34.8872	55.3013				
Reese School District [PRE]	20.4141	16.8872	37.3013				
Reese School District [Com. Personal]	20.4141	22.8872	43.3013				
Reese School District [Ind. Personal]	14.4141	16.8872	31.3013				

Denmark Township (006)

Reese Village Properties Only							
Reese School District [Non-PRE]	20.4141	34.8872	55.3013				
Reese School District [PRE]	20.4141	16.8872	37.3013				
Reese School District [Com. Personal]	20.4141	22.8872	43.3013				
Reese School District [Ind. Personal]	14.4141	16.8872	31.3013				

Elkland Township (007)

			Amount of	2022 Taxable	Estimate of	Total Tax	Total Est. Tax
Taxing Entity	Name	Purpose of Tax	Tax Mills	Valuation	Tax Dollars	Mills	Dollars
		Operating	3.9141	\$96,039,371	\$375,908	8.3121	\$798,289
		Bridge/Streets	0.4807		\$46,166		
		Senior Citizens	0.3200		\$30,733		
		Medical Care	0.2500		\$24,010		
County	Tuscola	Road Patrol	1.3300		\$127,732		
County	Tuscola	Roads/Streets	0.9657		\$92,745		
		Mosquito	0.6316		\$60 <i>,</i> 658		
		Recycling	0.1500		\$14,406		
		Veterans	0.1700		\$16,327		
		MSU Extension	0.1000		\$9,604		
		Operating	1.6380	\$96,039,371	\$157,312	3.6374	\$349,334
Township	Elkland	Fire/Ambulance	0.9997		\$96,011		
rownsnip	Eikiallu	Roads	0.9997		\$96,011		
Township Special						0.0000	\$0
	Elkland					0.0000	Ş0
Assessments			12 1000		6620.240	10.0054	6007 500
		Operating	12.4089	\$51,515,357	\$639,249	18.0051	\$927 <i>,</i> 539
Village	Cass City	Streets	4.9162 *		\$253,260		
C C	•	Landfill			40- 000		
		Promotions	0.6800		\$35,030		
		Total Non-PRE	20.0500	\$1,256,511	\$25,193		\$31,972
School	Owendale-	Total PRE	2.0500	\$3,306,955	\$6,779		
District	Gagetown	Total Com Personal	8.0500	\$0	\$0		
District	dugetown	Total Ind Personal	2.0500	\$0	\$0		
		TOTAL COMBINED		\$4,563,466			
		Total Non-PRE	20.8813	\$27,568,097	\$575 <i>,</i> 658		\$785,748
School		Total PRE	3.0000	\$63,907,808	\$191,723		
District	Cass City	Total Com Personal	8.8813	\$2,007,800	\$17 <i>,</i> 832		
DISTINCT		Total Ind Personal	3.0000	\$178,300	\$535		
		TOTAL COMBINED		\$93,662,005			
Interna Cohool		Operating	0.1169	\$4,563,466	\$533	4.8886	\$22,309
Interm. School	Huron ISD	Extra Voted	4.7717		\$21,775		
Interne Calesal	Tuesda ICD	Operating	0.1411	\$91,475,905	\$12,907	4.2409	\$387,940
Interm. School	Tuscola ISD	Extra Voted	4.0998		\$375,033		•
State Education	Michigan	State Education Tax	6.0000	\$95,861,071	•		\$575,166
Library	Rawson	Operating & Ex Voted	1.0936	\$96,039,371			\$105,029

Totals for Taxable Status by School District	Summer	Winter	Total				
Owendale-Gagetown School District [Non-PRE]	9.9141	34.0676	43.9817				
Owendale-Gagetown School District [PRE]	9.9141	16.0676	25.9817				
Owendale-Gagetown School District [Com. Personal]	9.9141	22.0676	31.9817				
Owendale-Gagetown School District [Ind. Personal]	3.9141	16.0676	19.9817				
Cass City School District [Non-PRE]	9.9141	34.2512	44.1653				
,							
Cass City School District [PRE]	9.9141	16.3699	26.2840				
Cass City School District [Com. Personal]	9.9141	22.2512	32.1653				
Cass City School District [Ind. Personal]	3.9141	16.3699	20.2840				
Cass City Village Properties Only							

cass city that be the build							
27.9192	34.2512	62.1704					
27.9192	16.3699	44.2891					
27.9192	22.2512	50.1704					
21.9192	16.3699	38.2891					
	27.9192 27.9192 27.9192 27.9192	27.9192 34.2512 27.9192 16.3699 27.9192 22.2512					

Ellington Township (008)

Taxing Entity	Name	Purpose of Tax	Amount of Tax Mills	2022 Taxable Valuation	Estimate of Tax Dollars	Total Tax Mills	Total Est. Tax Dollars
		Operating Bridge/Streets Senior Citizens Medical Care Road Patrol	3.9141 0.4807 0.3200 0.2500 1.3300	\$44,697,947	\$174,952 \$21,486 \$14,303 \$11,174 \$59,448	8.3121	\$371,534
County	Tuscola	Roads/Streets Mosquito Recycling	0.9657 0.6316 0.1500		\$43,165 \$28,231 \$6,705		
		Veterans MSU Extension	0.1700 0.1000		\$7,599 \$4,470		
Township	Ellington	Operating Roads Fire	1.2881 2.9682 0.5000	\$44,697,947	\$57,575 \$132,672 \$22,349	4.7563	\$212,597
Township Special Assessments	Ellington					0.0000	\$0
School District	Caro	Total Non-PRE Total PRE Total Com Personal Total Ind Personal TOTAL COMBINED	23.6428 5.6500 11.6428 5.6500	\$6,478,364 \$30,717,225 \$96,600 \$0 \$37,292,189	\$153,167 \$173,552 \$1,125 \$0		\$327,844
School District	Cass City	Total Non-PRE Total PRE Total Com Personal Total Ind Personal TOTAL COMBINED	20.8813 3.0000 8.8813 3.0000	\$1,073,903 \$6,428,455 \$0 \$0 \$7,502,358	\$22,424 \$19,285 \$0 \$0		\$41,710
Interm. School	Tuscola ISD	Operating Extra Voted	0.1411 4.0998	\$44,697,947	\$6,307 \$183,253	4.2409	\$189,560
State Education	Michigan	State Education Tax	6.0000	\$44,697,947			\$268,188
Library	Caro District	Operating & Ex Voted	1.4882	\$37,195,589			\$55,354

Summer	Winter	Total
9.9141	38.5262	48.4403
9.9141	20.5334	30.4475
9.9141	26.5262	36.4403
3.9141	20.5334	24.4475
9.9141	34.2765	44.1906
9.9141	16.3952	26.3093
9.9141	22.2765	32.1906
3.9141	16.3952	20.3093
	9.9141 9.9141 9.9141 3.9141 9.9141 9.9141 9.9141	9.9141 38.5262 9.9141 20.5334 9.9141 26.5262 3.9141 20.5334 9.9141 34.2765 9.9141 16.3952 9.9141 22.2765

Elmwood Township (009)

2022 Ad Valorem Taxes

			Amount of	2022 Taxable	Estimate of	Total Tax	Total Est.
Taxing Entity	Name	Purpose of Tax	Tax Mills	Valuation	Tax Dollars	Mills	Tax Dollars
		Operating	3.9141	\$44,875,125	\$175,646	8.3121	\$373,007
		Bridge/Streets	0.4807		\$21,571		
		Senior Citizens	0.3200		\$14,360		
		Medical Care	0.2500		\$11,219		
		Road Patrol	1.3300		\$59 <i>,</i> 684		
County	Tuscola	Roads/Streets	0.9657		\$43 <i>,</i> 336		
		Mosquito	0.6316		\$28,343		
		Recycling	0.1500		\$6,731		
		Veterans	0.1700		\$7,629		
		MSU Extension	0.1000		\$4,488		
		Operating	1.5322	\$44,875,125	\$68,758	7.0705	\$317 <i>,</i> 290
		Roads	1.4953		\$67,102		
Township	Elmwood	Fire	1.2461		\$55,919		
		Roads	0.9969		\$44,736		
		Fire Equip.	1.8000		\$80,775		
Township Special	Elmwood					0.0000	\$0
Assessments	Ennwood						
		Operating	12.2639	\$3,934,970	\$48,258	21.7164	\$85,453
		Streets	2.4525		\$9,651		
Village	Gagetown	DPW	3.5000		\$13,772		
		Law Enforcement	3.5000		\$13,772		
		Total Non-PRE	20.0500	\$2,920,092	\$58,548		\$91,161
Calca al	0	Total PRE	2.0500	\$15,018,785	\$30,789		
School	Owendale-	Total Com Personal	8.0500	\$226,700	\$1,825		
District	Gagetown	Total Ind Personal	2.0500	\$0	\$0		
		TOTAL COMBINED		\$18,165,577			
		Total Non-PRE	20.8813	\$2,481,168	\$51,810		\$125,175
		Total PRE	3.0000	\$24,455,080	\$73,365		
School	Cass City	Total Com Personal	8.8813	\$0	\$0		
District	•	Total Ind Personal	3.0000	\$0	\$0		
		TOTAL COMBINED		\$26,936,248			
		Operating	0.1169	\$17,938,877	\$2,097	4.8886	\$87,696
Interm. School	Huron ISD	Extra Voted	4.7717	, ,,,	\$85,599		,,
Intern School	Tuesele ICD	Operating	0.1411	\$26,936,248	\$3,801	4.2409	\$114,234
Interm. School	Tuscola ISD	Extra Voted	4.0998	· ·	\$110,433		
State Education	Michigan	State Education Tax	6.0000	\$44,875,125			\$269,251
Library	Rawson	Operating & Ex Voted	1.0936	\$44,875,125			\$49,075

Totals for Taxable Status by School District	Summer	Winter	Total
Owendale-Gagetown School District [Non-PRE]	9.9141	37.5007	47.4148
Owendale-Gagetown School District [PRE]	9.9141	19.5007	29.4148
Owendale-Gagetown School District [Com. Personal]	9.9141	25.5007	35.4148
Owendale-Gagetown School District [Ind. Personal]	3.9141	19.5007	23.4148
Cass City School District [Non-PRE]	9.9141	37.6843	47.5984
Cass City School District [PRE]	9.9141	19.8030	29.7171
Cass City School District [Com. Personal]	9.9141	25.6843	35.5984
Cass City School District [Ind. Personal]	3.9141	19.8030	23.7171
Gagetown Villa	ge Properties Only		
Owendale-Gagetown School District [Non-PRE]	31.6305	37.5007	69.1312
Owendale-Gagetown School District [PRE]	31.6305	19.5007	51.1312
Owendale-Gagetown School District [Com. Personal]	31.6305	25.5007	57.1312
Owendale-Gagetown School District [Ind. Personal]	25.6305	19.5007	45.1312

Fairgrove Township (010)

Taxing Entity	Name	Purpose of Tax	Amount of Tax Mills	2022 Taxable Valuation	Estimate of Tax Dollars	Total Tax Mills	Total Est Tax Dollars
Taxing Entity	Name	•	3.9141	\$152,029,448	\$595,058		\$1,263,684
		Operating Bridge/Streets	0.4807	\$152,029,446		0.5121	\$1,20 3, 00
		Bridge/Streets Senior Citizens	0.4807		\$73,081 \$48,649		
		Medical Care	0.3200		\$48,049		
		Road Patrol	1.3300		\$38,007 \$202,199		
County	Tuscola	Roads/Streets	0.9657		\$202,199 \$146,815		
County	Tuscola	-	0.6316		· . ·		
		Mosquito	0.0510		\$96,022		
		Recycling Veterans	0.1300		\$22,804 \$25,845		
		MSU Extension	0.1000		\$25,845 \$15,203		
		Operating	1.4360	\$152,029,448	\$218,314	5.1263	\$779,34
				\$152,029,446		5.1205	Ş779,54:
Township	Fairmana	Roads	1.6903		\$256,975		
Fownship	Fairgrove	Services	2.0000		\$304,059		
Township Special						0.0000	\$(
Assessments	Fairgrove					0.0000	Ŷ
Assessments		Operating	10.8880	\$2,571,749	\$28,001	13.8912	\$35,72
		Hydrants	2.0032	<i>72,371,749</i>	\$28,001	15.8912	,,,,,,,,,,,,,,,,,,,,,,,,,,,,,,,,,,,,,,
Village	Akron	,	1.0000				
		Streets	1.0000		\$2,572		
		Operating	10.3662	\$7,584,716	\$78,625	14.5126	\$110,07
Village	Fairgrove	Streets	4.1464		\$31,449		
		Total Non-PRE	20.6500	\$27,072,859	\$559 <i>,</i> 055		\$1,085,11
School		Total PRE	2.6500	\$124,130,276	\$328 <i>,</i> 945		
	Akron-Fairgrove	Total Com Personal	8.6500	\$455,900	\$3,944		
District		Total Ind Personal	2.6500	\$72,895,500	\$193,173		
		TOTAL COMBINED	-	\$224,554,535			
		Total Non-PRE	23.6428	\$24,446	\$578		\$3,55
Cale a al		Total PRE	5.6500	\$527,101	\$2,978		
School	Caro	Total Com Personal	11.6428	\$0	\$0		
District		Total Ind Personal	5.6500	\$0	\$0		
		TOTAL COMBINED		\$551,547			
		Total Non-PRE	21.8000	\$64,700	\$1,410		\$2,20
		Total PRE	3.8000	\$210,066	\$798		<i>+</i> _, _ 0
School	Reese	Total Com Personal	9.8000	\$0	\$0		
District		Total Ind Personal	3.8000	\$0 \$0	\$0 \$0		
		TOTAL COMBINED	5.0000	\$274,766	ŲÇ		
		Operating	0.1411	\$152,029,448	\$21,451	4.2409	\$644,74
nterm. School	Tuscola ISD	Extra Voted	4.0998	JJZ,UZJ,440	\$623,290	4.2409	9044,74,
State Education	Michigan	State Education Tax	6.0000	\$79,133,948	JUZ3,Z3U		\$474,80
	-						
Library	Fairgrove	Operating & Ex Voted	0.7916	\$151,203,135			\$119,692
Totals for Taxable	Status by School Di	strict	Summer	Winter		Total	
Akron-Fairgrove S	chool District [Non-	PREI	9.9141	35.2068		45.1209	

45.1209
43.1209
27.1209
33.1209
21.1209
47.3221
29.3293
35.3221
23.3293
45.4793
27.4793
33.4793
21.4793

Fairgrove Village Properties Only								
Akron-Fairgrove School District [Non-PRE]	24.4267	35.2068	59.6335					
Akron-Fairgrove School District [PRE]	24.4267	17.2068	41.6335					
Akron-Fairgrove School District [Com. Personal]	24.4267	23.2068	47.6335					
Akron-Fairgrove School District [Ind. Personal]	18.4267	17.2068	35.6335					
-								

Fremont Township	(011)		Amount of	2022 Taxable	Estimate of		d Valorem Taxes Total Est. Tax
Taxing Entity	Name	Purpose of Tax	Tax Mills	Valuation	Tax Dollars	Mills	Dollars
		Operating Bridge/Streets Senior Citizens Medical Care Road Patrol	3.9141 0.4807 0.3200 0.2500 1.3300	\$85,963,939	\$336,471 \$41,323 \$27,508 \$21,491 \$114,332	8.3121	\$714,541
County	Tuscola	Roads/Streets Mosquito Recycling Veterans MSU Extension	0.9657 0.6316 0.1500 0.1700 0.1000		\$83,015 \$54,295 \$12,895 \$14,614 \$8,596		
Township	Fremont	Operating	1.3135	\$85,963,939	\$112,914	1.3135	\$112,914
Township Special Assessments	Fremont					0.0000	\$0
Village	Mayville	Operating Streets Street Repair	10.1259 2.1450 1.9277	\$17,136,315 \$16,063,915	\$173,521 \$36,757 \$30,966	14.1986	\$241,244
School District	Caro	Total Non-PRE Total PRE Total Com Personal Total Ind Personal TOTAL COMBINED	23.6428 5.6500 11.6428 5.6500	\$6,000 \$116,604 \$0 \$0 \$122,604	\$142 \$659 \$0 \$0		\$801
School District	Mayville	Total Non-PRE Total PRE Total Com Personal Total Ind Personal TOTAL COMBINED	20.6888 4.0000 8.6888 4.0000	\$22,164,979 \$63,676,356 \$763,400 \$0 \$86,604,735	\$458,567 \$254,705 \$6,633 \$0		\$719,905
Interm. School	Tuscola ISD	Operating Extra Voted	0.1411 4.0998	\$85,963,939	\$12,130 \$352,435	4.2409	\$364,564
State Education Library	Michigan Mayville	State Education Tax Operating & Ex Voted	6.0000 0.7500	\$85,963,939 \$85,963,939			\$515,784 \$64,473

Totals for Taxable Status by School District	Summer	Winter	Total
Caro School District [Non-PRE]	9.9141	34.3452	44.2593
Caro School District [PRE]	9.9141	16.3524	26.2665
Caro School District [Com. Personal]	9.9141	22.3452	32.2593
Caro School District [Ind. Personal]	3.9141	16.3524	20.2665
Mayville School District [Non-PRE]	9.9141	31.3912	41.3053
Mayville School District [PRE]	9.9141	14.7024	24.6165
Mayville School District [Com. Personal]	9.9141	19.3912	29.3053
Mayville School District [Ind. Personal]	3.9141	14.7024	18.6165
Mayville V	/illage Properties Only		
Mayville School District [Non-PRE]	24.1127	31.3912	55.5039
Mayville School District [PRE]	24.1127	14.7024	38.8151
Mayville School District [Com. Personal]	24.1127	19.3912	43.5039
Mayville School District [Ind. Personal]	18.1127	14.7024	32.8151

Gilford Township (012)

T . 1., F . 11			Amount of	2022 Taxable	Estimate of	Total Tax	Total Est.
Taxing Entity	Name	Purpose of Tax	Tax Mills	Valuation	Tax Dollars	Mills	Tax Dollars
		Operating	3.9141	\$131,814,668	\$515,936	8.3121	\$1,095,657
		Bridge/Streets	0.4807		\$63,363		
		Senior Citizens	0.3200		\$42,181		
		Medical Care	0.2500		\$32,954		
		Road Patrol	1.3300		\$175,314		
County	Tuscola	Roads/Streets	0.9657		\$127,293		
		Mosquito	0.6316		\$83,254		
		Recycling	0.1500		\$19,772		
		Veterans	0.1700		\$22,408		
		MSU Extension	0.1000		\$13,181		
		Operating	1.3553	\$131,814,668	\$178,648	4.3553	\$574 <i>,</i> 092
Township	Gilford	Fire Protection	1.0000		\$131,815		
Township	Gillord	Roads	2.0000		\$263,629		
Township Special	0111					0.0000	\$0
Assessments	Gilford						
		Total Non-PRE	20.6500	\$9,792,701	\$202,219		\$474,081
		Total PRE	2.6500	\$61,783,363	\$163,726		
School	Akron-Fairgrove	Total Com Personal	8.6500	\$0	\$0		
District		Total Ind Personal	2.6500	\$40,806,000	\$108,136		
		TOTAL COMBINED		\$112,382,064	<i>\</i> 200)200		
		Total Non-PRE	21.8000	\$8,753,539	\$190,827		\$489,437
		Total PRE	3.8000	\$51,485,065	\$195,643		, .
School	Reese	Total Com Personal	9.8000	\$0	\$0		
District		Total Ind Personal	3.8000	\$27,096,400	\$102,966		
		TOTAL COMBINED		\$87,335,004	<i>Q102,500</i>		
		Operating	0.1411	\$131,814,668	\$18,599	4.2409	\$559,013
Interm. School	Tuscola ISD	Extra Voted	4.0998	9101,017,000	\$540,414	7.2705	<i>4333,</i> 013
State Education	Michigan	State Education Tax	6.0000	\$63,912,268	7070,71 7		\$383,474
	-		0.7916	. , ,			
Library	Fairgrove	Operating & Ex Voted		\$71,576,064			\$56,660
Library	Reese	Operating & Ex Voted	0.9965	\$60,238,604			\$60,028

34.4358 16.4358 22.4358 16.4358	44.3499 26.3499 32.3499 20.3499
22.4358	32.3499
16.4358	20.3499
35.7907	45.7048
17.7907	27.7048
23.7907	33.7048
17.7907	21.7048

Indianfields Township (013)

			Amount of	2022 Taxable	Estimate of	Total Tax	Total Est
Taxing Entity	Name	Purpose of Tax	Tax Mills	Valuation	Tax Dollars	Mills	Tax Dollar
		Operating	3.9141	\$67,796,578	\$265,363	8.3121	\$563,532
		Bridge/Streets	0.4807		\$32,590		
		Senior Citizens	0.3200		\$21,695		
		Medical Care	0.2500		\$16,949		
		Road Patrol	1.3300		\$90,169		
County	Tuscola	Roads/Streets	0.9657		\$65,471		
		Mosquito	0.6316		\$42 <i>,</i> 820		
		Recycling	0.1500		\$10,169		
		Veterans	0.1700		\$11,525		
		MSU Extension	0.1000		\$6,780		
		Operating	1.5977	\$67,796,578	\$108,319	4.3062	\$291,946
Township	Indianfields	Fire	0.7387		\$50,081		
rownsnip	indianneids	Roads	0.9849		\$66,773		
		Roads	0.9849		\$66,773		
Township Special	Indianfields					0.0000	\$(
Assessments	indianneids						
		Total Non-PRE	23.6428	\$20,239,527	\$478,519		\$757,915
		Total PRE	5.6500	\$47,557,051	\$268,697		
	Caro	Total Com Personal	11.6428	\$891,500	\$10,380		
		Total Ind Personal	5.6500	\$56,500	\$319		
31.9878		TOTAL COMBINED	_	\$68,744,578			
nterm. School	Tuscola ISD	Operating	0.1411	\$67,796,578	\$9,566	4.2409	\$287,519
interm. School	Tuscola ISD	Extra Voted	4.0998		\$277,952		
State Education	Michigan	State Education Tax	6.0000	\$67,740,078			\$406,440
Library	Caro District	Operating & Ex Voted	1.4882	\$67,796,578			\$100,89
Authority	Caro Transit	Operating & Ex Voted	1.9904	\$67,796,578			\$134,942
Totals for Taxable	Status by School D	District	Summer	Winter		Total	
Caro School Distric			9.9141	40.0665		49.9806	
Caro School Distric	• •		9.9141	22.0737		31.9878	
Caro School Distric			9.9141	28.0665		37.9806	
Caro School Distric	• •		3.9141	22.0737		25.9878	

Juniata Township (014)

Taxing Entity	Name	Purpose of Tax	Amount of Tax Mills	2022 Taxable Valuation	Estimate of Tax Dollars	Total Tax Mills	Total Est. Tax Dollars
Tuxing Entry	Nume	Operating	3.9141	\$90,662,132	\$354,861	8.3121	\$753,593
		Bridge/Streets	0.4807	<i>\$50,002,132</i>	\$43,581	0.5121	<i>,,,,,,,,</i> ,,,,,,,,,,,,,,,,,,,,,,,,,,,,
		Senior Citizens	0.3200		\$29,012		
		Medical Care	0.2500		\$22,666		
		Road Patrol	1.3300		\$120,581		
County	Tuscola	Roads/Streets	0.9657		\$87,552		
county	lascola	Mosquito	0.6316		\$57,262		
		Recycling	0.1500		\$13,599		
		Veterans	0.1700		\$15,413		
		MSU Extension	0.1000		\$9,066		
		Operating	1.4490	\$90,662,132	\$131,369	4.4319	\$401,806
		Roads	2.9829	<i>\$50,002,102</i>	\$270,436	1.1515	<i>\</i> 101,000
Township	Juniata	Rodus	2.3023		Ş270, 4 30		
Township Special						0.0000	\$0
Assessments	Juniata						
		Total Non-PRE	20.6500	\$1,892,454	\$39,079		\$56,737
		Total PRE	2.6500	\$4,851,277	\$12,856		
School	Akron-Fairgrove	Total Com Personal	8.6500	\$0	\$0		
District		Total Ind Personal	2.6500	\$1,812,100	\$4,802		
		TOTAL COMBINED		\$8,555,831	+ .,		
		Total Non-PRE	23.6428	\$3,434,166	\$81,193		\$246,868
		Total PRE	5.6500	\$23,846,838	\$134,735		<i>,,</i>
School	Caro	Total Com Personal	11.6428	\$42,600	\$496		
District	cure	Total Ind Personal	5.6500	\$5,388,300	\$30,444		
		TOTAL COMBINED	5.0500 -	\$32,711,904	,,,,,,,,,,,,,,,,,,,,,,,,,,,,,,,,,,,,,,		
		Total Non-PRE	21.8000	\$293,633	\$6,401		\$25,125
		Total PRE	3.8000	\$3,131,283	\$11,899		723,123
School	Reese	Total Com Personal	9.8000	\$3,131,285	\$11,899 \$0		
District	neese	Total Ind Personal					
			3.8000	\$1,796,100	\$6,825		
		TOTAL COMBINED	20.0212	\$5,221,016	6427 276		¢244.200
		Total Non-PRE	20.8312	\$6,109,862	\$127,276		\$344,389
School	Maaaaa	Total PRE	3.0000	\$47,102,619	\$141,308		
District	Vassar	Total Com Personal	8.8312	\$84,200	\$744		
		Total Ind Personal	3.0000	\$25,020,700	\$75,062		
		TOTAL COMBINED		\$78,317,381	440 700		4004.400
Interm. School	Tuscola ISD	Operating	0.1411	\$90,662,132	\$12,792	4.2409	\$384,489
		Extra Voted	4.0998	450 000	\$371,697		4000 000
State Education	Michigan	State Education Tax	6.0000	\$56,644,932			\$339,870
Library	Bullard Sanford	Operating & Ex Voted	1.2500	\$63,381,128			\$79,226
Library	Caro District	Operating & Ex Voted	1.4882	\$27,281,004			\$40,600
Totals for Taxable	Status by School D	istrict	Summer	Winter		Total	
	chool District [Non-		9.9141	34.9708		44.8849	
•	chool District [PRE]	-	9.9141	16.9708		26.8849	
÷	chool District [Com		9.9141	22.9708		32.8849	

Akron-Fairgrove School District [Com. Personal]	9.9141	22.9708	32.8849
Akron-Fairgrove School District [Ind. Personal]	3.9141	16.9708	20.8849
Caro School District [Non-PRE]	9.9141	38.2018	48.1159
Caro School District [PRE]	9.9141	20.2090	30.1231
Caro School District [Com. Personal]	9.9141	26.2018	36.1159
Caro School District [Ind. Personal]	3.9141	20.2090	24.1231
Reese School District [Non-PRE]	9.9141	36.1208	46.0349
Reese School District [PRE]	9.9141	18.1208	28.0349
Reese School District [Com. Personal]	9.9141	24.1208	34.0349
Reese School District [Ind. Personal]	3.9141	18.1208	22.0349

Juniata Township (014)			2022 Ad Valorem Taxes
Vassar School District [Non-PRE]	9.9141	35.1520	45.0661
Vassar School District [PRE]	9.9141	17.3208	27.2349
Vassar School District [Com. Personal]	9.9141	23.1520	33.0661
Vassar School District [Ind. Personal]	3.9141	17.3208	21.2349

Kingston Township (015)

			Amount of	2022 Taxable	Estimate of	Total Tax	Total Est.
Taxing Entity	Name	Purpose of Tax	Tax Mills	Valuation	Tax Dollars	Mills	Tax Dollars
		Operating	3.9141	\$43,707,559	\$171,076	8.3121	\$363,302
		Bridge/Streets	0.4807		\$21,010		
		Senior Citizens	0.3200		\$13,986		
		Medical Care	0.2500		\$10,927		
		Road Patrol	1.3300		\$58,131		
County	Tuscola	Roads/Streets	0.9657		\$42,208		
		Mosquito	0.6316		\$27,606		
		Recycling	0.1500		\$6,556		
		Veterans	0.1700		\$7,430		
		MSU Extension	0.1000		\$4,371		
		Operating	1.3370	\$43,707,559	\$58,437	3.2867	\$143,654
Township	Kingston	Roads	1.9497		\$85,217		
Township Special	Kingston	Fire	1.0000	\$38,541,390	\$38,541	1.0000	\$38,541
Assessments	Kingston						
		Operating	10.6544	\$5,166,169	\$55 <i>,</i> 042	12.3584	\$63,846
Village	Kingston	Water Impr.	1.7040		\$8,803		
village	Kingston						
Villago Cassial		Public Safety	4.0000	\$4,586,991	\$18,348	4.0000	\$18,348
Village Special	Kingston	Public Safety	4.0000	\$4,580,991	\$18,348	4.0000	\$18,348
Assessments		Total Non-PRE	19.4000	\$31,262	\$606		\$1,343
					\$000 \$737		Ş 1,545
School		Total PRE	1.4000	\$526,197			
District	Marlette	Total Com Personal	7.4000	\$0	\$0		
		Total Ind Personal	1.4000	\$0	\$0		
		TOTAL COMBINED		\$557,459			-
		Total Non-PRE	20.8813	\$1,886,666	\$39,396		\$61,568
School		Total PRE	3.0000	\$7,390,538	\$22,172		
District	Cass City	Total Com Personal	8.8813	\$0	\$0		
DISTRICT		Total Ind Personal	3.0000	\$0	\$0		
		TOTAL COMBINED		\$9,277,204			
		Total Non-PRE	23.0000	\$8,591,032	\$197,594		\$326,809
.		Total PRE	5.0000	\$25,281,864	\$126,409		
School	Kingston	Total Com Personal	11.0000	\$255,050	\$2,806		
District	0	Total Ind Personal	5.0000	\$0	\$0		
		TOTAL COMBINED	5.0000	\$34,127,946	φo		
		Operating	0.1411	\$43,150,100	\$6,088	4.2409	\$182,995
Interm. School	Tuscola ISD	Extra Voted	4.0998	<i>9+3</i> ,1 <i>30</i> ,100	\$176,907	4.2405	<i>ŢIUZ,555</i>
		Operating	0.2026	\$557,459	\$176,907 \$113	2.5551	\$1,424
Interm. School	Sanilac ISD	Extra Voted	2.3525	\$557,459	\$1,311 \$1,311	2.5551	Ş1,424
State Education	Michigan	State Education Tax	6.0000	\$43,707,559	Ş1,511		\$262,245
				+			<i>+,</i>
Totals for Taxable S	tatus by School D	District	Summer	Winter		Total	
Marlette School Dis	• •		9.9141	29.6398		39.5539	
Marlette School Dis	trict [PRE]		9.9141	11.6398		21.5539	
Marlette School Dis	trict [Com. Perso	nal]	9.9141	17.6398		27.5539	
Marlette School Dis	trict [Ind. Person	al]	3.9141	11.6398		15.5539	
Case City School Di-	triat [Non DDC]		0.01/1	22.8000		42 7210	
Cass City School Dis Cass City School Dis			9.9141 9.9141	32.8069 14.9256		42.7210 24.8397	
•		nol]					
Cass City School Dis			9.9141	20.8069		30.7210	
Cass City School Dis	trict lind. Person	al]	3.9141	14.9256		18.8397	
-			9.9141	32.8069		42.7210	
Kingston School Dis	trict [Non-PRF]						
Kingston School Dis	trict [PRE]	nall	9.9141	14.9256		24.8397	
Kingston School Dis Kingston School Dis Kingston School Dis Kingston School Dis	trict [PRE] trict [Com. Perso	-					

Kingston Township (015)			2022 Ad Valorem Taxes
Kingst	on Village Properties Only		
Kingston School District [Non-PRE]	22.2725	34.9256	57.1981
Kingston School District [PRE]	22.2725	16.9256	39.1981
Kingston School District [Com. Personal]	22.2725	22.9256	45.1981
Kingston School District [Ind. Personal]	16.2725	16.9256	33.1981

Koylton Township (016)

Taxing Entity	Name	Purpose of Tax	Amount of Tax Mills	2022 Taxable Valuation	Estimate of Tax Dollars	Total Tax Mills	Total Est Tax Dollar
	Name	Operating	3.9141	\$53,110,250	\$207,879	8.3121	\$441,45
		Bridge/Streets	0.4807	\$35,110,230	\$207,879	0.5121	3441,43
		Senior Citizens	0.3200		\$16,995		
		Medical Care	0.2500		\$13,278		
		Road Patrol	1.3300		\$70,637		
County	Tuscola	Roads/Streets	0.9657		\$70,037 \$51,289		
county	Tuscola	Mosquito	0.6316		\$33,544		
		Recycling	0.1500		\$33,344 \$7,967		
		Veterans	0.1300		\$7,907 \$9,029		
		MSU Extension	0.1000		\$5,311		
		Operating	1.1576	\$53,110,250	\$61,480	4.9786	\$264,41
Township	Koylton	Roads	1.9105	<i>\$55,110,250</i>	\$101,467	1.5700	VL0 1)11
Township	Roynon	Roads	1.9105		\$101,467 \$101,467		
Township Special		Roads	1.5105		9101, 4 07	0.0000	Ś
Assessments	Koylton					010000	Ŧ
		Operating	10.6544	\$1,393,327	\$14,845	12.3584	\$17,21
Villago	Kingston	Water Impr.	1.7040		\$2,374		
Village	Kingston						
		Public Safety	4.0000	\$1,151,127	\$4,605	4.0000	\$4,60
Village Special	Kingston	Tublic Surcey	4.0000	<i>J</i> 1 <i>,</i> 1 <i>J</i> 1 <i>,</i> 1 <i>Z7</i>	Ŷ ,005	4.0000	4 ,00
		Total Non-PRE	19.4000	\$3,068,033	\$59,520		\$85,51
School		Total PRE	1.4000	\$17,054,912	\$23,877		
	Marlette	Total Com Personal	7.4000	\$285,700	\$2,114		
District		Total Ind Personal	1.4000	\$0	\$0		
		TOTAL COMBINED		\$20,408,645			
		Total Non-PRE	23.0000	\$10,397,486	\$239,142		\$353,09
		Total PRE	5.0000	\$22,589,819	\$112,949		
School	Kingston	Total Com Personal	11.0000	\$91,500	\$1,007		
District		Total Ind Personal	5.0000	\$0	\$0		
		TOTAL COMBINED		\$33,078,805	φ¢		
		Operating	0.1411	\$32,987,305	\$4,655	4.2409	\$139,89
Interm. School	Tuscola ISD	Extra Voted	4.0998	<i>402,007,000</i>	\$135,241		+-00,00
		Operating	0.2026	\$20,122,945	\$4,077	2.5551	\$51,41
Interm. School	Sanilac ISD	Extra Voted	2.3525	<i>\$20,122,5</i> 15	\$47,339	2.5551	<i>401)</i> 11
State Education	Michigan	State Education Tax	6.0000	\$53,110,250	, ,		\$318,66
Totals for Taxable S		District	Summer	Winter		Total	
Marlette School Dis			9.9141	31.3317		41.2458	
Marlette School Dis			9.9141	13.3317		23.2458	
Marlette School Dis			9.9141	19.3317		29.2458	
Marlette School Dis	trict [Ind. Persor	alj	3.9141	13.3317		17.2458	
Kingston School Dis	trict [Non-PRE]		9.9141	36.6175		46.5316	
Kingston School Dis	trict [PRE]		9.9141	18.6175		28.5316	
Kingston School Dis	trict [Com. Perso	onal]	9.9141	24.6175		34.5316	
Kingston School Dis			3.9141	18.6175		22.5316	
-	=						

Kingst	on Village Properties Only		
Kingston School District [Non-PRE]	22.2725	36.6175	58.8900
Kingston School District [PRE]	22.2725	18.6175	40.8900
Kingston School District [Com. Personal]	22.2725	24.6175	46.8900
Kingston School District [Ind. Personal]	16.2725	18.6175	34.8900

Millington Township (017)

			Amount of	2022 Taxable	Estimate of	Total Tax	Total Est.
Taxing Entity	Name	Purpose of Tax	Tax Mills	Valuation	Tax Dollars	Mills	Tax Dollars
		Operating	3.9141	\$126,742,565	\$496,083	8.3121	\$1,053,497
		Bridge/Streets	0.4807		\$60,925		
		Senior Citizens	0.3200		\$40,558		
		Medical Care	0.2500		\$31,686		
		Road Patrol	1.3300		\$168,568		
County	Tuscola	Roads/Streets	0.9657		\$122,395		
		Mosquito	0.6316		\$80,051		
		Recycling	0.1500		\$19,011		
		Veterans	0.1700		\$21,546		
		MSU Extension	0.1000		\$12,674	0.4400	
		Operating	1.3608	\$126,742,565	\$172,471	2.1133	\$267,845
Township	Millington	Fire	0.3408		\$43,194		
	U	Fire	0.4117		\$52,180		
Township Special	Millington	Police	2.3000	\$102,443,641	\$235,620	2.3000	\$235,620
Assessments	winnigton						
		Operating	11.5874	\$20,255,724	\$234,711	13.9396	\$282,357
Village	Millington	Village Utilities	2.3522		\$47,646		
		Total Non-PRE	20.9017	\$25,990,940	\$543,255		\$847,434
Cabaal		Total PRE	2.9017	\$100,751,625	\$292,351		-
School	Millington	Total Com Personal	8.9017	\$1,071,900	\$9,542		
District	Ū.	Total Ind Personal	2.9017	\$788,000	\$2,287		
		TOTAL COMBINED		\$128,602,465			
	T	Operating	0.1411	\$126,742,565	\$17,883	4.2409	\$537,503
Interm. School	Tuscola ISD	Extra Voted	4.0998		\$519,619		-
State Education	Michigan	State Education Tax	6.0000	\$125,954,565			\$755,727
Library	Millington-Arbela	Operating & Extra Voted	0.9498	\$126,742,565			\$120,380
Totals for Taxable	Status by School Di	strict	Summer	Winter		Total	
Millington School	District [Non-PRE]		9.9141	32.6037		42.5178	
Millington School			9.9141	14.6037		24.5178	
Millington School I			9.9141	20.6037		30.5178	
Millington School I	District [Ind. Persor	al]	3.9141	14.6037		18.5178	
L		Millington Villag	e Parcels Only				

Millin	Millington Village Parcels Only					
Millington School District [Non-PRE]	23.8537	32.6037	56.4574			
Millington School District [PRE]	23.8537	14.6037	38.4574			
Millington School District [Com. Personal]	23.8537	20.6037	44.4574			
Millington School District [Ind. Personal]	17.8537	14.6037	32.4574			

Novesta Township (018)

			Amount of	2022 Taxable	Estimate of	Total Tax	Total Est.
Taxing Entity	Name	Purpose of Tax	Tax Mills	Valuation	Tax Dollars	Mills	Tax Dollars
		Operating	3.9141	\$43,236,671	\$169,233	8.3121	\$359,388
		Bridge/Streets	0.4807		\$20,784		
		Senior Citizens	0.3200		\$13,836		
		Medical Care	0.2500		\$10,809		
		Road Patrol	1.3300		\$57,505		
County	Tuscola	Roads/Streets	0.9657		\$41,754		
		Mosquito	0.6316		\$27,308		
		Recycling	0.1500		\$6,486		
		Veterans	0.1700		\$7,350		
		MSU Extension	0.1000		\$4,324		
		Operating	1.3242	\$43,236,671	\$57,254	4.2648	\$184,396
T	Nerveste	Roads	1.0000		\$43,237		
Township	Novesta	Roads	1.9406		\$83,905		
Taurahin Casaial						0.0000	
Township Special	Novesta					0.0000	\$0
Assessments							
		Total Non-PRE	20.8813	\$7,726,726	\$161,344		\$269,208
School		Total PRE	3.0000	\$35,509,945	\$106,530		
District	Cass City	Total Com Personal	8.8813	\$150,200	\$1,334		
District		Total Ind Personal	3.0000	\$0	\$0		
		TOTAL COMBINED		\$43,386,871			
Interm. School	Tuscola ISD	Operating	0.1411	\$43,236,671	\$6,101	4.2409	\$183,362
interm. School	i uscola ISD	Extra Voted	4.0998		\$177,262		
State Education	Michigan	State Education Tax	6.0000	\$43,236,671			\$259,420
Library	Rawson	Operating & Special Voted	1.0936	\$43,236,671			\$47,284
Totals for Taxable S	tatus by School [District	Summer	Winter		Total	
Cass City School Dis			9.9141	34.8786		44.7927	

Totals for Taxable Status by School District	Summer	Winter	Total
Cass City School District [Non-PRE]	9.9141	34.8786	44.7927
Cass City School District [PRE]	9.9141	16.9973	26.9114
Cass City School District [Com. Personal]	9.9141	22.8786	32.7927
Cass City School District [Ind. Personal]	3.9141	16.9973	20.9114

Tuscola Township (019)

			Amount of	2022 Taxable	Estimate of	Total Tax	Total Est.
Taxing Entity	Name	Purpose of Tax	Tax Mills	Valuation	Tax Dollars	Mills	Tax Dollars
		Operating	3.9141	\$91,052,901	\$356,390	8.3121	\$756,841
		Bridge/Streets	0.4807		\$43,769		
		Senior Citizens	0.3200		\$29,137		
		Medical Care	0.2500		\$22,763		
		Road Patrol	1.3300		\$121,100		
County	Tuscola	Roads/Streets	0.9657		\$87,930		
		Mosquito	0.6316		\$57,509		
		Recycling	0.1500		\$13 <i>,</i> 658		
		Veterans	0.1700		\$15,479		
		MSU Extension	0.1000		\$9,105		
		Operating	1.5265	\$91,052,901	\$138,992	1.5265	\$138,992
Township	Tuscola						
Township Special		Fire	0.7500	\$75,723,801	\$56,793	0.7500	\$56,793
Assessments	Tuscola		01/000	<i>\(\)</i>	<i>400,700</i>	011000	<i>+•••</i> , <i>•••</i>
		Total Non-PRE	22.0764	\$12,754,643	\$281,577		\$352,236
School		Total PRE	4.0764	\$17,333,672	\$70 <i>,</i> 659		
	Frankenmuth	Total Com Personal	10.0764	\$0	\$0		
District		Total Ind Personal	4.0764	\$0	\$0		
		TOTAL COMBINED		\$30,088,315			
		Total Non-PRE	20.9017	\$26 <i>,</i> 850	\$561		\$2,503
School		Total PRE	2.9017	\$669,309	\$1,942		
	Millington	Total Com Personal	8.9017	\$0	\$0		
District		Total Ind Personal	2.9017	\$0	\$0		
		TOTAL COMBINED		\$696,159			
		Total Non-PRE	20.8312	\$10,085,222	\$210,087		\$369,362
C ala a l		Total PRE	3.0000	\$50,183,205	\$150,550		
School	Vassar	Total Com Personal	8.8312	\$808,400	\$7,139		
District		Total Ind Personal	3.0000	\$528,500	\$1,586		
		TOTAL COMBINED		\$61,605,327	. ,		
Interm School	Saginaw ISD	Operating	0.1452	\$30,088,315	\$4,369	4.6438	\$139,724
Interm. School	Saginaw ISD	Extra Voted	4.4986		\$135,355		
Interm. School	Tuscola ISD	Operating	0.1411	\$60,964,586	\$8,602	4.2409	\$258,545
interni. School		Extra Voted	4.0998		\$249,943		
State Education	Michigan	State Education Tax	6.0000	\$90,524,401			\$543,146
Library	Bullard Sanford	Operating & Ex Voted	1.2500	\$91,052,901			\$113,816

Winter	Total
33.8947	43.8088
15.8947	25.8088
21.8947	31.8088
15.8947	19.8088
32.3171	42.2312
14.3171	24.2312
20.3171	30.2312
14.3171	18.2312
32.2466	42.1607
14.4154	24.3295
20.2466	30.1607
14.4154	18.3295

Tuscola Township (019)

			Amount of	2022 Taxable	Estimate of	Total Tax	Total Est.
Taxing Entity	Name	Purpose of Tax	Tax Mills	Valuation	Tax Dollars	Mills	Tax Dollars
		Operating	3.9141	\$91,052,901	\$356,390	8.3121	\$756,841
		Bridge/Streets	0.4807		\$43 <i>,</i> 769		
		Senior Citizens	0.3200		\$29 <i>,</i> 137		
		Medical Care	0.2500		\$22 <i>,</i> 763		
		Road Patrol	1.3300		\$121,100		
County	Tuscola	Roads/Streets	0.9657		\$87,930		
		Mosquito	0.6316		\$57,509		
		Recycling	0.1500		\$13,658		
		Veterans	0.1700		\$15,479		
		MSU Extension	0.1000		\$9,105		
		Operating	1.5265	\$91,052,901	\$138,992	1.5265	\$138,992
Township	Tuscola						
Taumahin Cuasial		F '	0.7500	675 722 004	656 702	0.7500	656 707
Township Special	Tuscola	Fire	0.7500	\$75,723,801	\$56,793	0.7500	\$56,793
Assessments					****		10-00-000
		Total Non-PRE	22.0764	\$12,754,643	\$281,577		\$352,236
School		Total PRE	4.0764	\$17,333,672	\$70,659		
District	Frankenmuth	Total Com Personal	10.0764	\$0	\$0		
		Total Ind Personal	4.0764	\$0	\$0		
		TOTAL COMBINED		\$30,088,315			
		Total Non-PRE	20.9017	\$26,850	\$561		\$2,503
School		Total PRE	2.9017	\$669,309	\$1,942		
District	Millington	Total Com Personal	8.9017	\$0	\$0		
District		Total Ind Personal	2.9017	\$0	\$0		
		TOTAL COMBINED		\$696,159			
		Total Non-PRE	20.8312	\$10,085,222	\$210,087		\$369,362
School		Total PRE	3.0000	\$50,183,205	\$150,550		
District	Vassar	Total Com Personal	8.8312	\$808,400	\$7,139		
DISTINCT		Total Ind Personal	3.0000	\$528,500	\$1,586		
		TOTAL COMBINED		\$61,605,327			
Interm. School	Saginaw ISD	Operating	0.1452	\$30,088,315	\$4,369	3.0827	\$92,753
	505maw 15D	Extra Voted	2.9375		\$88,384		
Interm. School	Tuscola ISD	Operating	0.1411	\$60,964,586	\$8,602	4.2409	\$258,545
		Extra Voted	4.0998		\$249,943		
State Education	Michigan	State Education Tax	6.0000	\$90,524,401			\$543,146
Library	Bullard Sanford	Operating & Ex Voted	1.2500	\$91,052,901			\$113,816

Totals for Taxable Status by School District	Summer	Winter	Total
Frankenmuth School District [Non-PRE]	9.9141	32.3336	42.2477
Frankenmuth School District [PRE]	9.9141	14.3336	24.2477
Frankenmuth School District [Com. Personal]	9.9141	20.3336	30.2477
Frankenmuth School District [Ind. Personal]	3.9141	14.3336	18.2477
Millington School District [Non-PRE]	9.9141	32.3171	42.2312
Millington School District [PRE]	9.9141	14.3171	24.2312
Millington School District [Com. Personal]	9.9141	20.3171	30.2312
Millington School District [Ind. Personal]	9.9141	14.3171	18.2312
Vassar School District [Non-PRE]	9.9141	32.2466	42.1607
Vassar School District [PRE]	9.9141	14.4154	24.3295
Vassar School District [Com. Personal]	9.9141	20.2466	30.1607
Vassar School District [Ind. Personal]	3.9141	14.4154	18.3295

Vassar Township (020)

			Amount of	2022 Taxable	Estimate of	Total Tax	Total Est.
Taxing Entity	Name	Purpose of Tax	Tax Mills	Valuation	Tax Dollars	Mills	Tax Dollars
		Operating	3.9141	\$101,170,564	\$395,992	8.3121	\$840,940
		Bridge/Streets	0.4807		\$48,633		
		Senior Citizens	0.3200		\$32,375		
		Medical Care	0.2500		\$25,293		
a .		Road Patrol	1.3300		\$134,557		
County	Tuscola	Roads/Streets	0.9657		\$97,700		
		Mosquito	0.6316		\$63,899		
		Recycling Veterans	0.1500 0.1700		\$15,176		
		MSU Extension	0.1700		\$17,199 \$10,117		
		Operating	1.0000	\$101,170,564	\$101,171	1.0000	\$101,171
		operating	1.0000	Ş101,170,30 4	<i>J</i> 101,171	1.0000	<i></i> ,171
Township	Vassar						
Township Special	Turnela					0.0000	\$0
Assessments	Tuscola						
		Total Non-PRE	20.6888	\$228,629	\$4,730		\$4,971
School		Total PRE	4.0000	\$60,147	\$241		
	Mayville	Total Com Personal	8.6888	\$0	\$0		
District		Total Ind Personal	4.0000	\$0	\$0		
		TOTAL COMBINED		\$288,776			
		Total Non-PRE	20.9017	\$4,158,572	\$86,921		\$110,703
School		Total PRE	2.9017	\$8,195,792	\$23,782		
	Millington	Total Com Personal	8.9017	\$0	\$0		
District		Total Ind Personal	2.9017	\$0	\$0		
		TOTAL COMBINED		\$12,354,364			
		Total Non-PRE	20.8312	\$23,297,493	\$485,315		\$686,134
School		Total PRE	3.0000	\$65,229,931	\$195,690		
	Vassar	Total Com Personal	8.8312	\$564,350	\$4,984		
District		Total Ind Personal	3.0000	\$48,400	\$145		
		TOTAL COMBINED		\$89,140,174			
Interm. School	Tuscola ISD	Operating	0.1411	\$101,170,564	\$14,275	4.2409	\$429,054
interm. School		Extra Voted	4.0998		\$414,779		
State Education	Michigan	State Education Tax	6.0000	\$101,122,164			\$606,733
Library	Bullard Sanford	Operating & Ex Voted	1.2500	\$101,170,564			\$126,463

Totals for Taxable Status by School District	Summer	Winter	Total
Mayville School District [Non-PRE]	9.9141	31.5777	41.4918
Mayville School District [PRE]	9.9141	14.8889	24.8030
Mayville School District [Com. Personal]	9.9141	19.5777	29.4918
Mayville School District [Ind. Personal]	3.9141	14.8889	18.8030
Millington School District [Non-PRE]	9.9141	31.7906	41.7047
Millington School District [PRE]	9.9141	13.7906	23.7047
Millington School District [Com. Personal]	9.9141	19.7906	29.7047
Millington School District [Ind. Personal]	3.9141	13.7906	17.7047
Vassar School District [Non-PRE]	9.9141	31.7201	41.6342
Vassar School District [PRE]	9.9141	13.8889	23.8030
Vassar School District [Com. Personal]	9.9141	19.7201	29.6342
Vassar School District [Ind. Personal]	3.9141	13.8889	17.8030

Watertown Township (021)

			Amount of	2022 Taxable	Estimate of	Total Tax	Total Est.
Taxing Entity	Name	Purpose of Tax	Tax Mills	Valuation	Tax Dollars	Mills	Tax Dollars
		Operating	3.9141	\$62,132,587	\$243 <i>,</i> 193	8.3121	\$516,452
		Bridge/Streets	0.4807		\$29 <i>,</i> 867		
		Senior Citizens	0.3200		\$19 <i>,</i> 882		
		Medical Care	0.2500		\$15 <i>,</i> 533		
		Road Patrol	1.3300		\$82,636		
County	Tuscola	Roads/Streets	0.9657		\$60,001		
		Mosquito	0.6316		\$39,243		
		Recycling	0.1500		\$9,320		
		Veterans	0.1700		\$10,563		
		MSU Extension	0.1000		\$6,213		
		Operating	1.0660	\$62,132,587	\$66,233	1.0660	\$66,233
Township	Watertown						
Township Special						0.0000	\$0
Assessments	Watertown						·
		Total Non-PRE	20.6888	\$8,001,796	\$165,548		\$288,300
C d d d		Total PRE	4.0000	\$30,522,625	\$122,091		
School	Mayville	Total Com Personal	8.6888	\$46,200	\$401		
District		Total Ind Personal	4.0000	\$65,120	\$260		
		TOTAL COMBINED		\$38,635,741			
		Total Non-PRE	20.9017	\$5,281,090	\$110,384		\$164,321
C d d d		Total PRE	2.9017	\$18,327,076	\$53,180		
School	Millington	Total Com Personal	8.9017	\$0	\$0		
District	Ū	Total Ind Personal	2.9017	\$261,050	\$757		
		TOTAL COMBINED		\$23,869,216	, -		
		Operating	0.1411	\$62,132,587	\$8,767	4.2409	\$263,498
Interm. School	Tuscola ISD	Extra Voted	4.0998	. , ,	\$254,731		. ,
State Education	Michigan	State Education Tax	6.0000	\$61,806,417			\$370,839
Totals for Taxable S	Status by School I	District	Summer	Winter		Total	
Mayville School Dis			9.9141	30.3937		40.3078	
Mayville School Dis	• •		9.9141	13.7049		23.6190	
Mayville School Dis		nall	9.9141	18.3937		28.3078	
Mayville School Dis			3.9141	13.7049		17.6190	
Millington School D	District [Non-PRE]		9.9141	30.6066		40.5207	
Millington School D			9.9141	12.6066		22.5207	
Millington School D	District [Com. Pers	sonal]	9.9141	18.6066		28.5207	
Millington School D			3.9141	12.6066		16.5207	

Wells Township (022)

			Amount of	2022 Taxable	Estimate of	Total Tax	Total Est.
Taxing Entity	Name	Purpose of Tax	Tax Mills	Valuation	Tax Dollars	Mills	Tax Dollars
		Operating	3.9141	\$50,535,925	\$197 <i>,</i> 803	8.3121	\$420,060
		Bridge/Streets	0.4807		\$24,293		
		Senior Citizens	0.3200		\$16,171		
		Medical Care	0.2500		\$12,634		
		Road Patrol	1.3300		\$67,213		
County	Tuscola	Roads/Streets	0.9657		\$48,803		
		Mosquito	0.6316		\$31,918		
		Recycling	0.1500		\$7,580		
		Veterans	0.1700		\$8,591		
		MSU Extension	0.1000		\$5 <i>,</i> 054		
		Operating	1.1808	\$50,535,925	\$59 <i>,</i> 673	3.1560	\$159,491
Township	Wells	Roads	1.9752		\$99,819		
Township Special Assessments	Wells					0.0000	\$0
		Total Non-PRE	23.6428	\$5,192,108	\$122,756		\$237,557
School		Total PRE	5.6500	\$19,155,890	\$108,231		
District	Caro	Total Com Personal	11.6428	\$0	\$0		
DISTLICT		Total Ind Personal	5.6500	\$1,162,800	\$6,570		
		TOTAL COMBINED		\$25,510,798			
		Total Non-PRE	20.8813	\$968,301	\$20,219		\$26,885
School		Total PRE	3.0000	\$2,221,946	\$6,666		
	Cass City	Total Com Personal	8.8813	\$0	\$0		
District		Total Ind Personal	3.0000	\$0	\$0		
		TOTAL COMBINED	_	\$3,190,247			
		Total Non-PRE	23.0000	\$5,799,746	\$133,394		\$220,978
School		Total PRE	5.0000	\$17,197,934	\$85 <i>,</i> 990		
	Kingston	Total Com Personal	11.0000	\$143,200	\$1,575		
District		Total Ind Personal	5.0000	\$3,700	\$19		
		TOTAL COMBINED	_	\$23,144,580			
Interm. School	Tuscola ISD	Operating	0.1411	\$50,535,925	\$7,131	4.2409	\$214,318
		Extra Voted	4.0998		\$207,187		
State Education	Michigan	State Education Tax	6.0000	\$49,369,425			\$296,217
Library	Caro District	Operating & Ex Voted	1.4882	\$24,347,998			\$36,235

Totals for Taxable Status by School District	Summer	Winter	Total
Caro School District [Non-PRE]	9.9141	36.9259	46.8400
Caro School District [PRE]	9.9141	18.9331	28.8472
Caro School District [Com. Personal]	9.9141	24.9259	34.8400
Caro School District [Ind. Personal]	3.9141	18.9331	22.8472
Cass City School District [Non-PRE]	9.9141	32.6762	42.5903
Cass City School District [PRE]	9.9141	14.7949	24.7090
Cass City School District [Com. Personal]	9.9141	20.6762	30.5903
Cass City School District [Ind. Personal]	3.9141	14.7949	18.7090
Kingston School District [Non-PRE]	9.9141	34.7949	44.7090
Kingston School District [PRE]	9.9141	16.7949	26.7090
Kingston School District [Com. Personal]	9.9141	22.7949	32.7090
Kingston School District [Ind. Personal]	3.9141	16.7949	20.7090

Wisner Township (023)

			Amount of	2022 Taxable	Estimate of	Total Tax	Total Est.
Taxing Entity	Name	Purpose of Tax	Tax Mills	Valuation	Tax Dollars	Mills	Tax Dollars
		Operating	3.9141	\$29,529,162	\$115,580	8.3121	\$245,449
		Bridge/Streets	0.4807		\$14,195		
		Senior Citizens	0.3200		\$9,449		
		Medical Care	0.2500		\$7,382		
		Road Patrol	1.3300		\$39,274		
County	Tuscola	Roads/Streets	0.9657		\$28,516		
		Mosquito	0.6316		\$18,651		
		Recycling	0.1500		\$4,429		
		Veterans	0.1700		\$5,020		
		MSU Extension	0.1000		\$2,953		
		Operating	1.3579	\$29,529,162	\$40,098	5.0197	\$148,228
Township	Wisner	Fire/Ambulance	1.7097		\$50,486		
	VVISITET	Roads	1.9521		\$57,644		
Township Special						0.0000	\$0
Assessments	Wisner						
		Total Non-PRE	20.6500	\$2,981,264	\$61,563		\$97,620
School		Total PRE	2.6500	\$12,667,827	\$33,570		
	Akron-Fairgrove	Total Com Personal	8.6500	\$63,300	\$548		
District	-	Total Ind Personal	2.6500	\$731,800	\$1,939		
		TOTAL COMBINED	—	\$16,444,191	. ,		
		Total Non-PRE	23.7200	\$1,909,279	\$45,288		\$113,881
		Total PRE	5.7200	\$11,970,792	\$68,473		-
School	Unionville-	Total Com Personal	11.7200	\$10,200	\$120		
District	Sebewaing	Total Ind Personal	5.7200	\$0	\$0		
		TOTAL COMBINED	_	\$13,890,271			
		Operating	0.1411	\$29,529,162	\$4,167	4.2409	\$125,230
Interm. School	Tuscola ISD	Extra Voted	4.0998	. , , -	\$121,064		
State Education	Michigan	State Education Tax	6.0000	\$28,797,362	•		\$172,784
Library	Fairgrove	Operating & Ex Voted	0.7916	\$15,649,091			\$12,388

Totals for Taxable Status by School District	Summer	Winter	Total
Akron-Fairgrove School District [Non-PRE]	9.9141	35.1002	45.0143
Akron-Fairgrove School District [PRE]	9.9141	17.1002	27.0143
Akron-Fairgrove School District [Com. Personal]	9.9141	23.1002	33.0143
Akron-Fairgrove School District [Ind. Personal]	3.9141	17.1002	21.0143
Unionville-Sebewaing School District [Non-PRE]	9.9141	37.3786	47.2927
Unionville-Sebewaing School District [PRE]	9.9141	19.3786	29.2927
Unionville-Sebewaing School District [Com. Personal]	9.9141	25.3786	35.2927
Unionville-Sebewaing School District [Ind. Personal]	3.9141	19.3786	23.2927

Caro City (050)

			Amount of	2022 Taxable	Estimate of	Total Tax	Total Est
Taxing Entity	Name	Purpose of Tax	Tax Mills	Valuation	Tax Dollars	Mills	Tax Dollars
		Operating	3.9141	\$93,723,075	\$366,841	8.3121	\$779,036
		Bridge/Streets	0.4807		\$45,053		
		Senior Citizens	0.3200		\$29,991		
		Medical Care	0.2500		\$23,431		
		Road Patrol	1.3300		\$124,652		
County	Tuscola	Roads/Streets	0.9657		\$90,508		
		Mosquito	0.6316		\$59 <i>,</i> 195		
		Recycling	0.1500		\$14,058		
		Veterans	0.1700		\$15,933		
		MSU Extension	0.1000		\$9,372		
		Operating	16.1643	\$93,723,075	\$1,514,968	16.1643	\$1,514,968
City	Caro						
		Total Non-PRE	23.6428	¢51 226 704	61 211 142		¢1 400 91
				\$51,226,704	\$1,211,143		\$1,490,814
School	C	Total PRE	5.6500	\$42,496,371	\$240,104		
District	Caro	Total Com Personal	11.6428	\$2,953,902	\$34,392		
		Total Ind Personal	5.6500	\$915,859	\$5 <i>,</i> 175		
		TOTAL COMBINED		\$97,592,836			4
Interm. School	Tuscola ISD	Operating	0.1411	\$93,723,075	\$13,224	4.2409	\$397,470
		Extra Voted	4.0998		\$384,246		-
State Education	Michigan	State Education Tax	6.0000	\$92,807,216			\$556,843
Library	Caro District	Operating & Ex Voted	1.4882	\$93,723,075			\$139,479
Authority	Caro Transit	Operating & Ex Voted	1.9904	\$93,723,075			\$186,546
Fotals for Taxable	Status by Schoo	District	Summer	Winter		Total	

Totals for Taxable Status by School District	Summer	Winter	Total
Caro School District [Non-PRE]	26.0784	35.7603	61.8387
Caro School District [PRE]	26.0784	17.7675	43.8459
Caro School District [Com. Personal]	26.0784	23.7603	49.8387
Caro School District [Ind. Personal]	20.0784	17.7675	37.8459

Vassar City (051)

Vassar School District [Ind. Personal]

2022 Ad Valorem Taxes

33.8030

			Amount of	2022 Taxable	Estimate of	Total Tax	Total Est
Taxing Entity	Name	Purpose of Tax	Tax Mills	Valuation	Tax Dollars	Mills	Tax Dollar
		Operating	3.9141	\$47 <i>,</i> 839,942	\$187,250	8.3121	\$397,65
		Bridge/Streets	0.4807		\$22,997		
		Senior Citizens	0.3200		\$15,309		
		Medical Care	0.2500		\$11,960		
		Road Patrol	1.3300		\$63,627		
County	Tuscola	Roads/Streets	0.9657		\$46,199		
		Mosquito	0.6316		\$30,216		
		Recycling	0.1500		\$7,176		
		Veterans	0.1700		\$8,133		
		MSU Extension	0.1000		\$4,784		
		Operating	17.0000	\$47,839,942	\$813,279	17.0000	\$813,27
City	Vassar						
		Total Non-PRE	20.8312	\$17,377,460	\$361,993		\$469,740
School		Total PRE	3.0000	\$30,217,743	\$90,653		
District	Vassar	Total Com Personal	8.8312	\$1,929,800	\$17,042		
DISTRICT		Total Ind Personal	3.0000	\$17,000	\$51		
		TOTAL COMBINED	_	\$49,542,003			
Interm. School	Tuscola ISD	Operating	0.1411	\$47,595,203	\$6,716	4.2409	\$201,84
interm. School		Extra Voted	4.0998		\$195,131		
State Education	Michigan	State Education Tax	6.0000	\$47,822,942			\$286,93
Library	Bullard Sanford	Operating & Extra Voted	1.2500	\$47,839,942			\$59,80
Totals for Taxab	le Status by Schoo	l District	Summer	Winter		Total	
	istrict [Non-PRE]		28.1641	29.4701		57.6342	
Vassar School Di			28.1641	11.6389		39.8030	
Vassar School Di	istrict [Com. Perso	nal]	28.1641	17.4701		45.6342	
			22 4 6 44	44 6200		22.0020	

22.1641

11.6389

Compilation of Overall Estimated Tax Revenue

	Overall	Taxable	Estimated
Local Governmental Units	Millage Rate	Millage Rate Value Tax I	
Akron Township	5.2224	\$143,411,598	\$748,953
Almer Township	3.4364	\$68,414,462	\$235,099
Arbela Township	3.7652	\$78,940,874	\$446,525
Columbia Township	6.3912	\$168,957,879	\$1,079,844
Dayton Township	3.1431	\$60,983,662	\$191,678
Denmark Township	3.4518	\$114,762,524	\$573,169
Elkland Township	3.6374	\$96,039,371	\$349,334
Ellington Township	4.7563	\$44,697,947	\$212,597
Elmwood Township	7.0705	\$44,875,125	\$317,290
Fairgrove Township	5.1263	\$152,029,448	\$779 <i>,</i> 349
Fremont Township	1.3135	\$85,963,939	\$112,914
Gilford Township	4.3553	\$131,814,668	\$574,092
Indianfields Township	4.3062	\$67,796,578	\$291,946
Juniata Township	4.4319	\$90,662,132	\$401,806
Kingston Township	3.2867	\$43,707,559	\$182,195
Koylton Township	4.9786	\$53,110,250	\$264,415
Millington Township	2.1133		
Novesta Township	4.2648	\$43,236,671	\$184,396
Tuscola Township	1.5265	\$91,052,901	\$195,785
Vassar Township	1.0000	\$101,170,564	\$101,171
Watertown Township	1.0660	\$62,132,587	\$66,233
Wells Township	3.1560	\$50,535,925	\$159,491
Wisner Township	5.0197	\$29,529,162	\$148,228
City of Caro	16.1643	\$93,723,075	\$1,514,968
City of Vassar	17.0000	\$47,839,942	\$813,279
Village of Akron	13.8912	\$6,967,538	\$96,787
Village of Cass City	18.0051	\$51,515,357	\$927,539
Village of Fairgrove	14.5126	\$7,584,716	\$110,074
Village of Gagetown	21.7164 \$3,934,970		\$85,453
Village of Kingston	12.3584 \$6,559,496		\$104,017
Village of Mayville	14.1986 \$17,136,315		\$241,244
Village of Millington	13.9396	\$20,255,724 \$2	
Village of Reese	10.5000	\$32,294,133	\$401,705
Village of Unionville	12.9500	\$9,476,738	\$122,724

Compilation of Overall Estimated Tax Revenue

	Overall	Taxable	Estimated
Authorities	Millage Rate	Value	Tax Dollars
Caro Transit Authority	1.9904	\$229,934,115	\$457,661
Bullard Sanford Library	1.2500	\$303,444,535	\$379,306
Caro Area District Library	1.4882	\$308,045,805	\$458,434
Fairgrove District Library	0.7916	\$329,479,741	\$260,816
Mayville District Library	0.7500	\$146,947,601	\$110,211
Millington Arbela Library	0.9498	\$205,683,439	\$195,358
Rawson Memorial Library	1.0936	\$184,151,167	\$201,388
Reese District Library	0.9965	\$175,001,128	\$174,389

	Overall	Taxable	Estimated		
Tuscola County	Millage Rate				
, Operating	5		\$8,188,812		
Bridge/Streets	0.4807	\$2,092,131,408	\$1,005,688		
Senior Citizens	0.3200 \$2,092,131,4		\$669,482		
Medical Care	0.2500	\$2,092,131,408	\$523,033		
Road Patrol	1.3300	\$2,092,131,408	\$2,782,535		
Roads/Streets	0.9657	\$2,092,131,408	\$2,020,371		
Mosquito	0.6316	\$2,092,131,408	\$1,321,390		
Recycling	0.1500	\$2,092,131,408	\$313,820		
Veterans	0.1700	\$2,092,131,408	\$355,662		
MSU Extension	0.1000	\$2,092,131,408	\$209,213		
Total	8.3121		\$17,390,005		

Intermediate School	Overall	Taxable	Estimated
Districts	Millage Rate	Value	Tax Dollars
Huron ISD	4.8886	\$28,413,881	\$138,904
Saginaw ISD	4.6438	\$31,304,284	\$145,371
Sanilac ISD	2.5551	\$20,680,404	\$52,841
Tuscola ISD	4.2409	\$2,011,488,100	\$8,530,520

	Taxable	Operating	Operating	Extra Voted	Extra Voted	Debt	Debt	Total Est.
School District	Value	Millage	Tax Dollars	Millage	Tax Dollars	Millage	Tax Dollars	Tax Dollars
Akron Fairgrove School District [Non-PRE]	\$58,573,745	18.0000	\$1.054.327	0	\$0	2.6500	\$155,220	\$1,209,548
Akron Fairgrove School District [NRE]	\$277,649,727	0.0000	\$1,034,327 \$0	0	\$0 \$0	2.6500	\$135,220 \$735,772	\$1,209,548
Akron Fairgrove School District [Com. Personal]	\$536,300	6.0000	\$3,218	0	\$0 \$0	2.6500	\$1,421	\$4,639
Akron Fairgrove School District [Com. Personal]	\$158,174,000	0.0000	\$5,218 \$0	0	\$0 \$0	2.6500	\$419,161	\$4,639
Totals		0.0000	\$1,057,545	0	\$0 \$0	2.0300	\$1,311,574	\$2,369,120
Caro School District [Non-PRE]	\$98,983,113	17.9928	\$1,780,983	0	\$0	5.6500	\$559,255	\$2,340,238
Caro School District [PRE]	\$212,490,001	0.0000	\$0	0	\$0 \$0	5.6500	\$1,200,569	\$1,200,569
Caro School District [Com. Personal]	\$4,560,302	5.9928	\$27,329	0	\$0	5.6500	\$25,766	\$53,095
Caro School District [Ind. Personal]	\$9,936,159	0.0000	\$0	0	\$0	5.6500	\$56,139	\$56,139
Totals			\$1,808,312	-	\$0		\$1,841,728	\$3,650,040
Cass City School District [Non-PRE]*	\$43,114,534	17.8813	\$770.944	0	\$0	3.0000	\$129,344	\$900,288
Cass City School District [PRE]*	\$170,214,714	0.0000	\$0	0	\$0	3.0000	\$510,644	\$510,644
Cass City School District [Com. Personal]	\$2,158,000	5.8813	\$12,692	0	\$0	3.0000	\$6,474	\$19,166
Cass City School District [Ind. Personal]*	\$22,888,500	0.0000	\$0	0	\$0	3.0000	\$68,666	\$68,666
Totals			\$783,636		\$0		\$715,127	\$1,498,763
Frankenmuth School District [Non-PRE]	\$12,890,345	18.0000	\$232,026	0	\$0	4.0764	\$52,546	\$284,572
Frankenmuth School District [PRE]	\$18,413,939	0.0000	\$0	0	\$0	4.0764	\$75,063	\$75,063
Frankenmuth School District [Com. Personal]	\$0	6.0000	\$0	0	\$0	4.0764	\$0	\$0
Frankenmuth School District [Ind. Personal]	\$0	0.0000	\$0	0	\$0	4.0764	\$0	\$0
Totals	\$31,304,284		\$232,026		\$0		\$127,609	\$359,635
Kingston School District [Non-PRE]	\$31,782,537	18.0000	\$572,086	0	\$0	5.0000	\$158,913	\$730,998
Kingston School District [PRE]	\$78,588,535	0.0000	\$0	0	\$0	5.0000	\$392,943	\$392,943
Kingston School District [Com. Personal]	\$489,750	6.0000	\$2,939	0	\$0	5.0000	\$2,449	\$5,387
Kingston School District [Ind. Personal]	\$3,700	0.0000	\$0	0	\$0	5.0000	\$19	\$19
Totals	\$110,864,522		\$575,024		\$0		\$554,323	\$1,129,347
Marlette School District [Non-PRE]	\$3,099,295	18.0000	\$55,787	0	\$0	1.4000	\$4,339	\$60,126
Marlette School District [PRE]	\$17,581,109	0.0000	\$0	0	\$0	1.4000	\$24,614	\$24,614
Marlette School District [Com. Personal]	\$285,700	6.0000	\$1,714	0	\$0	1.4000	\$400	\$2,114
Marlette School District [Ind. Personal]	\$0	0.0000	\$0	0	\$0	1.4000	\$0	\$0
Totals	\$20,966,104		\$57,502		\$0		\$29,353	\$86,854
Mayville School District [Non-PRE]	\$41,764,056	16.6888	\$696,992	0	\$0	4.0000	\$167,056	\$864,048
Mayville School District [PRE]	\$123,360,947	0.0000	\$0	0	\$0	4.0000	\$493,444	\$493,444
Mayville School District [Com. Personal]	\$866,000	4.6888	\$4,061	0	\$0	4.0000	\$3,464	\$7,525
Mayville School District [Ind. Personal]	\$65,120	0.0000	\$0	0	\$0	4.0000	\$260	\$260
Totals	\$166,056,123		\$701,052		\$0		\$664,224	\$1,365,277
Millington School District [Non-PRE]	\$47,069,094	18.0000	\$847,244	0	\$0	2.9017	\$136,580	\$983,824
Millington School District [PRE]	\$194,641,724	0.0000	\$0	0	\$0	2.9017	\$564,792	\$564,792
Millington School District [Com. Personal]	\$1,199,400	6.0000	\$7,196	0	\$0	2.9017	\$3,480	\$10,677
Millington School District [Ind. Personal]	\$1,049,050	0.0000	\$0	0	\$0	2.9017	\$3,044	\$3,044
Totals			\$854,440		\$0		\$707,897	\$1,562,337
Owendale-Gagetown School District [Non-PRE]	\$4,437,616	18.0000	\$79,877	0	\$0	2.0500	\$9,097	\$88,974
Owendale-Gagetown School District [PRE]	\$23,976,265	0.0000	\$0	0	\$0	2.0500	\$49,151	\$49,151
Owendale-Gagetown School District [Com. Personal]	\$226,700	6.0000	\$1,360	0	\$0	2.0500	\$465	\$1,825
Owendale-Gagetown School District [Ind. Personal]	\$4,825,500	0.0000	\$0	0	\$0	2.0500	\$9,892	\$9,892
Totals			\$81,237	_	\$0		\$68,605	\$149,843
Reese School District [Non-PRE]	\$33,075,951	18.0000	\$595,367	0	\$0	3.8000	\$125,689	\$721,056
Reese School District [PRE]	\$123,729,862	0.0000	\$0	0	\$0	3.8000	\$470,173	\$470,173
Reese School District [Com. Personal]	\$521,000	6.0000	\$3,126	0	\$0	3.8000	\$1,980	\$5,106
Reese School District [Ind. Personal]	\$28,917,300	0.0000	\$0	0	\$0	3.8000	\$109,886	\$109,886
Totals			\$598,493	-	\$0		\$707,728	\$1,306,221
Unionville-Sebewaing School District [Non-PRE]	\$34,108,033	18.0000	\$613,945	0	\$0	5.7200	\$195,098	\$809,043
Unionville-Sebewaing School District [PRE]	\$171,427,654	0.0000	\$0	0	\$0	5.7200	\$980,566	\$980,566
Unionville-Sebewaing School District [Com. Personal]	\$380,600	6.0000	\$2,284	0	\$0	5.7200	\$2,177	\$4,461
Unionville-Sebewaing School District [Ind. Personal]	\$81,917,600	0.0000	\$0	0	\$0	5.7200	\$468,569	\$468,569
Totals		17 0242	\$616,228	0	\$0	2 0000	\$1,646,410	\$2,262,638
Vassar School District [Non-PRE]	\$59,512,083	17.8312	\$1,061,172	0	\$0	3.0000	\$178,536	\$1,239,708
Vassar School District [PRE] Vassar School District [Com. Personal]	\$211,401,790	0.0000	\$0 \$10 740	0	\$0 \$0	3.0000	\$634,205	\$634,205
Vassar School District [Com. Personal] Vassar School District [Ind. Personal]	\$3,386,750	5.8312	\$19,749	0	\$0 \$0	3.0000	\$10,160 \$77,026	\$29,909
VASSAL SCHOOL DISTRICT LING, PERSONALI	\$25,675,400	0.0000	\$0	0	\$0	3.0000	\$77,026	\$77,026
Totals	\$299,976,023		\$1,080,921		\$0		\$899 <i>,</i> 928	\$1,980,849

Tuscola County Equalization

125 W. Lincoln Street Suite 200 Caro, MI 48723 (989) 672-3830

To: Tuscola County Board of Commissioners From: Angie Daniels, Equalization Director Date: November 21, 2022 RE: 2022 Apportionment Report

REQUEST:

The request is for the Board to approve by resolution the Apportionment Report at the December 1, 2022 Regular Board Meeting.

BACKGROUND:

The Apportionment Report presents the millage rates and tax levies for all governmental units in Tuscola County. The aforementioned amounts are collected from July and December 2022 tax bills.

The County Equalization Department is responsible to see that millage rates are rolled back based upon the Headlee Amendment. After the office has reviewed and confirmed the millage rates, a report is assembled which tabulates the results for each taxing jurisdiction. The amounts in this report reflect collection of dollars based on the 2022 Equalization Report which was passed in April by the County Board of Commissioners. Adjustments from boards of review and various other changes are not included in this report.

The report conveys the following information:

- 1. Breakdown of the millage rates and tax levies by County, Townships, Cities, Villages, School Districts and Libraries.
- 2. It also displays the estimated amount to be collected in dollars.

This report will be placed on the Equalization Department's webpage following County Apportionment.

TUSCOLA COUNTY BOARD OF COMMISSIONERS

125 W. Lincoln Street Suite 500 Caro, MI 48723 Telephone: 989-672-3700 Fax: 989-672-4011

At a regular meeting of the Board of Commissioners for the County of Tuscola, State of Michigan, on the 1st day of December, 2022 with the meeting called to order at 8:00 a.m.

Commissioners Present:

Commissioners Absent:

The following resolution was offered by Commissioner _____,

TUSCOLA COUNTY BOARD OF COMMISSIONERS RESOLUTION 2022-17

Resolution of the Tuscola County Board of Commissioners Approving the 2022 Apportionment Report

WHEREAS, MCL 211.37 as amended, requires the County Board of Commissioners to apportion the amount of property taxes to be raised by the various jurisdictions; and

WHEREAS, the submitted Apportionment Report contains a summary of the requests for millages to be levied by the various taxing jurisdictions and the County of Tuscola; and

WHEREAS, MCL 207.12 as amended, requires the Director of the County Equalization Department to make and submit to the Department of Treasury, State Tax Commission, a detailed report of such actions by the County Board on a form prescribed by the Commission.

NOW THEREFORE BE IT HEREBY RESOLVED the Tuscola County Board of Commissioners approves the summary of millage requests by the various taxing jurisdictions and further authorizes the Tuscola County Equalization Director to certify such forms and submit them as required by law to the appropriate departments.

Ayes:

Nays:

Absent:

Resolution declared approved dated this 1st day of December, 2022.

Date

Thomas Bardwell, Chairperson Tuscola County Board of Commissioners

I, Jodi Fetting, Tuscola County Clerk, do hereby certify that the foregoing is a true and complete copy of an agreement approved by the Board of Commissioners at a regular meeting on December 1, 2022.

Date

Jodi Fetting Tuscola County Clerk